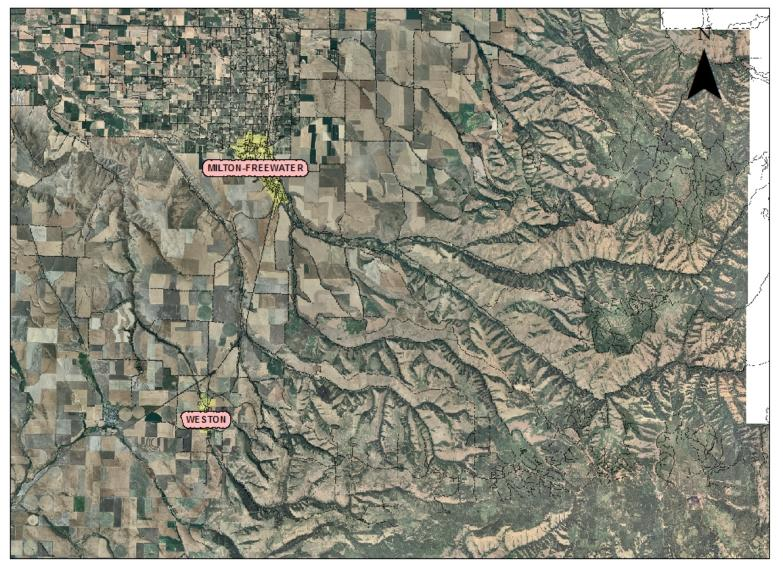
Bob Bower, Senior Hydrologist MS-Eng.

Walla Walla Basin Watershed Council

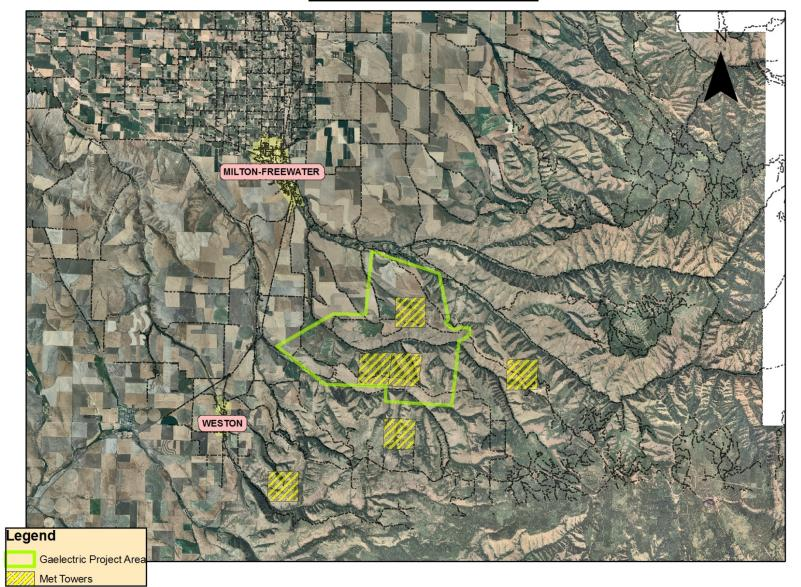
OVERLAPPING WATERSHED CONCERNS

Walla Walla Watershed: Upper Basin

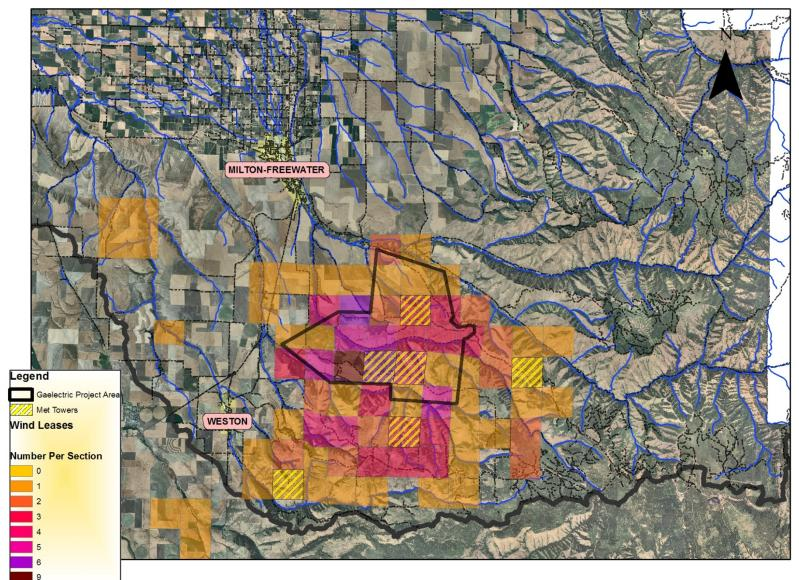


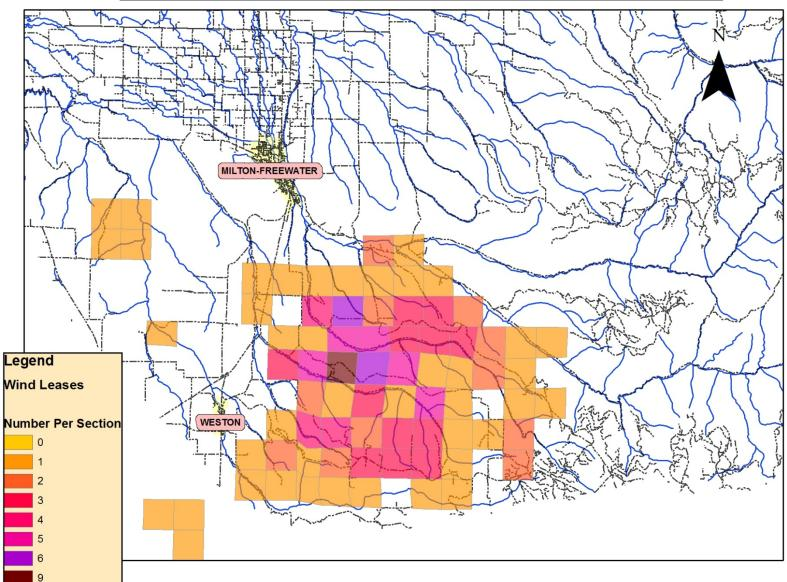
Legend

Met Tower Sites

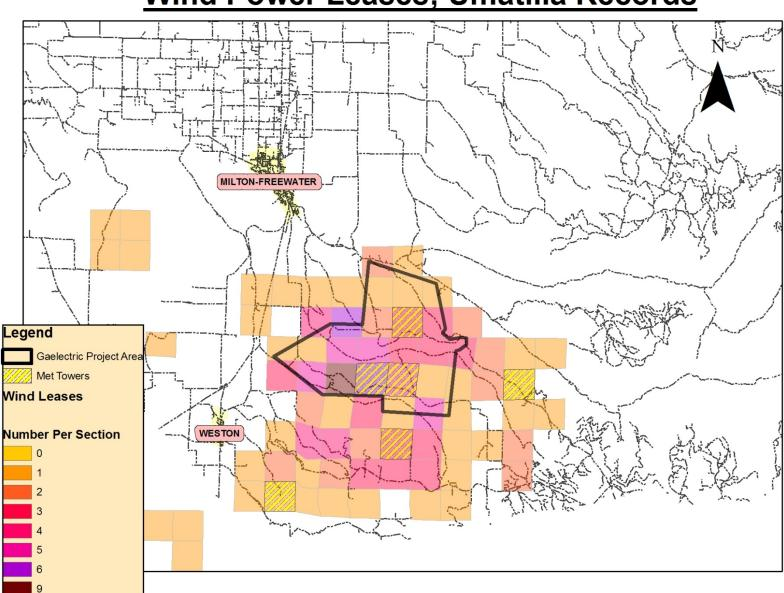


Walla Walla Basin: Land Involved with Wind Energy Leases



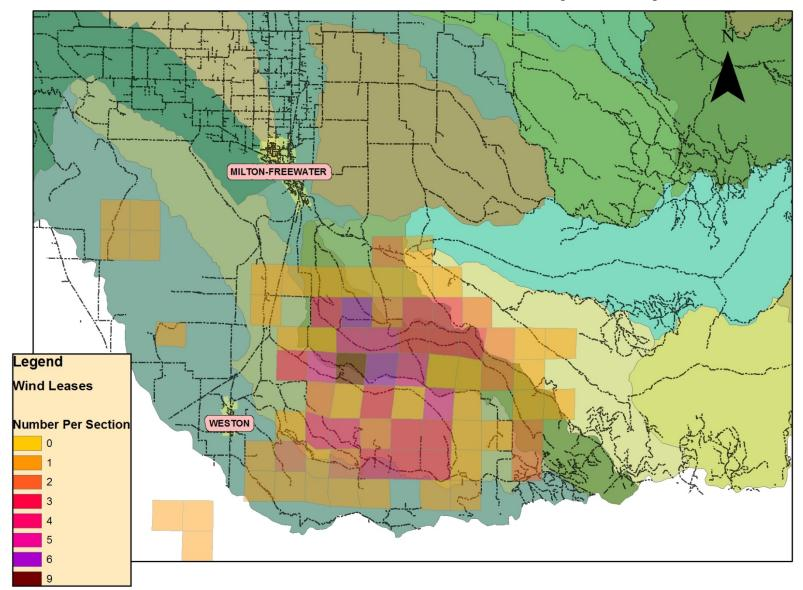


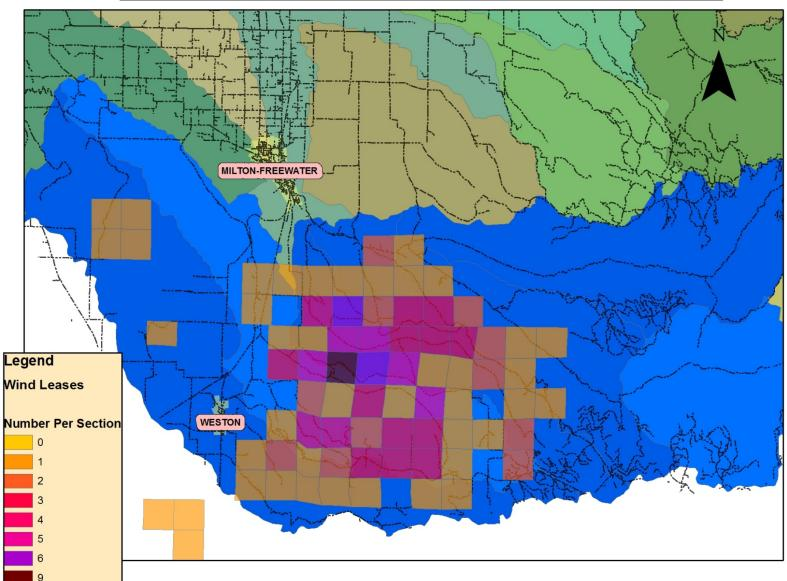
Walla Walla Subasins in Wind Power Area



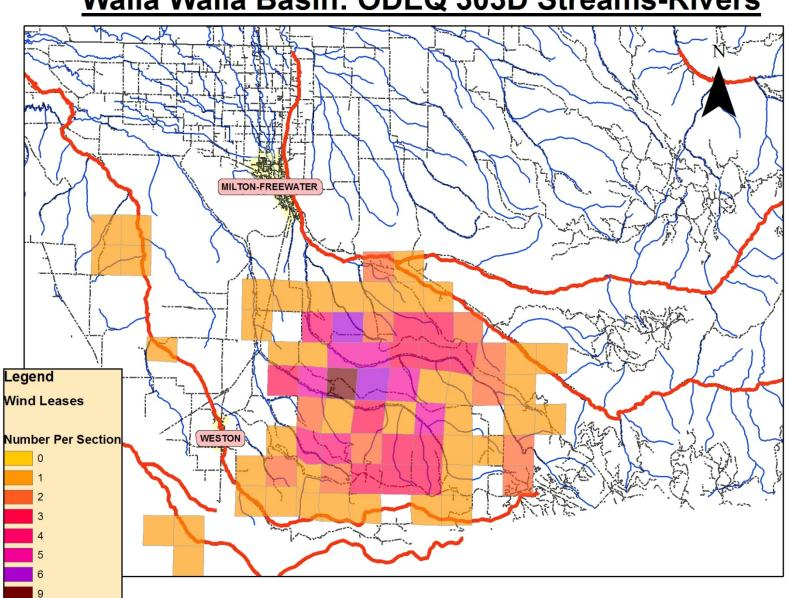
Wind Power Leases; Umatilla Records

Watershed Sub-basins (HUCs)

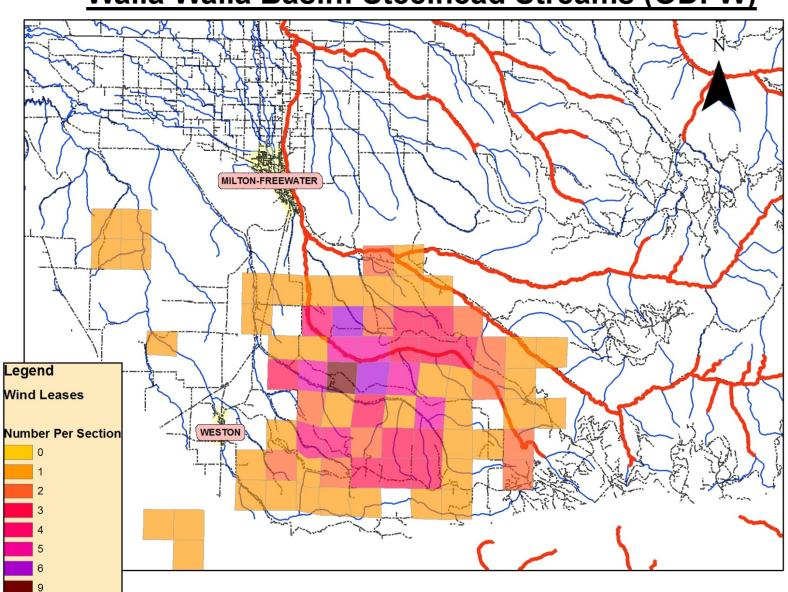




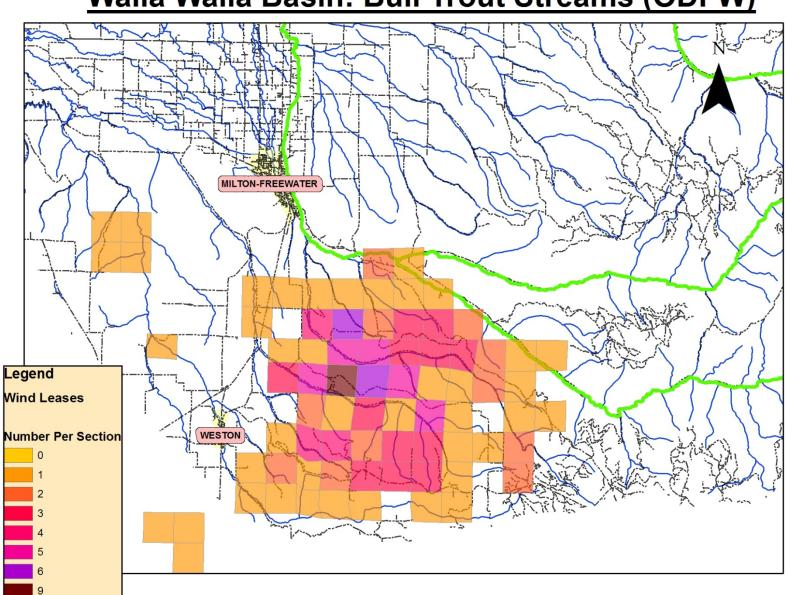
Walla Walla Subasins in Wind Power Area



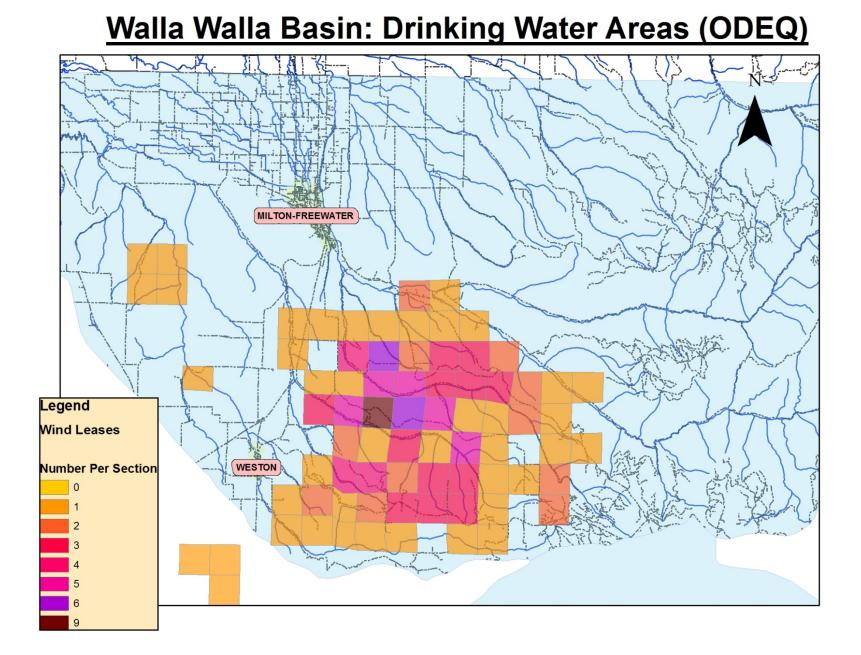
Walla Walla Basin: ODEQ 303D Streams-Rivers



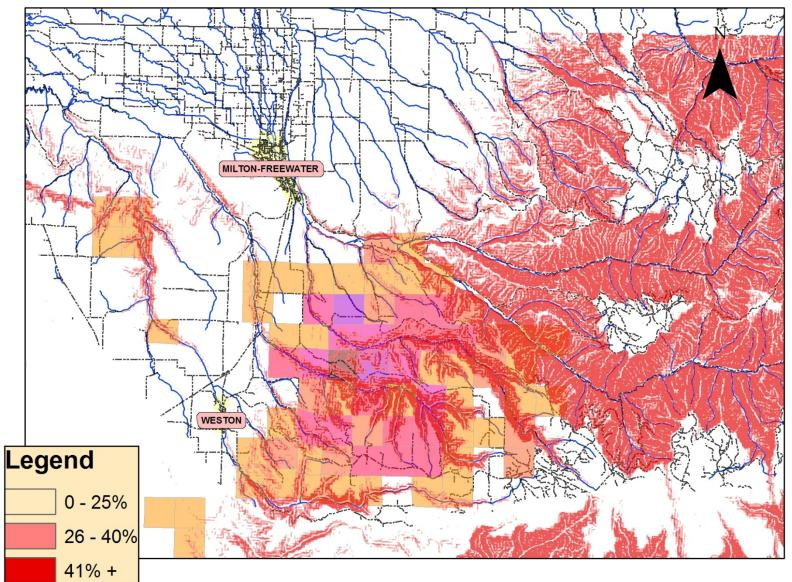
Walla Walla Basin: Steelhead Streams (ODFW)

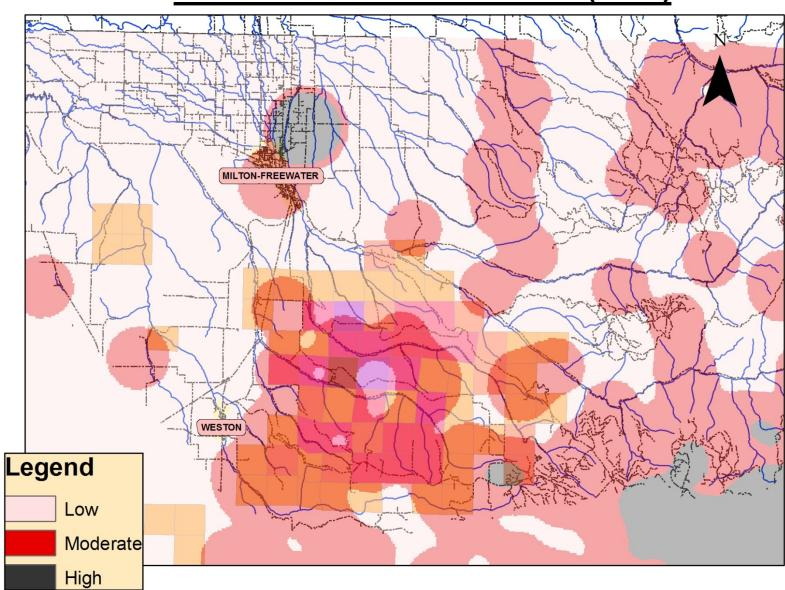


Walla Walla Basin: Bull Trout Streams (ODFW)









Walla Walla Basin: Fire Risk (ODF)

Walla Walla Basin: Concerns

