Background:	Requested Action:			
The County has received a petition from the Columbia Development Authority to annex the depot property into the Umatilla County Fire District #1. The fire district board has indorsed the petition and is agreeable to the annexation. The petition is before the Board to set for a public hearing. Since all of the property owners signed the petition, an election will not be necessary.	Adopt Order No. BCC2023-041			
ATTACHMENTS: Petition; District Resolution; Proposed Order				
********For Internal Use Only*******				
Checkoffs: () Dept. Heard (copy) () Human Resources (copy)	To be notified of Meeting:			
 () Fiscal (X) Legal (copy) () (Other - List:) 	Needed at Meeting:			

Scheduled for meeting on: October 4, 2023				
Action taken:				

AGENDA ITEM FOR ADMINISTRATIVE MEETING

FROM (DEPT/ DIVISION): County Counsel

SUBJECT: Umatilla County Fire District #1 Annexation

() Discussion only (X) Action

PETITION

FOR ANNEXATION TO UMATILLA COUNTY FIRE DSITRICT # 1

Umatilla annex proceedings to the Board of County Commissioners of Umatilla County to initiate We, the undersigned, petition

County Fire District # 1 territory not now a part of said district which is described as follows:	
This petition is filed pursuant to ORS 198.705 to 198.955. The names of other affected districts are: N/A	Organized under ORS N/A
The names of affected counties are: Umatilla County Umatilla County	
The territory the subject of this petition in {inhabited/uninhabited} — uninhabited	
The name(s) and address(es) of the principal petitioner(s) is (are):	Address
(1) Columbia Development Authority Debbie Pedro	Two Marine Drive PO Box 200
State of Oregon I, Mariu 24 Mile Undring in my presence. attached petition form(s) did so in my presence.	Boardman, OR 97818 Signature of person circulating petition
The foregoing instrument was acknowledged before me this 19th Day of September 2023, by Would E	Esthula Maduraga

3, by Maria Esthela Madria de Notaria Esthela Madria de Notary Public for Oregon My Commission expires 08 103) 2024

affected district:

Indorsement of

Maria Esthela Madrigal
NOTARY PUBLIC - OREGON
COMMISSION NO. 1001609
COMMISSION EXPIRES AUGUST 03, 2024

Umatilla County Fire District # 1

Resolution 2022 - 2023 # 3

A Resolution to Endorse a Property Owner's Petition to Umatilla County to Annex Property to the District Pursuant to ORS 198.857

Whereas, the Board of Directors of Umatilla County Fire District #1 (District) has received a request from Columbia Development Authority (CDA) requesting the District's endorsement for CDA's intended petition to Umatilla County to annex property to the District pursuant to ORS 198.857; and

Whereas, the subject property is located near Hermiston, Oregon, and is described in more detail in Exhibit A (the Property); and

Whereas, CDA's request is attached as Exhibit B to this Resolution; and

Whereas, CDA is the only owner of the Property and the Property is not protected by any fire protection district; and

Whereas, the real property shown on the map attached as "appendix A" to this resolution is contiguous to the District; and

Whereas, the District reviewed the request and determined that it is capable of providing service to the Property without adversely impacting the District's duties and obligations to existing District residents; and

Whereas, historically, the District has provided service to the Property due to the Property's proximity to District protected lands.

Now, therefore, the Board of Directors of Umatilla County Fire District # 1 hereby resolves as follows:

Section 1. As required by ORS 198.857, the Board of Directors endorses CDA's request to annex the Property to the District and requests the Board of Commissioners of Umatilla County to act favorably upon CDA's request.

Section 2. This resolution shall take effect upon passage.

Passed at the regular meeting, June 14, 2023.

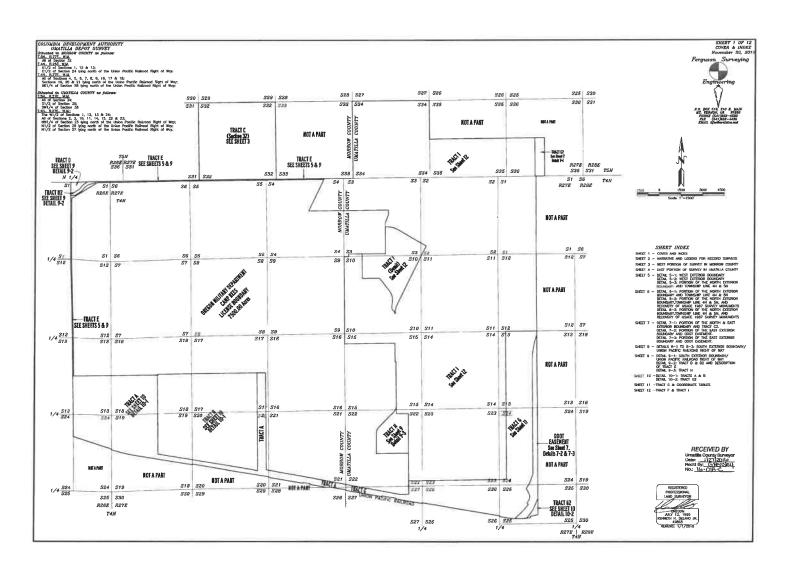
Ric Sherman, Board President

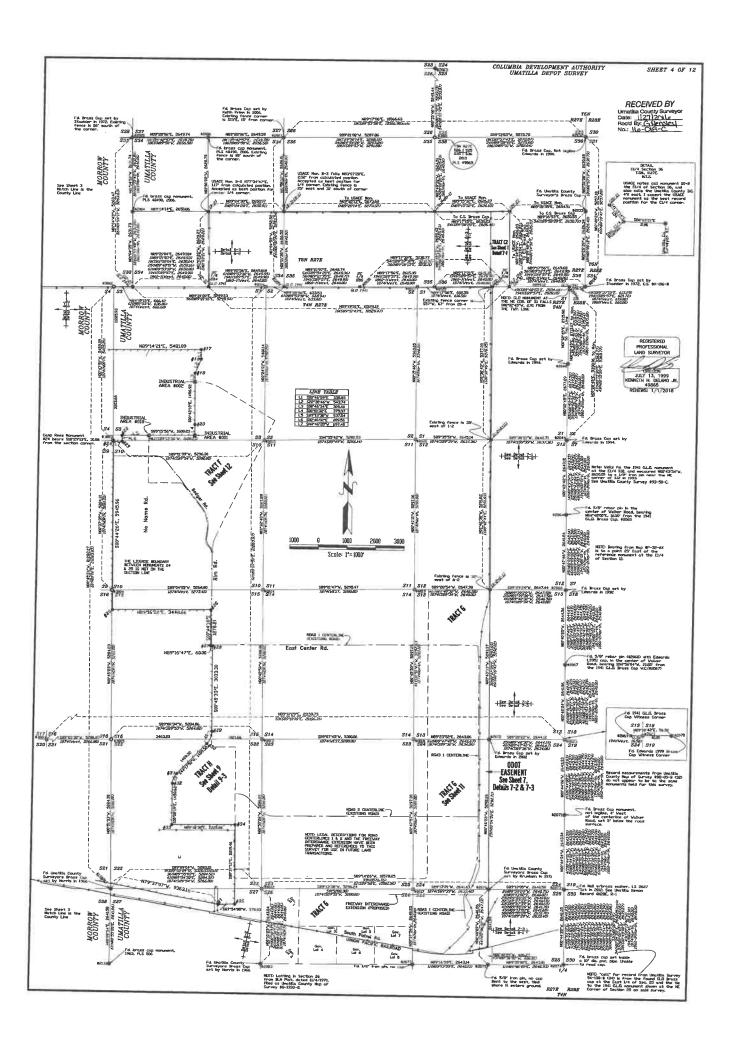
Attest:

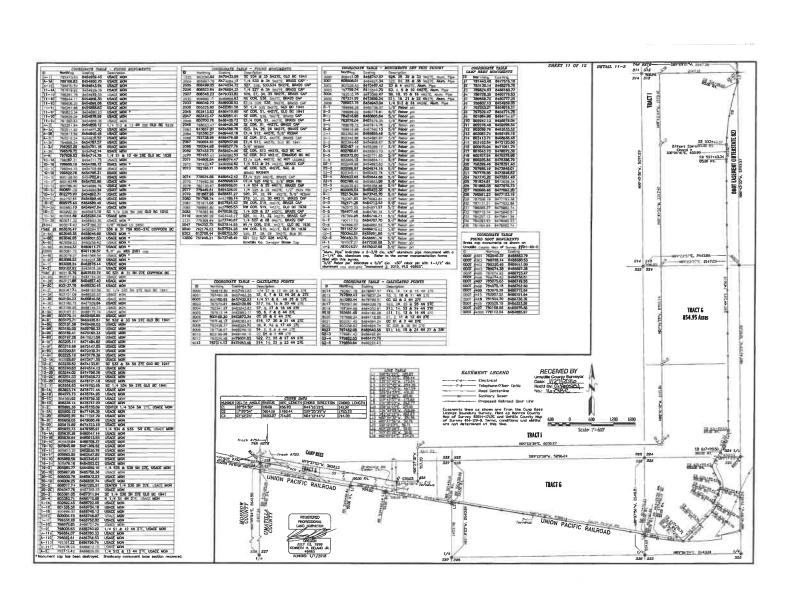
Reta Larson, Clerk

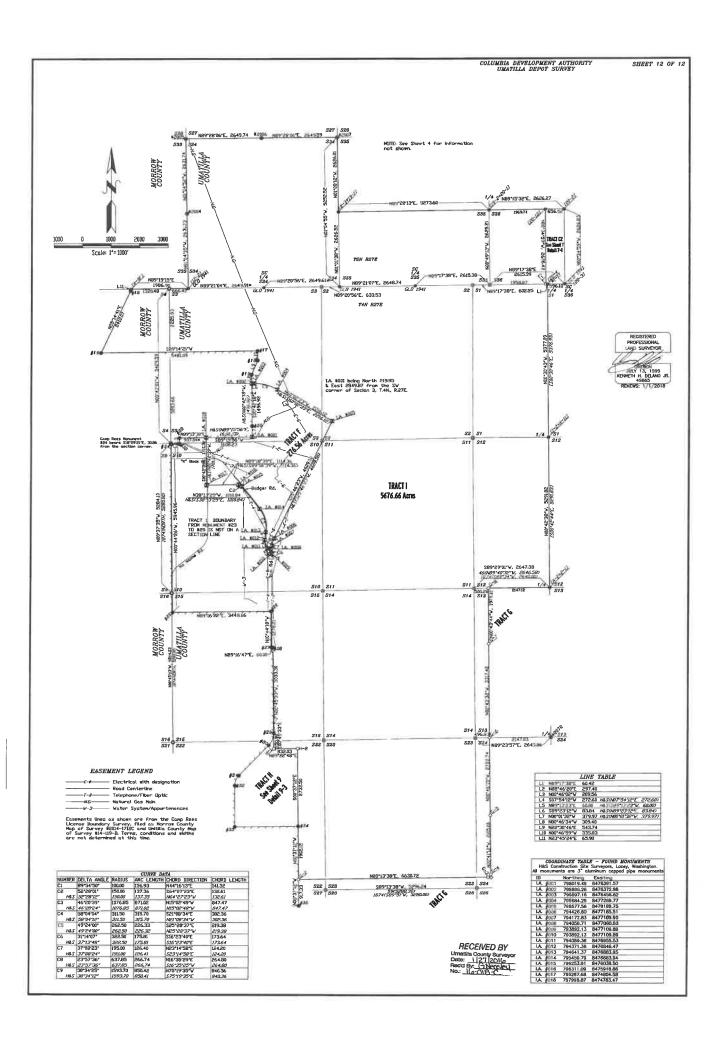
EXHIBIT A

Property Description and Map









TRACT F LEGAL DESCRIPTION

A tract of land situated in Sections 2, 3, 10 & 11, T.4N., R.27E., W.M., Umatilla County, Oregon, being more particularly described as follows;

Beginning at a brass cap monument designated "Industrial Area #1" (I.A.), said monument being on the Camp Rees boundary and being north 219.95 ft. and east 2849.87 ft. from the aluminum monument marking the SW corner Section 3;

Thence N00°01'32"W along the Camp Rees boundary, 379.97 ft. to the aluminum monument designated Camp Rees #20;

Thence N00°42'18"W along the Camp Rees boundary, 1496.92 ft. to a brass cap monument designated I.A. #2;

Thence N89°23'12"E, 83.84 ft. to a brass cap monument designated I.A. #3, being the point of curve for a 1593.70 ft. radius curve;

Thence along the said 1593.70 ft. radius curve (the chord of which bears S75°19'35"E, 840.36 ft.), 850.42 ft. to a brass cap monument designated I.A. #4;

Thence S60°02'23"E, 2216.12 ft. to a brass cap monument designated I.A. #5;

Thence S25°46'23"W, 4609.50 ft. to a brass cap monument designated I.A. #6, being the point of curve for a 637.85 ft. radius curve:

Thence along said 637.85 ft. radius curve (the chord of which bears S16°35'25"W, 264.80 ft.), 266.74 ft. to a brass cap monument designated I.A. #7, being the point of curve for a 195.00 ft. radius curve;

Thence along said 195.00 ft. radius curve (the chord of which bears S23°14'58"W, 124.20 ft.), 126.40 ft. to a brass cap monument designated I.A. #8, being the point of curve for a 322.50 ft. radius curve;

Thence along said 322.50 ft. radius curve (the chord of which bears S16°23'40"E, 173.64 ft.), 175.81 ft. to a brass cap monument designated I.A. #9;

Thence S89°13'23"W, 60.00 ft. to a brass cap monument designated I.A. #10, being the point of curve for a 262.50 ft. radius curve;

Thence along said 262.50 ft. radius curve (the chord of which bears N25°28'37"W, 219.38 ft.), 226.33 ft. to a brass cap monument designated I.A. #11, being the point of curve for a 311.50 ft. radius curve;

Thence along said 311.50 ft. radius curve (the chord of which bears N21°08'34'W, 302.36 ft.), 315.70 ft. to a brass cap monument designated I.A. #12;

Thence N07°54'12"E, 272.60 ft. to a brass cap monument designated I.A. #13, being the point of curve for a 1076.85 ft. radius curve;

Thence along said 1076.85 ft. radius curve (the chord of which bears N15°02'48"W, 847.47 ft.), 871.02 ft. to a brass cap monument designated I.A. #14;

Thence N38°13'25'W, 1010.84 ft. to a brass cap monument designated I.A. #15, being the point of curve for a 150.00 ft. radius curve;

Thence along said 150.00 ft. radius curve (the chord of which bears N64°27'23"W, 132.61 ft.), 137.36 ft. to a brass cap monument designated I.A. #16;

Thence S89°18'39"W, 1114.36 ft. to a brass cap monument designated I.A. #17;

Thence N00°42'39"W, 1701.32 ft. to a brass cap monument designated I.A. #18, said monument being on the Camp Rees boundary;

Thence N89°15'56"E along the Camp Rees boundary, 1608.23 ft. to the POINT OF BEGINNING.

Containing 276.56 Acres

All according to:
Morrow County Map of Survey #2016-1752D
Umatilla County Map of Survey #16-018-C
Refer to Sheets 12 of said Survey.

REGISTERED
PROFESSIONAL
LAND SURVEYOR

JULY 13, 1999 KENNETH H. DELANG JR. 49865

RENEWS: 1/1/2018

TRACT G LEGAL DESCRIPTION

A tract of land situated in Sections 13, 23, 24, 25, 26 & 27, T.4N., R.27E., W.M., Umatilla County, Oregon, being more particularly described as follows;

Beginning at the brass cap monument marking the southwest corner of Section 22;

Thence N00°51'33"W along the west line of Section 22, 185.85 ft. to a 5/8 pin with a 1-1/2" aluminum cap designated G-1, said point being on the Camp Rees Boundary;

Thence S79°37'07"E along the Camp Rees Boundary, 3832.13 ft. to the aluminum monument designated Camp Rees #1;

Thence continuing along the Camp Rees Boundary, N87°54'08"E, 578.03 ft. to the aluminum monument designated Camp Rees #35;

Thence continuing along the Camp Rees Boundary, N00°37'12"W, 917.33 ft. to a 5/8 pin with a 1-1/2" aluminum cap designated G-2;

Thence N89°13'38"E, 6630.72 ft. to a 5/8 pin with a 1-1/2" aluminum cap designated G-3, being the point of curve for a 100.00 ft. radius curve;

Thence along the said 100.00 ft. radius curve (the chord of which bears N44°16'13"E, 141.32 ft.), 156.93 ft. to a 5/8 pin with a 1-1/2" aluminum cap designated G-4, said point being on the centerline of an existing road;

Thence N00°41'12"W along the said centerline, 2105.06 ft. to a 5/8 pin with a 1-1/2" aluminum cap designated G-5;

Thence continuing along said centerline, N00°46'15"W, 2722.74 ft. to a 5/8 pin with a 1-1/2" aluminum cap designated G-6, said point also being on the north line of Section 24;

Thence continuing along said centerline, N00°43'32"W, 3317.42 ft. to a 5/8 pin with a 1-1/2" aluminum cap designated G-7;

Thence continuing along said centerline, N00°43'44"W, 1979.12 ft. to a 5/8 pin with a 1-1/2" aluminum cap designated G-8, said point also being on the north line of Section 13;

Thence N89°29'01"E along the north line of Section 13, 2147.12 ft. the U.S. Army Corps of Engineer's Brass Cap, designated A-2, being the N1/4 corner of Section 13;

Thence S00°43'33"E along the north-south center of section line of Section 13, 256.44 ft. to the westerly line of an easement granted to the Oregon Department of Transportation (ODOT) in Reel 110, Page 1013 of the Umatilla County Deed Records, being 85.00 westerly of centerline station SB 516+08.60, said point being the point of curve for a 5814.18 ft. radius curve;

Thence along the westerly line of the said ODOT easement as follows;

Thence along said 5814.18 ft. radius curve (the chord of which bears S09°55'39"W, 1753.72), 1760.44 ft. to a point being 85.00 ft. westerly of centerline station SB 533+43.37, being the point of curve for an 403.02 ft. long offset spiral curve;

Thence along the said offset spiral curve (the chord of which bears S00°04'41"E, 402.99 ft.), 403.02 ft. to a point 85.00 ft. westerly of centerline station SB 537+43.34;

Thence S00°44'51"E, 7456.19 ft. to a point 85.00 ft. westerly of centerline station SB 611+99.53;

Thence S18°58'04"W, 637.33 ft. to a point 300.00 ft. westerly of centerline station SB 617+99.50;

Thence S31°37'45"W, 467.59 ft. to a point 300.00 ft. westerly of centerline station SB 621+99.47;

Thence S26°24'59"E, 491.10 ft. to a point 300.00 ft. westerly of centerline station SB 626+99.44;

Thence S08°22'00"E, 185.81 ft. to a point 230.00 ft. westerly of centerline station SB 628+99.43;

Thence S19°43'57"W, 175.82 ft. to a point 230.00 ft. westerly of centerline station SB 630+99.42;

Thence S31°35'03"W, 262.77 ft. to a point 250.00 ft. westerly of centerline station SB 633+99.40;

Thence S58°16'03"E, 125.00 ft. to a point 120.00 ft. westerly of centerline station SB 633+99.40;

Thence S36°33'09"W, 218.28 ft. to a point 130.00 ft. westerly of centerline station SB 636+33.39;

Thence S43°12'15"W, 482.83 ft. to a point 125.00 ft. westerly of centerline station SB 641+33.36;

Thence S46°15'09"W, 639.35 ft. to a point 125.00 ft. westerly of centerline station SB 647+72.71, said point also being on the northerly right of way of the Union Pacific Railroad;

Thence along the said northerly right of way line of the Union Pacific Railroad as follows;

Thence along a 5683.27 ft. radius curve (the chord of which bears N84°10'44'W, 714.38 ft.), 714.85 ft. to a point 50.00 ft. northerly of railroad centerline station 464+09.50;

Thence N80°34'32"W, 351.96 ft. to a point 50.00 ft. northerly of railroad centerline station 467+61.46, said point being on the west line of Section 25;

Thence N00°37'56'W, 50.78 ft. to a point 100.00 ft. northerly of railroad centerline station 467+70.33, said point also being on the west line of Section 25;

Thence N80°34'32"W, 5388.14 ft. to a point 100.00 ft. northerly of railroad centerline station 521+58.46, said point being on the west line of Section 26;

Thence S00°10'23"E, 50.71 ft. to a point 50.00 ft. northerly of railroad centerline station 521+50.01, said point also being on the west line of Section 26;

Thence N80°34'32'W, 1848.63 ft. to a point 50.00 ft. northerly of railroad centerline station 539+98.64;

Thence N09°25'28"E, 50.00 ft. to a point 100.00 ft. northerly of railroad centerline station 539+98.64;

Thence N80°34'32"W, 999.82 ft. to a point 100.00 ft. northerly of railroad centerline station 549+98.46:

Thence S09°25'28"W, 50.00 ft. to a point 50.00 ft. northerly of railroad centerline station 549+98.46;

Thence N80°34'32'W, 2510.70 ft. to a point 50.00 ft. northerly of railroad centerline station 575+09.09, said point also being on the west line of Section 27;

Thence N00°09'54"E along the said west line of Section 27, 234.24 ft. to the POINT OF BEGINNING.

Containing 854.95 Acres

All according to: Morrow County Map of Survey #2016-1752D Umatilla County Map of Survey #16-018-C Refer to Sheets 11, Detail 11-2 said Survey.

RENEWS: 1/1/2018

OREGON JULY 13, 1999 KENNETH H. DELANO JR. 49865

PEGISTERED PROFESSIONAL LAND SURVEYOR

TRACT G2 LEGAL DESCRIPTION

A tract of land situated in NW1/4 of Section 25, T.4N., R.27E., W.M., Umatilla County, Oregon, being more particularly described as follows;

Beginning at a point on the east line of the said NW1/4 of Section 25 (designated as point G2-1), said point being S00°40'09"E, 943.16 ft. from the N1/4 corner of said Section 25;

Thence S00°40'09"E along the said east line of Section 25, 1098.83 ft. to a point (designated as point G2-2), said point being at the intersection of the east line of Section 25 and the north right of way line of the Union Pacific Railroad;

Thence along the north right of way line of the Union Pacific railroad on a 5583.27 ft. radius curve (the chord of which bears S78°40'09.5"W, 546.58 ft.), 546.80 ft. to a point being 150.00 ft. northerly of railroad centerline station 460+00;

Thence continuing along said railroad right of way, S08°31'30"E, 100.00 ft. to a point being 50.00 ft. northerly of railroad centerline station 460+00;

Thence continuing along said railroad right of way on a 5683.27 ft. radius curve (the chord of which bears S82°44'55"W, 252.65 ft.), 252.67 ft. to a point being 50.00 ft. northerly of railroad centerline station 462+54.90, said point also being the intersection of said railroad right of way and the easterly line of an Easement granted to the Oregon Department of Transportation (ODOT) for Interstate 82 (I82);

Thence N36°21'59"E along the said easterly ODOT easement line, 744.70 ft. to a point being 340.00 easterly of the South Bound "SB" I-82 Centerline station 636+33.39;

Thence continuing along the ODOT easement line, N23°17'16"E, 802.65 ft. to the POINT OF BEGINNING.

Containing 8.05 Acres

All according to:
Morrow County Map of Survey #2016-1752D
Umatilla County Map of Survey #16-018-C
Refer to Sheet 10, Detail 10-2 of said Survey.

REGISTERED PROFESSIONAL

LAND SURVEYO

JULY 13, 1999 KENNETH H. DELANO JR.

49865

RENEWS: 1/1/2018

TRACT H LEGAL DESCRIPTION

A tract of land situated in Sections 15 & 22, T.4N., R.27E., W.M., Umatilla County, Oregon, being more particularly described as follows;

Beginning at the aluminum monument designated "Camp Rees #33", said monument being on the Camp Rees License Boundary as shown on Umatilla County Map of Survey #14-119-B, said monument also being 2974.87 ft. South and 2172.35 ft. East of the aluminum monument marking the NW corner of Section 22;

Thence along the Camp Rees boundary as follows:

Thence N00°02'19"W, 1458.62 ft. to the aluminum monument designated Camp Rees #32, being the point of curve for a 500.00 ft. radius curve;

Thence along said 500.00 ft. radius curve (the chord of which bears N22°07'46"E, 377.33 ft.), 386.91 ft. to the aluminum monument designated Camp Rees #31;

Thence N44°17'51"E, 1489.32 ft. to the aluminum monument designated Camp Rees #30, being the point of a 600.00 ft. radius curve;

Thence along said 600.00 ft. radius curve (the chord of which bears N21°46'09"E, 459.77 ft.), 471.83 ft. to the aluminum monument designated Camp Rees #29;

Thence leaving the Camp Reese Boundary, S00°45'33"E, 550.98 ft. to a to a 5/8 pin with a 1-1/2" aluminum cap designated H-1;

Thence N89°22'48"E, 832.03 ft. to a to a 5/8 pin with a 1-1/2" aluminum cap designated H-2;

Thence S00°37'12"E, 2732.50 ft. to the aluminum monument designated Camp Rees #34;

Thence S89°18'30"W along the Camp Rees Boundary, 2220.80 ft. to the POINT OF BEGINNING.

Containing 126.57 Acres

All according to:
Morrow County Map of Survey #2016-1752D
Umatilla County Map of Survey #16-018-C
Refer to Sheet 9, Detail 9-3 of said Survey

PROFESSIONA
I ANT SUBMITE

APPOINT
JULY 13, 1999
KENNETH H. LELANC JR.
49865
RENEWS. 171/2015

CDA Umatilla Depot Survey Tract H Legal Description Page 1 of 1

TRACT I LEGAL DESCRIPTION

A tract of land situated in Sections 34, 35 & 36, T.5N., R.27E., and in Sections 1, 2, 3, 4, 10, 11, 12, 13, 14, 15, 22, 23 & 24, T.4N., R.27E., W.M., Umatilla County, Oregon, being more particularly described as follows:

Beginning at the SW corner of Section 34, T.5N., R.27E., said point being marked with the GLO brass cap monument;

Thence N01°04'35'W along the west line of said Section 34, 2631.73 ft. to the W1/4 of said section, being marked with a brass cap monument;

Thence continuing along the said west line, N01°04'52"W, 2631.74 ft. to the NW corner of said Section 34, being marked with a brass cap monument;

Thence N89°28'06"E along the north line of said Section 34, 2649.74 ft. to the N1/4 corner of said Section 34, being marked with a brass cap monument;

Thence continuing along the said north line, N89°28'06"E, 2649.59 ft. to the NE corner of said Section 34, being marked with brass cap monument;

Thence S01°08'12"E along the east line of said Section 34, 2626.01 ft. to the E1/4 of said Section 34, being marked with an U.S. Army Corps of Engineers(USACE) monument, designated B-2;

Thence N89°20'13"E along the east-west center of section line of Section 35, T.5N., R.27E., 5273.60 ft. to the W1/4 corner of said Section 35, being marked with an USACE brass monument, designated 19-2;

Thence N89°15'32"E along the east-west center of section line of Section 36, T.5N., R.27E., 1969.75 ft. to an USACE brass monument, designated 20-1D;

Thence S00°34'59"E, 2626.42 ft. to an aluminum monument, designated C-1, on the south line of said Section 36;

Thence N89°17'38"E along the said south line of Section 36, 60.42 ft. to the N1/4 of Section 1, T.4N., R.27E., being marked with an USACE brass monument, designated 20-4;

Thence S00°30'43"E along the north-south center of section line of said Section 1, 5377.09 ft. to the 1/4 corner common to Section 1 & 12, being marked with an USACE brass monument, designated 1-2;

Thence S00°42'38"E along the north-south center of section line of said Section 12, 5291.82 ft. to the 1/4 corner common to Section 12 & 13, being marked with an USACE brass monument, designated A-2;

Thence S89°29'01"W along the north line of said Section 13, 2147.12 ft. to a 5/8 pin with a 1-1/2" aluminum cap designated G-8, said point being on the centerline of an existing road;

Thence S00°43'44"E along the said road centerline, 1979.12 ft. to a 5/8 pin with a 1-1/2" aluminum cap designated G-7;

Thence continuing along the said road centerline as follows;

Thence S00°43'32"E, 3317.42 ft. to a 5/8 pin with a 1-1/2" aluminum cap designated G-6;

Thence S00°46'15"E, 2722.74 ft. to a 5/8 pin with a 1-1/2" aluminum cap designated G-5;

Thence S00°41'12"E, 2105.06 ft. to a 5/8 pin with a 1-1/2" aluminum cap designated G-4, being

Thence S00°41'12"E, 2105.06 ft. to a 5/8 pin with a 1-1/2" aluminum cap designated G-4, being the point of beginning of a 100.00 ft. radius curve;

Thence leaving the said road centerline along the 100.00 ft. radius curve (the chord of which bears \$44°16'13"W, 141.32 ft.), 156.93 ft. to a 5/8 pin with a 1-1/2" aluminum cap designated G-3;

Thence S89°13'38"W, 6630.72 ft. to a 5/8 pin with a 1-1/2" aluminum cap designated G-2, said point being on the Camp Rees Boundary;

Thence N00°37'12"W along the said Camp Rees Boundary, 1902.12 ft. to an aluminum cap monument designated Camp Rees #34;

Thence N00°37'12"W, 2732.50 ft. to a 5/8 pin with a 1-1/2" aluminum cap designated H-2;

Thence S89°22'48"W, 832.03 ft. to a 5/8 pin with a 1-1/2" aluminum cap designated H-1;

Thence N00°45'33"W, 550.98 ft. to an aluminum cap monument designated Camp Rees #29;

Thence along the Camp Rees Boundary as follows:

Thence N00°45'33"W, 3033.30 ft. to an aluminum cap monument designated Camp Rees #28;

Thence S89°16'47"W, 60.00 ft. to an aluminum cap monument designated Camp Rees #27;

Thence N00°44'18"W, 1278.21 ft. to an aluminum cap monument designated Camp Rees #26;

Thence S89°16'22"W, 3448.66 ft. to an aluminum cap monument designated Camp Rees #25;

Thence N00°44'26"W, 5945.96 ft. to an aluminum cap monument designated Camp Rees #24;

Thence N88°46'20"E, 297.40 ft. to an aluminum cap monument designated Camp Rees #23;

Thence N00°46'02"W, 209.56 ft. to an aluminum cap monument designated Camp Rees #22;

Thence N89°13'30"E, 937.54 ft. to a brass cap monument designated Industrial Area #018;

Thence S00°42'39"E, 1701.32 ft. to a brass cap monument designated Industrial Area #017;

Thence N89°18'39"E, 1114.36 ft. to a brass cap monument designated Industrial Area #016, being the point of beginning of a 150.00 ft. radius curve;

Thence along the said 150.00 ft. radius curve (the chord of which bears S64°27'23"E, 132.61 ft.), 137.36 ft. to a brass cap monument designated Industrial Area #015:

Thence S38°13'25"E, 1010.84 ft. to a brass cap monument designated Industrial Area #014, being the point of beginning of a 1076.85 ft. radius curve;

Thence along the said 1076.85 ft. radius curve (the chord of which bears S15°02'48"E, 847.47 ft.), 871.02 ft. to a brass cap monument designated Industrial Area #013;

Thence S07°54'12"W, 272.60 ft. to a brass cap monument designated Industrial Area #012, being the point of beginning of a 311.50 ft. radius curve;

Thence along the said 311.50 ft. radius curve (the chord of which bears S21°08'34"E, 302.36 ft.), 315.70 ft. to a brass cap monument designated Industrial Area #011, being the point of beginning of a 262.50 ft. radius curve:

Thence along the said 262.50 ft. radius curve (the chord of which bears S25°28'37"E, 219.38 ft.), 226.33 ft. to a brass cap monument designated Industrial Area #010;

Thence N89°13'23"E, 60.00 ft. to a brass cap monument designated Industrial Area #009, being the point of beginning of a 322.50 ft. radius curve;

Thence along the said 322.50 ft. radius curve (the chord of which bears N16°23'40"W, 173.65 ft.), 175.81 ft. to a brass cap monument designated Industrial Area #008, being the point of beginning of a 195.00 ft. radius curve:

Thence along the said 195.00 ft. radius curve (the chord of which bears N23°14'58"E, 124.20 ft.), 126.40 ft. to a brass cap monument designated Industrial Area #007, being the point of beginning of a 637.85 ft. radius curve;

Thence along the said 637.85 ft. radius curve (the chord of which bears N16°35'25"E, 264.80 ft.), 266.74 ft. to a brass cap monument designated Industrial Area #006;

Thence N25°46'23"E, 4609.50 ft. to a brass cap monument designated Industrial Area #005;

Thence N60°02'23"W, 2216.12 ft. to a brass cap monument designated Industrial Area #004, being the point of beginning of a 1593.70 ft. radius curve;

Thence along the said 1593.70 ft. radius curve (the chord of which bears N75°19'35"W, 840.36 ft.), 850.42 ft. to a brass cap monument designated Industrial Area #003;

Thence S89°23'12"W, 83.84 ft. to a brass cap monument designated Industrial Area #002, said point being on the Camp Rees Boundary;

Thence along the Camp Rees Boundary as follows:

Thence N00°46'34"W, 309.40 ft. to an aluminum cap monument designated Camp Rees #19;

Thence N22°30'47"E, 543.74 ft. to an aluminum cap monument designated Camp Rees #18;

Thence N00°46'59"W, 335.83 ft. to an aluminum cap monument designated Camp Rees #17;

Thence S89°14'20"W, 5481.09 ft. to an aluminum cap monument designated Camp Rees #16;

Thence N25°14'41"E, 2412.07 ft. to an aluminum cap monument designated Camp Rees #15;

Thence N23°45'24"E, 65.90 ft. to an USACE brass monument, designated A-9F, said point being on the south line of Section 33, T.5N., R.27E.;

Thence N89°19'15"E along the south line of Section 33, 1986.90 ft. to the POINT OF BEGINNING.

Containing 5676.66 Acres

All according to:
Morrow County Map of Survey #2016-1752D
Umatilla County Map of Survey #16-018-C
Refer to Sheet 12 said Survey.

REGISTERED PROFESSIONAL LAND SURVEYOR

JULY 13, 1999 KENNETH H. DELANG JR. 49865

RENEWS: 1/1/2018

EXHIBIT B

Owner's Request to Annex



April 26, 2023

Umatilla County Fire District # 1 Chief Scott Stanton 320 South First Street Hermiston, Oregon 97838

Dear Chief Stanton,

The Columbia Development Authority Board of Directors voted on Tuesday, April 25, 2023, unanimously to annex the Umatilla County CDA property into Umatilla County Fire District #1. We understand that your team will provide structural and wildland fire protection, rescue, hazmat, and fire prevention services, as well as paramedic ambulance services to the Columbia Development Authority. Access will be by the way of our two highway systems I82 or I84.

I have been authorized by the CDA board to fill out the Umatilla petition to annex the property located in Umatilla County. At this time the CDA will also provide a map and legal description of the property.

We look forward to working with you through the process of this annexation. The CDA believes this is the best opportunity for the protection of the recently acquired CDA property.

Best Regards,

Greg Smith

Executive Director

Columbia Development Authority

THE BOARD OF COMMISSIONERS OF UMATILLA COUNTY

STATE OF OREGON

In the Matter of Setting)		
Hearing on Annexation to)	Order No.	BCC2023-041
Umatilla County Fire District #1)		

WHEREAS, in accordance with ORS 198.857, the Umatilla County Board of Commissioners has received a petition from the Columbia Development Authority in an unincorporated area of Umatilla County that desires annexation to the Umatilla County Fire District #1;

WHEREAS, the petition was signed by all the owners of all the lands in the territory to be annexed; and

WHEREAS the board of the Umatilla County Fire District #1 has indorsed the petition for annexation.

NOW THEREFORE, the Board of Commissioners orders that:

- 1. Umatilla County accepts the petition for annexation to the Umatilla County Fire District #1 pursuant to ORS 198.857.
- 2. A hearing on the petition will be held on November 8, 2023, at 9:00 a.m., in Room 130, Umatilla County Courthouse, 216 SE 4th Street, Pendleton, Oregon.
- 3. Written notice of the hearing shall be mailed to the Columbia Development Authority and the board of the Umatilla County Fire District #1.

DATED this 4st day of October, 2023.

UMATILLA COUNTY BOARD OF COMMISSIONERS

Daniel N. Dorran, Chair

Order No. BCC2023-041 - Page 1 of 2

John M. Shafer, Commissioner

Celinda A. Timmons, Commissioner

ATTEST:

OFFICE OF COUNTY RECORDS

Records Officer