AGENDA ITEM FOR ADMINISTRATIVE MEETING		() Discussion only
		(X) Action
FROM (DEPT/ DIVISION):	County Counsel	

SUBJECT: Canal Road Legislation

Background: A portion of Canal Road does not follow the established course of the road. The Board initiated the legalization process for this segment of the road, and set a public hearing to consider the matter on February 21, 2024. Notice has been posted and sent to the adjacent land owners. The matter is before the Board for the hearing and possible legalization of the road.

Requested Action:

- 1. Conduct Public Hearing
- 2. Adopt Order No. RD2023-03

ATTACHMENTS: Report; Proposed Order

*******For I	nternal Use Only********
Checkoffs:	•
() Dept. Heard (copy)	To be notified of Meeting:
() Human Resources (copy)	Tom Fellows
() Fiscal	
(X) Legal (copy)	Needed at Meeting:
() (Other - List:)	
************	**********
Scheduled for meeting on: February 21, 202	24
Action taken:	
************	*********
Follow-up:	

UMATILLA COUNTY PUBLIC WORKS DEPARTMENT

ROAD REPORT COUNTY ROAD NO. 1179

PROPOSED LEGALIZATION OF A PORTION OF CANAL ROAD, COUNTY ROAD NO. 1179

Table of Contents

Road Report

	Cover Page
	Table of Contents
	Introduction & Background
	History & Current Use
	Why a Road Legalization is Needed
	Impact to Utilities and Property Owners
	Recommendation
Apper	ndices
Apper	ndix 1: 1956 Aerial Photo (NZ-2P-46)
Apper	ndix 2: Old County Road No. 6816-11
	Petition
	Road Notice
	Field Notes
	Report of County Road Viewers
	Plat
	Final Order
Apper	ndix 3: Adjacent Property Owners
Apper	ndix 4: Canal Road Utility Contacts 13
Anner	ndix 5: Preliminary Legalization Survey

Introduction & Background

The Umatilla County Public Works Director has determined that a portion of Canal Road, County Road No. 1179, as travelled, used, and maintained for 10 years or more, does not agree with the existing records, and in some locations, records are missing or lost.

That portion of Canal Road lying between US Highway 395 and a point around 500 feet north of Feedville Road, County Road No. 1000F lacks record acquisition documents. It is believed that these records are missing or lost. The remaining portion of Canal Road proposed for legalization is part of old County Road No. 681 which does not agree with the current road location as traveled for 10 years or more and begins at a point around 500 feet north of aforementioned Feedville road and runs Northerly to a point near the West Quarter Corner of Section 20, Township 4 North, Range 29 East, W.M.

The Public Works Department proposes legalization of Canal Road, as previously described, in preparation for a road improvement project. Legalization will fix the road right-of-way to the current as-travelled road location, correcting the record and allowing future improvements to move forward without delay.

A preliminary survey has been conducted outlining the proposed new right-of-way and has been included in this report for review and consideration.

History & Current Use

Old County Road No. 681 was Petitioned for on December 23, 1909 at a width of 60 feet. Notice was posted on November 2, 1910. The report of County Road Viewers, Survey, and Field Notes were filed on March 3, 1910 where the route was found practicable and recommended to be established and declared a public highway.

The road began at the Northeast Corner of the Southeast Quarter of the Southeast Quarter of Section 29, Township 4 North, Range 29 East, W.M., and ran northwesterly through Sections 29 and 20 to the west line of Section 20. It then ran north along the section line to the Northwest Corner of Section 17 of said Township and Range, to current County Road No. 1198, East Highland Extension. Only that portion of old County Road No. 681 which runs north along the west line of Sections 17 & 20 is still used and maintained. That portion running northwesterly through Sections 29 and 20 is no longer in use by the general public or the Public Works Department. It is the intent of the Public Works Department to declare this unused portion of old County Road No. 681 void, and the road relocated and legalized in its current location.

That portion of Canal Road where records are missing or lost can clearly be seen in 1956 aerial photo NA-29-46, Umatilla County Survey records, indicating its long time use and maintenance. This, along with Umatilla County Public Works maintenance records provides proof that this portion of Canal Road has been travelled, used, and maintained for 10 years or more.

Why a Road Legalization is Needed

The portion of Canal Road proposed for legalization does not agree with the existing records, and in some locations, records are missing or lost. The road meets requirements outlined in State Statute and is a good candidate for legalization, fixing the right-of-way and voiding any portion of old right-of-way no longer in use. Legalization will fix the right-of-way making improvement projects and the need for additional right-of-way acquisition possible. All of which will be in the best interest of the general public by preserving local access rights and allowing continued use of the road system.

Impacts to Utilities and Property Owners

The Public Works Department finds no adverse impacts to utilities or property owners at this time. Legalization will correct the record, allowing property owners to maintain access to a public road. A utility locate request was submitted under Ticket #23334866. Field investigation of all marked utilities and measurement to utility structures indicate they will remain within the legalized location of Canal Road, most of which also possess a Utility Permit issued by the Public Works Department.

Recommendation

The Umatilla County Public Works Department recommends that Canal Road be legalized in the location shown on the preliminary road survey, pursuant to ORS 368-201 to 368-221. The width is recommended to be 60 feet wide, consistent with the width petitioned for on old Road No. 681, and Umatilla County Development Code Standard width for Local Roads and new County Road construction.



To the Honorable County County	rt of the State of Oregon, for Umatilla County.
WE THE UNDERSIGNED, your petition	ers, who are freeholders of said Umatilla County, Oregon, ond who reside in
the road district, or districts where said road is to be	laid out, respectfully petition your honorable body to cause to be laid out,
located, and established a County Road in said C	County and State, commencing, running and terminating as follows, to-wit:
east Quarter & Section 29,	in Township 4 North, Range 29 E. W. M., and
running thence North 48° Wes	h, Range 29 E. W. M., then ce North along the
section lines 24,440 feet	to the Northwest corner of Section 5, in Town-
ship 4 North, Range 29 E. V	V. M.
	5
Said road to be 60 feet wide.	
And your petitioners will ever pray.	
And your petitioners will ever pray.	of December 1,1909
And your petitioners will ever pray.	
And your pelitioners will ever pray. Dated this Z3 day NAMES.	of Decenter 1,1909
And your petitioners will ever pray. Dated this 23 day NAMES. Frank Sloan	of Decenter 1,1909 NAMES.
And your petitioners will ever pray. Dated this 23 day NAMES. Frank Alban Jallaha	of Decenter, 1909. NAMES.
And your petitioners will ever pray. Dated this 23 day NAMES. Frank Alban Journal	of Decenter 1,1909. NAMES.
And your petitioners will ever pray. Dated this 23 day NAMES. Frank Sloan January January January Languary Languary Languary Languary Languary Languary Languary Languary Languary	of Decenser, 1909 NAMES.
And your petitioners will ever pray. Dated this 23 day NAMES. Frank Sloan J. C. Gallan J. C. G. Gallan J. C. G. Gallan J. C. G. Gallan J. C. Gallan J. C. G. Gallan J. C. Gallan J. C. G. Gallan J. C. G	of Decenter 1,1909. NAMES.
And your petitioners will ever pray. Dated this 23 day NAMES. Frank Sloan J. C. Gallan J. C. G. Gallan J. C. G. Gallan J. C. G. Gallan J. C. Gallan J. C. G. Gallan J. C. Gallan J. C. G. Gallan J. C. G	of December 1,1909 NAMES.
And your petitioners will ever pray. Dated this 23 day NAMES. Frank Sloan J. C. Gallan J. C. G. Gallan J. C. G. Gallan J. C. G. Gallan J. C. Gallan J. C. G. Gallan J. C. Gallan J. C. G. Gallan J. C. G	of Decenter 1,1909 NAMES.
And your petitioners will ever pray. Dated this 23 day NAMES. Frank Sloan J. D. Galler J. D. Galler J. D. Galler J. D. Galler J. D. L. Lucler J. D. Lucler J. Luc	of Decenter 1,1909 NAMES.
And your petitioners will ever pray. Dated this 23 day NAMES. Frank Sloan J. D. Galler J. D. Galler J. D. Galler J. D. Galler J. D. L. Lucler J. D. Lucler J. Luc	of Decenter 1,1909. NAMES.
And your petitioners will ever pray. Dated this 23 day NAMES. Frank Sloan J. D. Galler J. D. Galler J. D. Galler J. D. Galler J. D. L. Lucler J. D. Lucler J. Luc	of Decenter 1,1909. NAMES.
And your petitioners will ever pray. Dated this 23 day NAMES. Frank Sloan J. D. Galler J. D. Galler J. D. Galler J. D. Galler J. D. L. Lucler J. D. Lucler J. Luc	of Decenter 1,1909. NAMES.
And your petitioners will ever pray. Dated this 23 day NAMES. Frank Sloan J. D. Galler J. D. Galler J. D. Galler J. D. Galler J. D. L. Lucler J. D. Lucler J. Luc	of Decenter 1,1909. NAMES.
And your petitioners will ever pray. Dated this 23 day NAMES. Frank Sloan J. D. Galler J. D. Galler J. D. Galler J. D. Galler J. D. L. Lucler J. D. Lucler J. Luc	of Decenter 1,1909. NAMES.
And your petitioners will ever pray. Dated this 23 day NAMES. Frank Sloan J. D. Galler J. D. Galler J. D. Galler J. D. Galler J. D. L. Lucler J. D. Lucler J. Luc	of Decenter 1,1909. NAMES.

E				
I	ROAD	NOTIC	E.	
	· · · · · · · · · · · · · · · · · · ·			//
TO ALL PERSONS WHOM	IT MAY CONCERN	V:		1.4
Notice is hereby given that	a petition will be prese	ented to the County Co	ourt of the State of Ore	gon, for Umatilla
County, by the Undersigned who a	Demand of the state of the state of		And the street of the street	or districts of the
hereinafter described route for a Co	1 red	4.		, of said
County Court, to-wil: On the	day of			
out, locate and establish a County of Boginning				
at the Northeast				
Quarter of Section 29	2. HONE 1995 - 人名德格兰 1996			
ning thence Forth 480				
Section 20, Township				
section lines 24,440		orthwest corn	er of Section	5, in Town
ship 4 North, Range 2	39 .r; W W		Table 1	
	- Distriction			
\ \ \ \ \ \ \ \ \ \ \ \ \ \ \ \ \ \ \			4. 34.6	
				15.40
	1 1 -60	*		14,000
	A STATE OF THE STA			
			3	
				3. 1. 1. 1. 1. 1. 1. 1. 1. 1. 1. 1. 1. 1.
	•			
7				
		1		
Said road to be 60	feet wide.			
Dated this 232	day of	Occumber	1907.	
			NAME	
N. ALANCE	The second second second	4511	NAME.	
NAME.			1 white	1 10
Frank Sloan		0	1.	
Frank Slow		J. W.	Mender	shall
Frank Stone J Pelmede	1/2	1.00	Mender	shall
Frank Stranger & Police & A.		J. W.	Mender Fenisi	shall n
Jank Slow J. Delmede Janears JEH Brown	<u>e</u>	J. W.	Merader Lucies Exics	nhall
John Brown January Brands	e de la companya del companya de la companya del companya de la co	1. W. J. & Wa	Menden Servisi Eccues	n

REPORT OF BOARD OF COUNTY ROAD VIEWERS.

In the Matter of Viewing, surveying and laying out county road No. 679

To the Honorable County Court of the State & Oregon for Umatilla county.

To the Honorable County Court of the State & Oregon for Umatilla county.

We, the undersigned Board of county road viewers, heretofore instructed to view, survey and locate Road No. 6/9 submit the following report:

Pursuath to an order of the Honorable county sourt we met at the beginning of said road on the 26th day of February 1910. We called to our aid. W J Stockman, chainman, Sam Williams, chainman; scott Brown, flagman, J H Salink, marker, who were by the surveyor each duly sworn. We viewed, surveyed and located said Road no. 679 as specified in our order. We find said route practicable and would most respectfully recommend the same be established and declared a public highway of Umatilla county, Oregon. The cost of con struction will be the damages to be sustained by property owners by reason of the establishment of said will be nothing.

John W Kimbrell, W J Stockman D F Lavender Board of county road viewers of Umatilla county, State of Oregon Filed March 3, 1910

Filed March 3, 1910 Frank Saling, Clerk

Sec 1, 29 & 30

survey, sur-

y the lealared

30 ts and es, set

th of

the

ice in surveyor allowed

s square round post rked 1 M 1, thence ng 30 feet 80 00 3 M

e east long marked surveyed

FIELD NOTES OF ROAD No. 680

Commencing at the NE corner of the SE4 of Se4 of sec 29 T 4 N R 29 E W M, set post 4 inch square 4 feet long 30 feet east of initial point marked R 680 dut pits and raised mound 4' wide at base 18 inch high. Thence No. 38°30' E 80 00 1 mile set post 4 inch square 4 feet long 30 feet to right marked 1M dug pits and raised mound 4 feet base 18 inch high. thence N 38°30' E 47.36 chs A 1; thence north 32.64 chs 80 00 1 mile set post 4 inch square 4 feet long 30 feet to right marked 2 M dug pits and raised mound 4 feet wide at base 18 inch high; thence south 80 00 chs 3 mile, set post 4 inch square 4 feet long 30 feet to right marked 3 M dug pits and raised mound 4 feet base 18 inch high thence north 60.50 irrigation ditch E & W 4' wide, thence north 8000 4 miles set post 4 inch square 4 feet long 30 feet to right marked 4 M dug pits and raised mound 4 feet base 18 inch high thence north 240 course to sec sec 4-5-8 & 9, 28 00 to government feed canal N 80° E set post 4 inch square 4 feet long marked R T 680 dug pits and raised mound 4 ft wide at base 18 inch high. base 18 inch high.

I hereby certify that the foregoing field notes of Road No. 680 are correct.

John W Kimbrell, county surveyor of Umatilla county, Oregon.

REPORT OF BOARD OF COUNTY ROAD VIEWERS.

In the MAtter of Viewing, surveying andlaying out county road. No. 680

To the Honorable county court of the State of oregon for Umatilla county.

We, the undersigned board of county road viewers, heretorore instructed to view, survey and locate Road No. 680 submit the following report:

Pursuant to an order of the honorable county court we met at commencementof said road on he 26 day of February 1910, we called to our aid: W J Stockman, chainman; Sam Williams chainman; Scott aBrown, flagman, J H Saling, marker who wereby the surveyor eash duly sworn. We viewed, surveyed and located said Road No. 680 as specified in our order. We find said route practicable and would most respectfully recommend the same be established and declared a publich highway of Umatilla county, Oregon. the cost of construction will be nothing. The damages to be sustained by property owners by reason of the establishment of said road will be nothing.

John W Kimbrell, W J Stockman, D F Lavender

Board of county road viewers of Umatilla county, Oregon

Filed March 3, 1910 Frank Saling, Clerk

FIELD NOTES OF ROAD No. 681

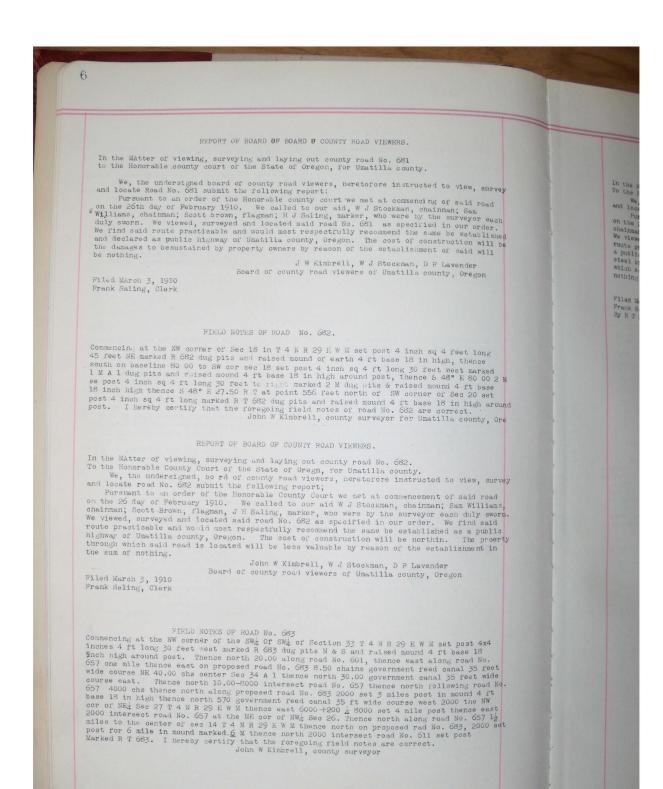
FIELD NOTES OF ROAD No. 681

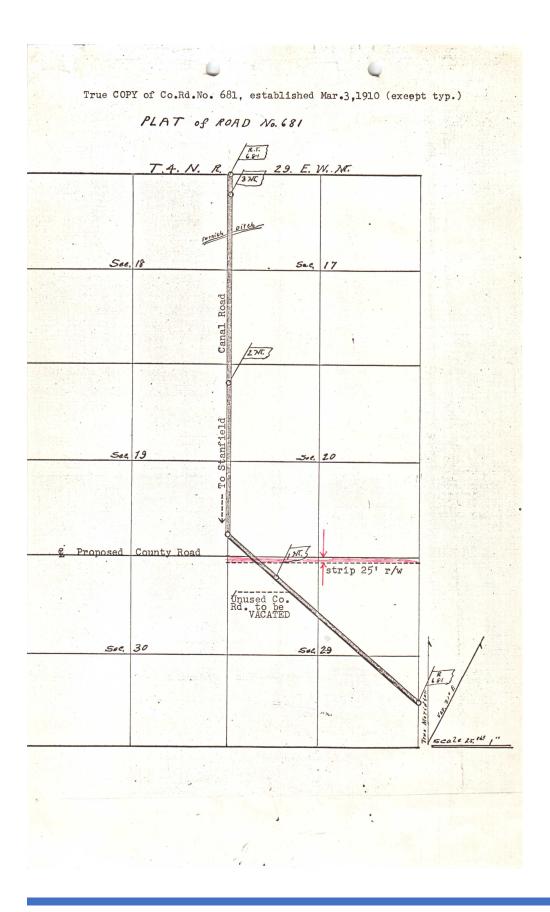
Commencing the NE corner of the SE 4 of Sec 29 T 4 N R 29 E W M set post 4x4
inch 4 ft longmarked R 681 in mound 4 ft base 18 inch nigh, thence N 45° W 80 00 set post
4x4 in 4 ft long marked L m in mound 4 ft base 18 inch nigh, thence N 45° W 26.06 chs A 1
thence north 53 94 8000 2 miles, set post in mound 4 ft base 18 in high marked "2 m
thence north 6000 /Furnish ditch 4 rt wide SW 80 00 3 miles set post 4x4 inches 4ft long in
mound 4 ft base 18 in high marked 3 M thence north 715 intersect commencement of Road No. 6
set post marked R T 681.

I hereby certify that the foregoing firled notes of Road No. 681 as surveyed by me
are correct.

are correct.

John W Kimbrell, county surveyor





437

IN THE COUNTY COURT OF THE STATE OF OREGON FOR UMATILLA COUNTY.

In the matter of opening County Road No 681, petitioned for by Frank Slaon et al Commencing at NE.cor SE; SE; Sec 29 Tp 4 N.R.29 E.W.M.

OPENING COUNTY ROAD NO 681.

Now on this day this matter coming on regularly to be heard upon the report of the Board of County Road Viewers heretofore instructed at the February 1910 term of this Court to view, survey, stake and report on said proposed road No 681, Commencing at NE corner of SET SET Sec 29 Tp 4 N.R. 29 E.W.M. and run thence North48 degrees west, 6,900 feet to a point on the west line of Section 20 Township 9 4 N.R. 29 E.W.M., thence north along the section; lines 24,440 feet 10 to the northwest corner of Section 5 said Tp and range, and to be 60 feet wide, as a County road for final hearing, the same having been 12 13 publicly read on two different days of the same term of Court to-wit; having been publicly read the first time on March 5xx 3rdm,1910 and publicly read the second time on March 4th 1910, and the said Board of County Road Viewers having reported favorably and recomended that 17 said road be established as a County road, and the plat and field notes 18 being on file and certified to by the surveyor appointed to survey 19 the same and the Court being satisfied that said road would be of sufficient public utility and their being no remonstrance or objections 20 on file against said report of against the petition filed herein, is 22 is THEREFORE HEREBY ORDERED that said report of the Board of County Road Viewers be approved and the plat and field noted be recorded 23 in the record of plats and field notes of Umatilla County and that 25 the Road Master be and he is hereby ordered to open said road for public use. 26 27

Dated this 4th day of March,1910.

County Judge
County Com

31

28

29 30

ROAD REPORT 11

County Com,

Property Owners Adjacent to Proposed Legalization

4N29290000200

Windy River, 1000 S Hwy 395 STE A #423, Hermiston, OR 97838

4N29290000100

Loyalta, Inc. C/O Sandy Burley-Treasurer, 11201 S Parkland Ct., Oregon City, OR 97045

4N29300000100

Southgate, LLC., P.O. Box 585, Port Townsend, WA 98368

4N29300000200

Koester Steven R (EST) & Koester Cari L, 1980 NW 11th Street, Hermiston, OR 97838

4N29000001700

Windy River, 1000 S Hwy 395 STE A #423, Hermiston, OR 97838

4N29190000100


Windblown Ranch, Inc., 32327 Oregon Trail Road, Echo, OR 97826

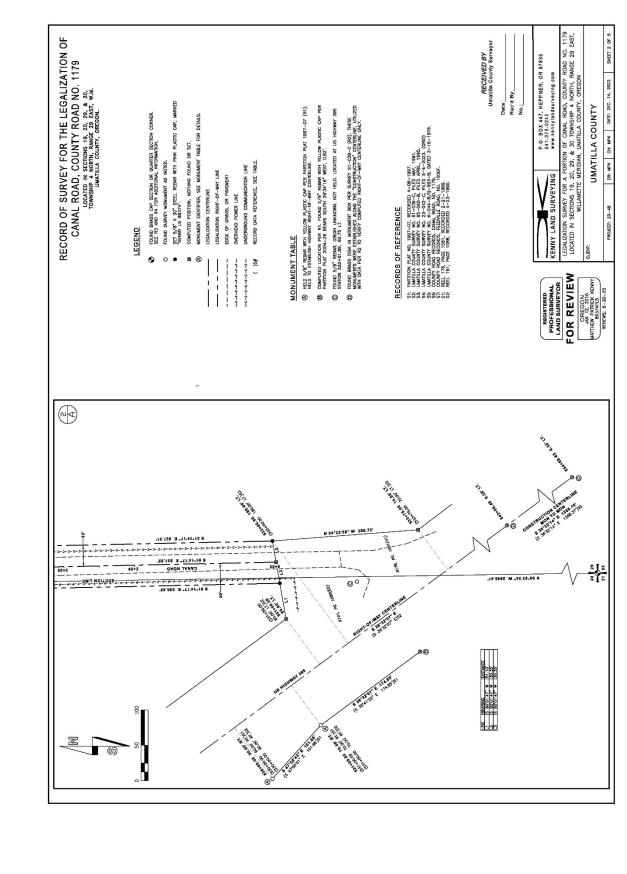
4N29000001600


Windblown Solar, LLC., 32327 Oregon Trail Road, Echo, OR 97826


Canal Road Utility Contacts (as listed on utility locate request 23334866)


Charter Communications	800-778-9140
Cascade Natural Gas – Pendleton	541-278-0231
Transcanada GTN System	509-547-8161
Level 3 Now Lumen	577-366-8344
Pacific Power	425-392-6412
CTLQL – Century Link	800-778-9140
City of Stanfield	541-449-3831
Windwave Communications	541-561-3862











THE BOARD OF COMMISSIONERS OF UMATILLA COUNTY

STATE OF OREGON

In the Matter of Legalization)	
of a Portion of Canal Road,)	Order No. RD2024-03
County Road No. 1179)	

WHEREAS in accordance with ORS 368.201 to 368.221, the Umatilla County Board of Commissioners may initiate proceedings to legalize a county road that has been used and traveled by the public for ten years or more,

WHEREAS the Board of Commissioners adopted Order No. RD2024-01 setting a hearing on the legalization of a portion of Canal Road, County Road No. 1179, located in Sections 19, 20, 29 and 30, Township 4 North, Range 29 E.W.M.;

WHEREAS a public hearing was set for February 21, 2024, to consider the legalization of the road, and notice of the hearing was posted on January 18, 2024 in three public places, and all owners of abutting property affected by the legalization procedure were mailed copies of the notice of the hearing;

WHEREAS the Board of Commissioners held a public hearing on February 21, 2024, and found that it would be in the public interest to legalize the road.

NOW THEREFORE IT IS ORDERED that the location of Canal Road, County Road No. 1179, is legalized as follows:

A 60.00-foot-wide strip, being 30.00 feet on each side of the centerline thereof, for public road and utility purposes over that portion of Canal Road, County Road No. 1179, located in Sections 19, 20, 29, and 30, Township 4 North, Range 29 East, Willamette Meridian, Umatilla County, Oregon, being further described as follows:

Beginning at a brass cap marking the Southeast Corner of said Section 30 (from which a brass cap marking the Quarter Corner common to said Sections 29 and 30 bears North 00°52'24" West, 2640.47 feet); thence North 00°52'24" West, along the east line of said Section 30 for a distance of 1162.84 feet to the northerly boundary of that real property described under Reel 191, Page 1088, and Reel 176, Page 1581, Office of County Records, Umatilla County, Oregon; thence North 80°01'47" East,

along the northerly boundary of said Reel 191, Page 1088, and Reel 176, Page 1581 for a distance of 22.67 feet to the TRUE POINT OF BEGINNING of the centerline to be described, said point being located at Canal Road Station 0+00.00, B.O.P. (Beginning of Project); thence leaving the northerly boundary of said Reel 191, Page 1088, and Reel 176, Page 1581, northerly along the centerline of Canal Road the following courses and distances:

Thence North 01°14'17" West, 931.82 feet to Canal Road 9+31.82, P.C.; thence northerly Station along 11,484.68-foot radius curve to the left, through a central angle of 00°33'30", for an arc length of 111.89 feet (the long chord of which bears North 01°31'02" West, 111.89 feet) to Canal Road Station 10+43.71, P.T.; thence North 01°47'47" West, 387.48 feet to Canal Road Station 14+31.19, P.C.; thence northerly along a 17,291.90-foot radius curve to the right, through a central angle of 00°36'22", for an arc length of 182.92 feet (the long chord of which bears North 01°29'36" West, 182.92 feet) to Canal Road Station 16+14.11, P.T.; thence North 01°11'25" West, 2020.68 feet to Canal Road Station 36+34.79, P.C.; thence northerly along a 152,966.86-foot radius curve to the right, through a central angle of 00°23'41", for an arc length of 1053.49 feet (the long chord of which bears North 00°59'35" West, 1053.49 feet) to Canal Road Station 46+88.28, P.T.; thence North 00°47'44" West, 2075.92 feet to Canal Road Station 67+64.20, E.O.P. (End of Project) and the end of this centerline description, said point bears South 89°12'16" West, 4.78 feet from a brass cap marking the Quarter Corner common to said Sections 19 and 20.

The right-of-way margins shall be extended or shortened to begin on the northerly boundary of said Reel 191, Page 1088, and Reel 176, Page 1581, and terminate 30.00 feet distant and at right angles to said Canal Road Station 67+64.22, E.O.P. (End of Project). This description has been prepared with reference to the Legalization Survey for Canal Road, County Road No. 1179 as recorded with the Umatilla County Surveyor's Office.

DATED this 21st day of February, 20	24.
UMATILLA COUNTY BOARD OF COMMISSIONERS	
John M. Shafer, Chair	
Celinda A. Timmons, Commissioner	
Daniel N. Dorran, Commissioner	
ATTEST:	
OFFICE OF COUNTY RECORDS	
Records Officer	