

# FINAL PLAT DESERT SKY ESTATES PHASE 4

A REPLAT OF LOT 31 OF DESERT SKY ESTATES PHASE 3 ACCORDING TO THE OFFICIAL PLAT THEREOF RECORDED IN BOOK 15 AT PAGE 74 OF TOWN PLATS OF UMATILLA COUNTY, OREGON. LOCATED IN THE SOUTHWEST QUARTER OF THE NORTHEAST QUARTER AND THE EAST HALF OF THE NORTHEAST QUARTER OF SECTION 15, TOWNSHIP 4 NORTH, RANGE 28, EAST OF THE WILLAMETTE MERIDIAN, UMATILLA COUNTY, OREGON.

## <u>APPROVALS</u>

CITY OF HERMISTON PLANNING COMMISSION & CITY COUNCIL

THIS IS TO CERTIFY THAT THIS PLAT HAS BEEN APPROVED BY THIS PLANNING COMMISSION AND THIS CITY COUNCIL WHO HAVE REVIEWED IT THOROUGHLY AND ACKNOWLEDGE THAT IT MEETS ALL THE REQUIREMENTS OF THE SUBDIVISION ORDINANCES AS ESTABLISHED BY THE CITY OF HERMISTON, OREGON AND IS NOW READY FOR FILING IN THE "RECORD OF TOWN PLATS" OF THE COUNTY OF UMATILLA STATE OF OREGON.

HERMISTON - CITY COUNCIL

#### UMATILLA COUNTY SURVEYOR

THIS IS TO CERTIFY THAT I HAVE REVIEWED THIS PLAT OF "DESERT SKY ESTATES PHASE 4" AND I HEREBY ACKNOWLEDGE THAT IT COMPLIES WITH THE STANDARDS SET FORTH IN ORS CHAPTER 92 AND I THEREFORE APPROVE THIS PLAT TO BE ACCEPTABLE FOR FILING IN THE "RECORD OF TOWN PLATS" OF THE COUNTY OF UMATILLA, STATE OF OREGON.

THIS 29 DAY OF May, 2015 WAND IT KNOW UMATILLA COUNTY SURVEYOR

#### UMATILLA COUNTY COMMISSIONERS

THIS IS TO CERTIFY THAT WE HAVE REVIEWED THIS PLAT OF "DESERT SKY ESTATES PHASE 4" AND IT IS HEREBY APPROVED FOR FILING IN THE "RECORD OF TOWN PLATS" OF THE COUNTY OF UMATILLA, STATE OF OREGON.

**CHAIRMAN** COMMISSIONER

# UMATILLA COUNTY ASSESSOR & TAX COLLECTOR

THIS IS TO CERTIFY THAT WE HAVE REVIEWED THIS PLAT OF "DESERT SKY ESTATES PHASE 4" AND HAVE FOUND THAT ALL TAXES AND LIENS HAVE BEEN PAID ON THE LANDS PORTRAYED IN THIS PLAT AND WE HEREBY APPROVE THIS PLAT TO BE FILED IN THE OFFICE OF THE COUNTY RECORDS.

THIS 27 DAY OF MU 2015 BY: UMATILLA COUNTY ASSESSOR


#### HERMISTON IRRIGATION DISTRICT

THIS IS TO CERTIFY THAT WE HAVE REVIEWED THIS PLAT OF "DESERT SKY ESTATES PHASE 4" AND HEREBY APPROVE THE SAME FOR FILING IN THE "RECORDS OF TOWN PLATS" OF THE COUNTY OF UMATILLA,

# **DEDICATION**

KNOW ALL MEN BY THESE PRESENTS. THAT PAUL BURNS A REPRESENTATIVE OF BURNS PROPERTIES, L.L.C., AN OREGON LIMITED LIABILITY CORPORATION, OWNER, OF THE LANDS DESCRIBED IN THE SURVEYOR'S CERTIFICATE AND AS SHOWN ON THE ANNEXED MAP, AND HAVE CAUSED THE SAME TO BE SURVEYED AND PLATTED INTO LOTS AS SHOWN OR NOTED ON THE PLAT AND TO BE HEREBY DEDICATED AS "DESERT SKY ESTATES PHASE 4". WE HEREBY DEDICATE ALL STREETS AND EASEMENTS TO THE PUBLIC FOR PUBLIC USE FOREVER.

PAUL BURNS, REPRESENTATIVE OF BURNS PROPERTIES, L.L.C.



### **ACKNOWLEDGMENT**

STATE OF Oregon SS

REPRESENTATIVE OF BURNS PROPERTIES, L.L.C. AND DOES HEREBY ACKNOWLEDGED THE FOREGOING SUBDIVISION AND DEDICATION OF LAND TO BE A FREE AND VOLUNTARY ACT AND DEED.

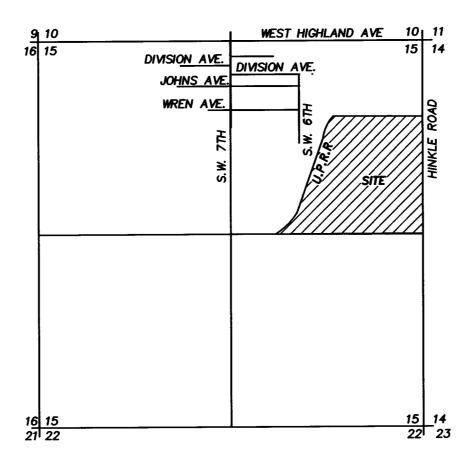
WITNESS MY HAND AND OFFICIAL SEAL THIS 18 DAY OF May , 2015.

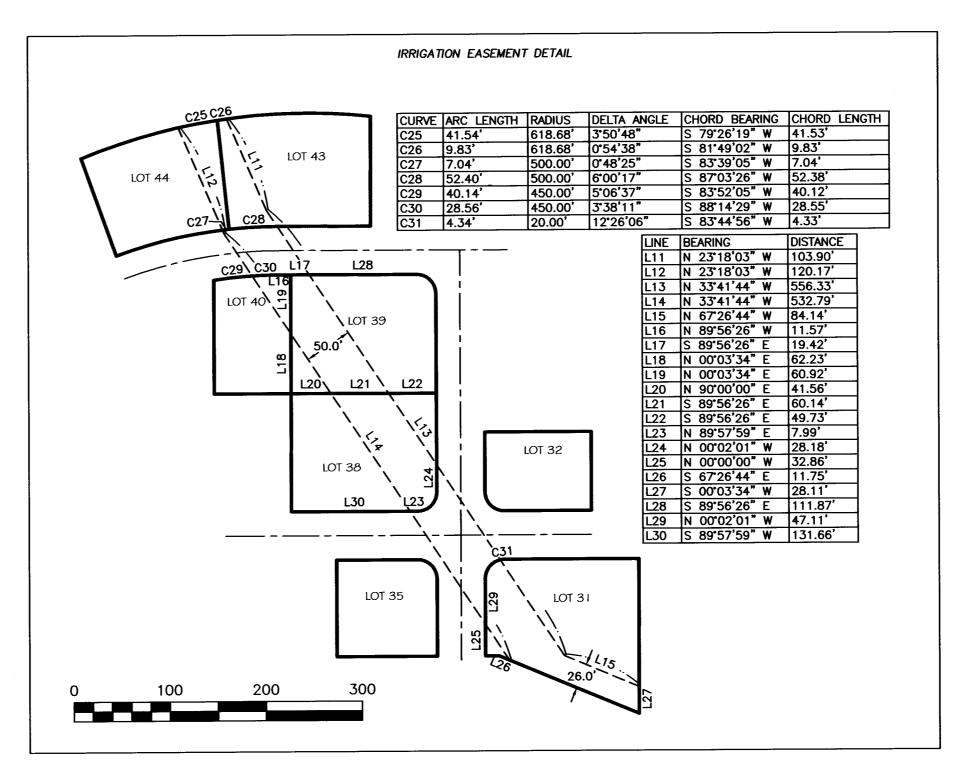
MY COMMISSION EXPIRES \_5/22/17\_\_\_\_

NOTARY PUBLIC FOR THE STATE OF Oregon

RESIDING IN Hermiston

#### VICINITY MAP NO SCALE





REGISTERED **PROFESSIONAL** LAND SURVEYOR

sour / OREGON JUNE 30, 1997 GREG E. FLOWERS

RENEWS 12/31/15

# RECEIVED BY

**Umatilla County Surveyor** Date: 642015 Rec'd By: Ghensley No.: 15-048-B

STATE OF OREGON, COUNTY OF UMATILLA I certify that this instrument was received and recorded

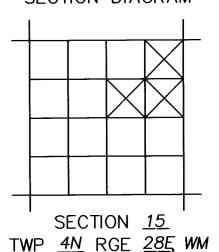
ON June 1, 2015 at 10:21 o'clock Am., in the record of PLATS of said County. Slide PAGE BOOK 11

# OFFICE OF COUNTY RECORDS

By: ...Steve Churchill...Records Officer

No. 2015-6300159 Fees \$ 78.00

SECTION DIAGRAM



I HEREBY CERTIFY THAT THIS IS A TRUE AND EXACT COPY OF THE ORIGINAL.

engineers | landscape architects | planners | surveyors

5 North Colville Street Walla Walla, WA 99362 509/956-3026 306/695-3488 509/547-5129 fax

Internet: www.hdjdesigngroup.com

_					
	CLIENT: PAUL BURNS		PROJECT NO.: 3892		
	SURVEYOR: GREG E. FLOWERS		DATE: 12-4-2014		
	CALC BY: GEF	DRAWN BY: GEF		SCALE:	1" = 100
	SECTION:	TOWNSHIP:	NORTH	RANGE:	EAST

SHEET 1 OF 1

COUNTY: