UMATILLA COUNTY PUBLIC WORKS DEPARTMENT

LEGALIZATION OF A PORTION OF EAST HIGHLAND EXTENSION AND VACATION OF DEEDED RIGHT OF WAY NO LONGER NEEDED FOR ROAD PURPOSES

COUNTY ROAD NO. 1198

ROAD REPORT 9/17/2014

TABLE OF CONTENTS

DESCRIPTION	PAGE NO.
REPORT	1,2
VICINITY MAP	3
OLD ROAD 679 PETITION, VIEWERS REPORT, FIELD NOTES, PLAT, FINAL ORDER	4-8
JOHN WALCHLI/UMATILLA COUNTY AGREEMENT	9
DEED – H. T. BURNS TO UMATILLA COUNTY	10-12
DEED – WALCHLI TO UMATILLA COUNTY	13-16
DEEDS – WINDBLOWN RANCH TO UMATILLA COUNTY	17-24
1997 ACCEPTANCE ORDER	25,26
1997 LEGALIZATION ORDER	27,28
AERIAL VIEW	29
1995 REMONUMENTATION SURVEY	30
2011 EDWARDS SURVEY FOR H. T. BURNS	31
PARTITION PLAT 2011-07 FOR H. T. BURNS	32
2013 REMONUMENTATION SURVEY	33
2011 LEGALIZATION SURVEY	34-39
2011 EASEMENT – WINDBLOWN RANCH TO H. T. BURNS	40-44
GROUND VIEW PHOTOS	45-49

HISTORY

The portion of East Highland Extension (County Road No. 1198) that was surveyed in anticipation of this legalization is located approximately 3 % miles northeast of the City of Stanfield. It begins at South Edwards Road and runs east for 2 % miles to North Loop Road.

The east ½ mile of the road was originally established in 1910 as Road No. 679 at a width of 60 feet centered along the section line. The only portion that was actually constructed prior to the early 1990's was between the Stanfield Furnish Ditch and North Loop Road.

In 1991 John Walchli and Umatilla County entered into an agreement where the County would construct the base and Walchli would provide and haul the gravel in order to construct the 2+ miles of the road between South Edwards Road and the Furnish Ditch. The road was constructed shortly thereafter.

In the 1991 agreement, the road was referred to as a public road. Records research in 1995 resulted in no documents being found that made it a legal public road. Property owners on each side of the road between South Edwards Road and the beginning of Old Road 679 (the west 2 miles) were contacted and they agreed to deed the County the required right of way. The road was surveyed in 1996 and deeds were recorded in 1997. Because it appeared that the east ½ mile was not centered on the section line as established in 1910, it was surveyed in 1995 and legalized in 1997. At the time of the surveys, no section or ¼ corner monuments existed east of Latham Road and the section line location from a 1992 remonumentation survey (which turned out to be invalid) was used. Metes and bounds descriptions using the physical centerline of the road were used in deed descriptions and the description on the legalization order.

ISSUE

In 2011 Dennis Edwards surveyed the south line of Section 10 for H. T. Burns, Inc. in preparation for a land partition. Part of the survey involved setting the southeast corner of the section where it was discovered that there was a 10-foot +/- gap between the north right of way line of the road and the section line at that point. The gap is in Section 15 and is owned by Windblown Ranch, who granted H. T. Burns a temporary easement to cross the property so that the land partition could be completed. The Public Works Department was contacted and it was decided that the best way to remedy the problem was to complete another legalization and move the road right of way north to the section line where required, thus eliminating the access problems. The road was surveyed and monumented in 2011, when it was discovered that there were similar gaps to the west and east of the Burns property.

IMPACTS TO UTILITIES AND PROPERTY OWNERS

Not legalizing the road would have negative effects on the landowners north of the road by creating future access problems. No negative impacts to utilities due to legalizing the road are anticipated, as power (UECA) poles will still be within the road right of way.

STATUTES

ORS 368.201(2)(b) provides a basis for a county governing body to initiate legalization due to a defective survey of the road or adjacent property.

RECOMMENDATION

The Public Works Department recommends that the road be legalized at a width of 60 feet and in the location shown on the road survey and described in the final order.

VACATION OF DEEDED RIGHT OF WAY

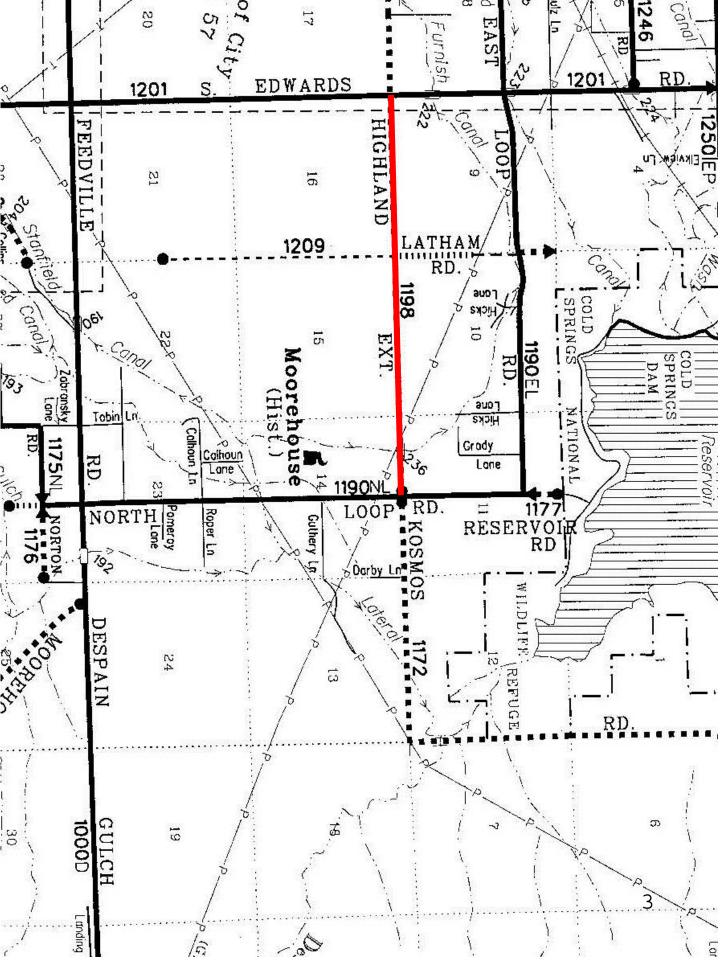
All of the property proposed to be vacated was deeded to the County by Windblown Ranch and is located in Sections 15 and 16, Township 4 North, Range 29 E.W.M. It lies south of a long-standing fence and has never been used for road purposes. Vacating the deeded property and returning it to its original owner would benefit the public by adding approximately 1 acre to the tax rolls.

STATUTES

ORS 368.366(2) allows a county governing body to determine the vesting of property vacated under ORS 368.326 to ORS 368.366 in the order that vacates the property.

RECOMMENDATION

The Public Works Department recommends that the deeded right of way, no longer needed for road purposes, be vacated and returned to the original owner as described in the final order.



To the Honorable County Court of the State of Oregon, for Umatilla County.

WE THE UNDERSIGNED, your petitioners, who are freeholders of said Umatilla County, Oregon, and who reside in the road district, or districts where said road is to be laid out, respectfully petition your honorable body to cause to be laid out, located, and established a County Road in said County and State, commencing, running and terminating as follows, to-wit: Commencing at the Northeast corner of the Southeast Quarter of Section 21, Township 4 North, Range 29 E. W. M., running thence North 45° East 7,300 feet through cections 22 and 15, in said Township and Range, to the Northwest corner of the Southwest Quarter of Section 14, in Township 4 North, Range 29 E. W. M., thence North 2640 feet to the Southwest corner of Section 11, said Township and Range; thence East 10,560 feet to the Northeast corner of Section 13, in said Township and Range. Said road to be 60 feet wide. And your petitioners will ever pray. NAMES. NAMES. Frank Sloan

FIELD NOTES OF ROAD No. 293 to VACATE.

Commencin at the S E corner of the SW4 or section 1 in township 3 North of Range 29 east, thence north through the center of sec 1 80 40 chains to the NE corner of the NW4 of Sec 1 thence east on township line 40.60 to the corner to township s 3 and 4 north ranges 29 & 30 E W M thence east along the tp line 43.50 to county road nW & SE at point 2.70 chs west of the NE corner of the NW4 of Sec 6 T 3 N R 30 E W M

I hereby certify that the foregoing field notes of Road No. 293 to vacate are correct as surveyed by me on the 25th day of Feb 1910

John W. Kimbrell, county surveyor of Umatilla county Oregon

REPORT OF BOARD OF COUNTY ROD VIEWSERS.

In the MAtter of vieweing, surveying and laying out to vacate county road No. 293. To the Honorable county court of the state of Oregon for Umatilla county.

We, the undersigned board of county road viewers, heretofore instructed to view, survey,

and vacate Road No. 293 submit the following report:

Pursuant to an order of the Honorable county court we met at the office of county surveyor in Pendleton, the 25 day of February 1910. We called to our aid W J Stockman, chainman; Scott Brown, chainman; J H Saling, flagman Dave Lavender, marker who were by the surveyor each duly sworn. We viewed, surveyed and vacated said Road No. 293 as specified in our order. We find said route unnecessary for the use of the public highway and would most respectfully recommend the petition to vacate be allowed and that the same be declared vacated and abandoned as a public highway of Umatilla county, Oregon.

John W Kimbrell, D. F. Lavender, W J Stockman, board of county road viewers.

Filed March 3, 1910. Frank Saling, Clerk, by R. T. Brown, Deputy

FIELD NOTES OF ROAD No. 678

Commencing at a point 6.70 chains south of the NE corner of the NW $_{\pm}$ of Sec 6 T 3 N R 30 E W M sdt pest 4x4 inches 4 feet long 30' north of initial point marked R 678 dug pits and raised mound of earth around post. Thence south 1.50 chs dist A 1, thence S 56° 30' W 2.67 chs, 4.17 A 2, thence S 25°30' E 5.14, 9.31 A 3; thence south 70.69, 80.00 1 miles, set post 4x4 inches 4 feet long marked 1 M dug pits and raised mount of earth around post; thence south 74.50 to the SE corner of the SW4 of sec 7 T 3 N R 30 E W M post 30' south of terminus, marked R T 678, dug pits and raised mound of earth around post.

I hereby certify that the above field notes or Road No. 678 as surveyed by me on the

25 day of Feb 1910 are correct.

John W. Kimbrell, county surveyor of Umatilla county, Oregon

REPORT OF BOARD OF COUNTY ROAD VIEWERS.

In the Matter of viewing, surveying and laying out county road No. 678. To the Honorable county court of the state of Oregon, for Umatilla county.

We, the undersigned board of county read viewers, heretofore instructed to view, survey

and locate Road No. 678 submit the following report:

Purusant to an order of the Honorable county court we met at county surveyor office in Pendleton on the 25 day of February 1910. We called to our aid W J Stockman, chainman; Scott Brown, chainman; J K Saling, flagman and Dave Lavender, marker, who were by the surveyor each duly sworn. We viewed, surveyed nd located said road No. 678 as specified in our order. We find said route practicable and would most respectfully recmommend the petition be allowed and the same be established and declared a public high ay of Umatilla county, Oregn. The cost of construction to place said road in condition for public rravle will be about \$100.00 the damages to be sustained by property owners by reason of the establishement of said road! will be nothing.

John W Kimbrell, D F Lavender, W J Stockman
Board of county road viewers of Umatilla county, State of Oregon.

Filed March 3, 1910 Frank Saling, Clerk by R T Brown, Deputy

FIELD NOTES OF ROAD No. 679

Commencing at the NE corner of the SE4 of Sec 21 T 4 N R 29 E W M set post 4x4 inches square 4 feet long 30 feet east marked R 679 dug pits and raised mound 4' base 18 in high around post thence N 45° E 30 00 1 mile set post 4 inches square 4 feet long 30 feet to right marked 1 M dug pits and r ised mound 4 feet base 18 inch high. thence N 45° E 30.60 shs dist A 1, thence north 40.00 70.60 A 2, thence east 9.40 80 00 2 M set post 4 inch quares 4 feet long 30 feet east marked 2 M dug pits & raised mound 4' base 18 inch high, thence 775 ditch, east 80 00 3 M set post to right marked 3M dug pits and raised mound 4 feet base 18 inch high thence east 70 00 R T at the NE corner of Sec 13 T 4 N R 29 E W M set post 4 inch square 4 feet long marked 70 00 R T at the NE corner of Sec 13 T 4 N R 29 E W M set post 4 inch square 4 feet long marked R T 579 dug pits and raised mound 4 feet base 18 inch high around post.

I hereby certify that the foregoing fieled notes are correct of Road No. 679 as surveyed

John W Kimbrell, county surveyor for Umatilla county, Oregon.

We

4x

REPORT OF BOARD OF COUNTY ROAD VIEWERS.

In the MAtter of Viewing, surveying and laying out county road No. 679

To the Honorable County Court of the State f Oregon for Umatilla county.

We, the undersigned Board of county road viewers, heretofore instructed to view, survey and locate Road No. 679 submit the following report:

Pursuath to an order of the Honorable county court we met at the beginning of said road on the 26th day of February 1910. We called to our aid. W J Stockman, chairman, Sam Williams, chainman; scott Brown, flagman, J H Saling, marker, who were by the surveyor each duly sworn. We viewed, surveyed and located said Road no. 679 as specified in our order. We find said route practicable and would most respectfully recommend the same be established and declared a public highway of Umatilla county, Oregon. The cost of con struction will be the damages to be sustained by property owners by reason of the establishment of said will be nothing.

John W Kimbrell, W J Stockman D F Lavender

State of Orei

Board of county road viewers of Umatilla county, State of Oregon

Filed March 3, 1910 Frank Saling, Clerk

FIELD NOTES OF ROAD No. 680

Commencing at the NE corner of the SE_4 of SE_4 of sec 29 T 4 N R 29 E W M, set post 4 inch square 4 feet long 30 feet east of initial point marked R 680 dut pits and raised mound 4' wide at base 18 inch high. Thence No. 38°30' E 80 00 1 mile set post 4 inch square 4 feet long 30 feet to right marked 1M dug pits and raised mound 4 feet base 18 inch high. thence N 38°30' E 47.36 chs A 1; thence north 32.64 chs 80 00 l mile set post 4 inch square 4 feet long 30 feet to right marked 2 M dug pits and raised mound 4 feet wide at base 18 inch high; thence south 80 00 chs 3 mile, set post 4 inch square 4 feet long 30 feet to right marked 3 M dug pits and raised mound 4 feet base 18 inch high thence north 60.50 irrigation ditch E & W 4 ' wide, thence north 8000 4 miles set post 4 inch square 4 feet long 30 feet to right marked 4 M dug pits and raised mound 4 feet base 18 inch high thence north 240 course to sec sec 4-5-8 & 9, 28 00 to government feed canal N 80° E set post 4 inch square 4 feet long marked R T 680 dug pits and raised mound 4 ft wide at base 18 inch high.

I hereby certify that the foregoing field notes of Road No. 680 are correct. John W Kimbrell, county surveyor of Umatilla county, Oregon.

REPORT OF BOARD OF COUNTY ROAD VIEWERS.

In the MAtter of Viewing, surveying andlaying out county road. No. 680 To the Honorable county court of the State of oregon for Umatilla county.

We, the undersigned board of county road viewers, heretofore instructed to view, survey

and locate Road No. 680 submit the following report:

Pursuant to an order of the honorable county court we met at commencementof said road he 26 day of February 1910, we called to our aid: W J Stockman, chainman; Sam Williams chainman; Scott aBrown, flagman, J H Saling, marker sho wereby the surveyor each duly sworn. We viewed, surveyed and located said Road No. 680 as specified in our order. We find said route practicable and would most respectfully recommend the same be established and declared a publich highway of Umatilla county, Oregon. the cost or construction will be nothing. The damages to be sustained by property owners by reason of the establishment of said road will be nothing.

John W Kimbrell, W J Stockman, D F Lavender Board of county road viewers of Umatilla county, Oregon

Filed March 3, 1910 Frank Saling, Clerk

FIELD NOTES OF ROAD No. 681

Commencing at the NE corner of the SE $\frac{1}{4}$ of SE $\frac{1}{4}$ of Sec 29 T 4 N R 29 E W M set post 4x4 inch 4 ft longmarked R 681 in mound 4 ft base 18 inch high, thence N 48° W 80 00 set post 4x4 in 4 ft long marked L m in mound 4 ft base 18 inch high, thence N 48° W 26.06 chs A 1 thence north 53 94 8000 2 miles, set post in mound 4 ft base 18 in high marked " 2 m thence north 6000 /Furnish ditch 4 ft wide SW 80 00 3 miles set post 4x4 inches 4ft long in mound 4 ft base 18 in high marked 3 M thence north 715 intersect commencement of Road No. 6 set post marked R T 681 .

I hereby certify that the foregoing firled notes of Road No. 681 as surveyed by me are correct.

John W Kimbrell, county surveyor

square round post rked 1 M 1, thence ng 30 feet 80 00 3 M e east long marked

surveyed

9 east,

29 & 30

west

orrect

Oregon

survey.

sur-

v the fied eclared

ts and

es, set

th of

the Oregon

survey

ice in an;

surveyor

ur order.

allowed

The

\$100.00

6

(25) (25)	A LIM.	See, 15		Sec. 10	
		Farnis, See	Dires 22 W.	Sec. 11	1 LN 1 03 Kodel
		Sec 1	(3ME)	Sec	110.617, 1.7.11. 12.23. C.
		18	(A. T.)	12	

438

IN THE COUNTY COURT OF THE STATE OF OREGON FOR UMATILLA COUNTY.

In the matter of opening County Road No 679, Commen- of ing at NE corner SE Sec 210 Tp 4 N.R.29 E.W.M.

3

5

6

8

10

11

12

13

14

15

16

17

18

19

20

21

22

23

24

25

26

OPENING COUNTY ROAD NO 679.

Now on this day this matter coming on regularly to be heard upon the report of the Board of County Road Viewers, heretofore instructed at the February term 1910 of this Court to view survey, stake and report on said proposed road No 679. COMMENCING at the Northeast corner of the SE4 of Section 21 Tp 4 N.R. 29 E.W.M. run thence North 45 degrees East 7,300 feet through section 22 and 15 in said Tp & Range to the NW corner of the SW1 of Section 14 in Tp 4 N.R. 29 E.W.M.; thence north 2640 feet to the SW corner of Section 11 said Tp and Range; thence east 10,560 feet to the northeast corner of section 13 said Tp & Range, and to be 60 feet wide as a County Road for final hearing, the same having been publicly read on two different days of the same term of Court, to-wit; having been publicly regad the first time on March 3rd,1910 and publicly read the second time on March 4th 1910, and the said Board of County Road Viewers having reported faworably and recomendedmethat said road be established as a County road, and the plat and field noted being on file and certified to by the surveyor appointed to survey the same, and their being no remonstrance or objections on file against said report or petition and the Court being satisfied that said road would be of sufficient public utility, it is, THEREFORE HEREBY ORDERED that said report of Board of Road Viewers be accepted and that the plat and fieldnotes be recorded in the record of plats and field notes of Umatilla County and that the Road Maxter of Umatilla County be and he is hereby ordered and instructed to open said road for public use.

27			
28	Dated this 4th day of March 1910.	County Judge	
29			
30		County Com,	
31		County Com,	
32			



MEMORANDUM OF UNDERSTANDING

WHEREAS, there is a two and one-quarter mile stretch of public road which is located between County Road #1198 and County Road #1212 on the section line between sections 9/16, 10/15, and the West 1/4 mile of 11/14, T4N, R29E., W.M.; and

WHEREAS, said public road section is not a County road accepted into the Umatilla County road maintenance system; and

WHEREAS, John Walchli owns property adjacent to said section of public road;

NOW, THEREFORE, IT IS MUTUALLY AGREED BETWEEN THE PARTIES SIGNING BELOW:

- 1. John Walchli will provide and haul the surface gravel required to improve said section of public road to the same standard as County Roads #1198 and #1212 at his own expense.
- 2. Umatilla County will construct the road base for said surface gravel, prepare the final road surface to County road standards, and thereafter accept said section of public road into the Umatilla County Road Maintenance system.
- 3. The parties mutually agree that Umatilla County will be held harmless from any claim, liability or damage to Walchli resulting from Walchli's own error, omission or act of negligence, and Walchli will be held harmless from any such claim or damage to Umatilla County resulting from the error, omission or negligence of Umatilla County.
- 4. Neither party will be deemed to be acting as the agent or employee of the other party either for purposes of this agreement or any other purpose.

DATED this4th day ofSeptemb	<u>er</u> , 1991.
John J. Walchli	UMATILLA COUNTY BOARD OF COMMISSIONERS See Jourge
John Walchli	Glenn Youngman, Chairperson
	William S. Hansell, Comr.
ATTEST: THOMAS L. GROAT, UMATILLA COUNTY CLER	Emile Holeman, Comr.
Jercia MCN Teach Deput	77

Thomas L. Groat, County Clerk Deputy

Se .

RECEIVED
FICE OF COUNTY RECORDS
UMATILLA COUNTY

96 FEB 12 A 10: 19



Page 1 of 3

BARGAIN AND SALE DEED

H. T. Burns, Inc., Grantor, conveys to Umatilla

County, a political subdivision of the State of Oregon, Grantee,

the following described real property for road right of way:

A parcel of land located in the South 1/2 of Section 10, Township 4 North, Range 29 East of the Willamette Meridian being more particularly described as follows:

Beginning at the brass-capped monument marking the corner common to sections 9, 10, 16, and 15, T. 4 North, Range 29 E.W.M.; thence N0°16'21"E, 6.30 feet along the west line of Section 10; thence N86°33'57"E, 55.53 feet; thence N89°41'52"E, 668.90 feet; thence N89°39'02"E, 627.24 feet; thence N89°38'23"E, 873.71 feet; thence N89°36'50"E, 848.48 feet; thence N89°33'28"E, 714.09 feet; thence N89°42'25"E, 715.06 feet; thence N89°32'57"E, 782.25 feet; thence N89°10'31"E, 12.02 feet to the east line of Section 10; thence southerly along the east line of said Section 10 19.45 feet to the south line of Section 10; thence S89°43'56"W, 5297.10 feet along the south line of Section 10 to the point of beginning. Said parcel contains 1.69 acres, more or less.

The true consideration for this conveyance is the mutual advantage of the parties. No cash is involved.

THIS INSTRUMENT WILL NOT ALLOW USE OF THE PROPERTY DESCRIBED IN THIS INSTRUMENT IN VIOLATION OF APPLICABLE LAND USE LAWS AND REGULATIONS. BEFORE SIGNING OR ACCEPTING THE INSTRUMENT, THE PERSON ACQUIRING FEE TITLE TO THE PROPERTY SHOULD CHECK WITH THE APPROPRIATE CITY OR PLANNING DEPARTMENT TO VERIFY APPROVED USES AND TO DETERMINE ANY LIMITS ON LAWSUITS AGAINST FARMING OR FOREST PRACTICES AS DEFINED IN ORS 30.930.

Page 2 - H. T. Burns, Inc. to Umatilla County

Dated this <u>21st</u> day of <u>June</u> , 19 95
P.O.A Howard T. Burn
H. T. Burns, Inc., Grantor
State of Oregon)
55
County ofUmatilla)
On this <u>21st</u> day of <u>June</u> , 19 95, before me personally appeared <u>Howard T. Burns</u> , personally known to me and/or whose identity was proved to me on the basis of satisfactory evidence to be the person whose name is subscribed to this instrument, and acknowledged that he/she executed it.
WITNESS my hand and official seal.
OFFICIAL SEAL CARRIE LINES NOTARY PUBLIC - OREGON COMMISSION NO. 043537 MY COMMISSION EXPIRES APR. 27, 1899 Notary Fublic
My Commission Expires: April 27, 1999

Page 3 - H. T. Burns, Inc., to Umatilla County

Accepted, by Umatilla County, a political subdivision of the State of Oregon, for the purpose stated in the grant.

		<i>~</i> ~.	
UMATILLA COUNTY BOARD OF COM	MISSIONERS	ATTEST:	MODITY RECESSOR
AMATILLA PARA			
Emile Hole Chairman	ETTO OF ASSOCIATION OF THE PARTY OF THE PART	Aecords	D V
Slam	OVARO		
Glenn Volingh			Read FOR OREGUNATION
	OF OREG	N. Report	•
William S. Hansell, Commissio	DUEL		
State of Oregon)			
County of Umatilla)			
On this \mathcal{A}^{PM} day of \mathcal{N}_{M}	Mulus	10 91	<i>Q</i> . before me
personally appeared (AP)	a Unina ma	nilla i	o txonall
identities were proved to	me on the	hasis of	and/or whose satisfactory
evidence to be the persons instrument, and acknowledged	whose names that they ex	are subscr ecuted it.	ibed to this
	LITAIMON	In an	
OFFICIAL SEAL	MILINESS WÀ	nand and of	ficial seal.
ECOCO A CELLAS MOTORI A PUBLIC-CATGON COMMISSION NO. 025101 MY COMMISSION REPRES JUNE 6, 1907	Makes	tary Fublic	<u> </u>
MA COMMERCIAN CAN MEDICINE O, 1807	i .	/ ;	(AGM
My Commission E	xpires:	une la	(44)



· Van

RECEIVED
FICE OF COUNTY RECORDS
UMATHLA COUNTY

96 FEB 12 A 10: 19

Page 1 of 4

BARGAIN AND SALE DEED

John and Marjorie Walchli, Grantors, convey to Umatilla County, a political subdivision of the State of Oregon, Grantee, the following described real property for road right of way:

PARCEL A

A parcel of land located in the Southwest 1/4 of Section 9, Township 4 North, Range 29 East of the Willamette Meridian being more particularly described as follows:

Commencing at the brass-capped monument marking the corner common to Sections 8, 9, 17, and 16, T. 4 North, Range 29 E.W.M.; thence N89°03'52"E, 30.01 feet to the intersection of the easterly right of way line of South Edwards Road and the south line of Section 9 and the true point of beginning of this description; thence N0°22'35"E, 15.56 feet; thence N89°54'08"E, 977.62 feet; thence N89°59'35"E, 77.48 feet to the south line of said Section 9; thence S89°03'52"W, 1055.34 feet to the point of beginning. Said parcel contains 0.19 acre, more or less.

PARCEL B

A parcel of land located in the Southeast 1/4 of Section 9, Township 4 North, Range 29 East of the Willamette Meridian being more particularly described as follows:

Commencing at the Southwest 1/4 of Section 9, T. 4 North, Range 29 E.W.M.; thence N89°03'52"E, 4599.78 feet along the south line of said Section 9 to the true point of beginning of this description; thence N88°29'27"E, 606.36 feet; thence N86°33'57"E, 23.02 feet to the east line of Section 9; thence S0°16'21"W, 6.30 feet along the east line of Section 9 to the south line of Section 9; thence S89°03'52"W, 629.22 feet along the south line of Section 9 to the point of beginning. Said parcel contains 0.05 acre, more or less.

The true consideration for this conveyance is the mutual advantage of the parties. No cash is involved.

THIS INSTRUMENT WILL NOT ALLOW USE OF THE PROPERTY DESCRIBED IN THIS INSTRUMENT IN VIOLATION OF APPLICABLE LAND USE LAWS AND REGULATIONS. BEFORE SIGNING OR ACCEPTING THE INSTRUMENT, THE PERSON ACQUIRING FEE TITLE TO THE PROPERTY SHOULD CHECK WITH THE APPROPRIATE CITY OR PLANNING DEPARTMENT TO VERIFY APPROVED USES AND TO DETERMINE ANY LIMITS ON LAWSUITS AGAINST FARMING OR FOREST PRACTICES AS DEFINED IN ORS 30.930.

Dated this 18 day of July, 1995
John & Walchli
John F. Walchli, Grantor
State of Oregon)
County of Umatila, 55
On this <u>ABFU</u> day of <u>July</u> , 1991, before me personally appeared <u>John JF. Walchi</u> , personally known to me and/or whose identity was proved to me on the basis of satisfactory evidence to be the person whose name is subscribed to this instrument, and acknowledged that he/she executed it.
WITNESS my hand and official seal.
Suring & Monnelly Notary Fublic
My Commission Expires: 11-16-96
OFFICIAL SEAL EUNICE E. DONNELLY NOTARY PUBLIC - OREGON COMMISSION NO.018199 MY COMMISSION EXPIRES NOV. 16, 1996

Page 2 - John & Marjorie Walchli to Umatilla County

Page 3 - John & Marjorie Walchli to Umatilla County

Dated this 28 day of July 1995
marjone Walchti
Marjorie Walchli, Grantor
State of Oregon)
County of <u>Umatilia</u> , ss
On this
WITNESS my hand and official seal.
Sunce & Donnelly Notary Rublic
My Commission Expires: 11-16-96
OFFICIAL SEAL EUNICE E. DONNELLY NOTARY PUBLIC - OREGON COMMISSION NO.018199 MY COMMISSION EXPIRES NOV. 16, 1996

Page 4 - John & Marjorie Walchli to Umatilla County

Accepted, by Umatilla County, a political subdivision of the State of Dregon, for the purpose stated in the grant.

UMATILLA COUNTY BOARD OF COMMISSIONERS ATTEST: OFFICE OF ICONTO RECORDS
Emiliary December BY: BY:
Glenn Youngh Commissioner
Glenn John Charles oner
William S. Hansell. Commissioner
State of Oregon)
County of Umatilla)
on this day of Yelluny . 1996 . before me personally appeared
identities were proved to me on the basis of satisfactory evidence to be the persons whose names are subscribed to this instrument. and acknowledged that they executed it.
WITNESS my hand and official seal.
OFFICIAL SEAL MARCIA WELLS MOTARY FUELD-ONEGON COMMISSION NO. 025101 MY COMMISSION EXPIRES JUNE 6, 1997 NOT AT Y FUEL 1
My Commission Expires: $-)w + \sqrt{99}$

RECEIVED

MAR 2 4 1997



BARGAIN AND SALE DEED

UMATILLA COUNTY RECORDS

1148

Windblown Ranch, Grantor, conveys to Umatilla County, a political subdivision of the State of Oregon, Grantee, the following described real property:

A parcel of land for road purposes located in the North ½ of Section 15, Township 4 North, Range 29 East of the Willamette Meridian and being more particularly described as follows:

Beginning at a brass-capped monument marking the corner common to Sections 9, 10, 16, and 15, T. 4 North, Range 29 E.W.M.; thence North 89 Degrees 43 Minutes 46 Seconds East, 5297.10 feet along the north line of Section 15 to the Northeast Corner of said Section 15; thence South 00 Degrees 18 Minutes 10 Seconds East, 40.55 feet along the east line of Section 15; thence South 89 Degrees 10 Minutes 31 Seconds West, 11.57 feet; thence South 89 Degrees 32 Minutes 57 Seconds West, 782.53 feet; thence South 89 Degrees 42 Minutes 25 Seconds West, 715.07 feet; thence South 89 Degrees 33 Minutes 28 Seconds West, 714.04 feet; thence South 89 Degrees 36 Minutes 50 Seconds West, 848.52 feet: thence South 89 Degrees 38 Minutes 23 Seconds West, 873,73 feet: thence South 89 Degrees 39 Minutes 02 Seconds West, 627.27 feet; thence South 89 Degrees 41 Minutes 52 Seconds West, 667.27 feet; thence South 86 Degrees 33 Minutes 57 Seconds West, 57.21 feet to the west line of Section 15; thence North 00 Degrees 16 Minutes 57 Seconds West, 53.02 feet along the west line of Section 15 to the Point of Beginning. Said parcel is located in Umatilla County and contains 5.60 acres, more or less.

The true consideration for this conveyance is the mutual advantage of the parties. No cash is involved.

THIS INSTRUMENT WILL NOT ALLOW USE OF THE PROPERTY DESCRIBED IN THIS INSTRUMENT IN VIOLATION OF APPLICABLE LAND USE LAWS AND REGULATIONS. BEFORE SIGNING OR ACCEPTING THE INSTRUMENT, THE PERSON ACQUIRING FEE TITLE TO THE PROPERTY SHOULD CHECK WITH THE APPROPRIATE CITY OR COUNTY PLANNING DEPARTMENT TO VERIFY APPROVED USES AND TO DETERMINE ANY LIMITS ON LAWSUITS AGAINST FARMING OR FOREST PRACTICES AS DEFINED IN ORS 30.930.

RETURN ORIGINAL TO: UMAT

UMATILLA COUNTY ROAD DEPARTMENT

" COPY TO:

COMMISSIONER'S JOURNAL

AEEL 307 PAGE 0579



Page 2 - Windblown Ranch to Umatilla County

Dated this	71	day of _	Janu	cry	, 1997.
	//	/ .	<i>y</i>	()	
M/M		$(\Lambda$	~		
Cheste	Prior	for Wind	dblown	Ranch,	lnc.

) ss.	
County of Umatilla)	
On this 36 day of femiliary personally keep from personally keep proved to me on the basis of satisfactory is subscribed to this instrument, and I according to the satisfactory is subscribed to this instrument, and I according to the satisfactory is subscribed to this instrument, and I according to the satisfactory is subscribed to this instrument, and I according to the satisfactory is subscribed to the satisfactory in the satisfactory in the satisfactory is subscribed to the satisfactory in the satisfactory is subscribed to the satisfactory in the satisfactory in the satisfactory is subscribed to the satisfactory in the satisfactory in the satisfactory is subscribed to the satisfactory in th	y evidence to be the person whose name
	WITNESS my hand and official seal.
	Cayle Gedenl
	Notary Public
My Commission Expires	3-5-2000



State of Oregon)

£307PAGE0580



PAGE 3 - Windblown Ranch to Umatilla County

Accepted by Umatilla County, a political subdivision of the State of Oregon, for the purpose stated in the grant.

UMATILLA COUNTY BOARD OF COMMISSIONERS

Dennis Doherty, Commissioner

State of Oregon) ss.

County of Umatilla)

On this day of day

My Commission Expires:

APPROVED AS TO FORM:

ATTEST: OFFICE

William Jones, County Counsel

By:

Records of February

Records of February

1997-239315-4

State of Oregon)

County of Unatilla)
This instrument was received and recorded on 03-24-97 at 1:45
in the record of document code type DE-MISC

Location R307-0578 Bocument number 1997-229316 Fee 0.00

Office of County Records

Received by S. Chunchill
Records Officer

MAR 2 4 1997



BARGAIN AND SALE DEED

UMATILLA COUNTY RECORDS

Windblown Ranch, Grantor, conveys to Umatilla County, a political subdivision of the State of Oregon, Grantee, the following described real property:

A parcel of land for road purposes located in the North ½ of Section 16, Township 4 North, Range 29 East of the Willamette Meridian and being more particularly described as follows:

Commencing at a brass-capped monument marking the corner common to Sections 8, 9, 17, and 16, T. 4 North, Range 29 E.W.M.; thence North 89 Degrees 03 Minutes 52 Seconds East, 30.00 feet to the intersection of the easterly right-ofway line of South Edwards Road and the north line of Section 16 and the true point of beginning of this description; thence North 89 Degrees 03 Minutes 52 Seconds East, 1055.86 feet along the north line of said Section 16; thence departing said section line, North 89 Degrees 59 Minutes 35 Seconds East, 916.90 feet; thence North 88 Degrees 31 Minutes 33 Seconds East, 568.45 feet; thence North 88 Degrees 57 Minutes 46 Seconds East, 651.07 feet; thence North 88 Degrees 40 Minutes 48 Seconds East, 666.51 feet; thence North 88 Degrees 46 Minutes 50 Seconds East, 638.48 feet; thence North 88 Degrees 29 Minutes 27 Seconds East, 72.35 feet back to the north line of Section 16; thence continuing along said section line North 89 Degrees 03 Minutes 52 Seconds East, 629.55 feet to the corner common to Sections 9, 10, 16, and 15, T. 4 North, Range 29 E.W.M.; thence South 00 Degrees 16 Minutes 57 Seconds West, 53.02 feet; thence South 86 Degrees 33 Minutes 57 Seconds West, 20.96 feet; thence South 88 Degrees 29 Minutes 27 Seconds West, 680.20 feet; thence South 88 Degrees 46 Minutes 50 Seconds West, 638.58 feet; thence South 88 Degrees 40 Minutes 48 Seconds West, 666.60 feet; thence South 88 Degrees 57 Minutes 46 Seconds West, 650.99 feet: thence South 88 Degrees 31 Minutes 33 Seconds West, 568.99 feet; thence South 89 Degrees 59 Minutes 35 Seconds West, 995.61 feet; thence South 89 Degrees 54 Minutes 08 Seconds West, 977.77 feet to the easterly right-of-way line of South Edwards Road; thence North 00 Degrees 01 Minute 19 Seconds West, 44.45 feet to the Point of Beginning. Said parcel is located in Umatilla County and contains 6.93 acres, more or less.

The true consideration for this conveyance is the mutual advantage of the parties. No cash is involved.

THIS INSTRUMENT WILL NOT ALLOW USE OF THE PROPERTY DESCRIBED IN THIS INSTRUMENT IN VIOLATION OF APPLICABLE LAND USE LAWS AND REGULATIONS. BEFORE SIGNING OR ACCEPTING THE INSTRUMENT, THE PERSON ACQUIRING FEE TITLE TO THE PROPERTY SHOULD CHECK WITH THE APPROPRIATE CITY OR COUNTY PLANNING DEPARTMENT TO VERIFY APPROVED USES AND TO DETERMINE ANY LIMITS ON LAWSUITS AGAINST FARMING OR FOREST PRACTICES AS DEFINED IN ORS 30.930.

RETURN ORIGINAL TO:

UMATILLA COUNTY ROAD DEPARTMENT

COPY TO:

COMMISSIONER'S JOURNAL

____307page0583



Page 2 - Windblown Ranch to Umatilla County

Dated this 31/day of fance 1997.

Chester Prior for Windblown Ranch, Inc.

State of Oregon
) ss.

County of Umatilla)

On this day of fercusar 1997, before me personally appeared personally known to me and/or whose identity was proved to me on the basis of satisfactory evidence to be the person whose name is subscribed to this instrument, and I acknowledged that he/she executed it.

WITNESS my hand and official seal.

My Commission Expires 3-5-2000



REEL 307 PAGE 0584



PAGE 3 - Windblown Ranch to Umatilla County

UMATILLA COUNTY BOARD OF COMMISSIONERS

Accepted by Umatilla County, a political subdivision of the State of Oregon, for the purpose stated in the grant.

Dennis Doh	erty, Commissioner
State of Oregon)) ss.	
County of Umatilla)	
On this 12 day of Yehrull	m. Voleman, Dennis D. Voherry
, personally known to me and the basis of satisfactory evidence to subscribed to this instrument, and I a	
OFFICIAL SEAL	WITNESS my hand and official seal
MOTABLY PUBLIC-OREGON COMMISSION NO. CESTOT MY COMMISSION EXPERS JUNE 6, 1807	y naria le Delle
	Notary Public
My Commission Expires:	Sune 6, 1997

 $\overline{\text{REEL}}307_{\text{PAGE}}0585$



Page 4 - Windblown Ranch to Umatilla County

APPROVED AS TO FORM:

William Jones, County Counsel

ATTEST: OFFICE OF COU

Records Office

TATE

State of Oregon

County of Umatilla)

This instrument was received and recorded on

03-24-97 at 1:45

in the record of document code type DE-MISC

Location

R307-0582

Document number 1997-229317

Fee 0.00

Office of County Records

Received by S. Churchell

Records Officer

RECEIVED

FEB 1 3 1997

2:00 pm

MATILLA COUNTY

PECORDS

IN THE BOARD OF COUNTY COMMISSIONERS OF UMATILLA COUNTY

STATE OF OREGON

IN THE MATTER OF ACCEPTING A)
DONATION OF RIGHT-OF-WAY AND)
ESTABLISHING COUNTY ROAD NO.)
1198. EAST HIGHLAND EXTENSION)

ORDER NO. RD97-04

WHEREAS, the Umatilla County Board of Commissioners may, under authority of ORS 368.073, initiate proceedings to acquire title in real property for public road purposes on its own action, and

WHEREAS, the proceedings were initiated with a Memorandum of Understanding between the Board of Commissioners and property owners dated September 4th, 1991, and a survey order to the Umatilla County Department of Public Works dated May 5th, 1995, and

WHEREAS, pursuant to ORS 368.106 the survey has been completed and all necessary property has been deeded to the County:

THEREFORE IT IS NOW ORDERED that the road shown on County Survey #96-202-C filed in the Umatilla County Surveyor's Office and described below be accepted into the County Road System and become part of County Road No. 1198, East Highland Extension.

LEGAL DESCRIPTION: A strip of land for road purposes located in the south halves of Sections 9 and 10 and in the north halves of Sections 15 and 16, Township 4 North, Range 29 E.W.M., being 60 feet in width and lying 30 feet on each side of the following described centerline:

Commencing at a brass-capped monument marking the corner common to Sections 9, 10, 15, and 16, Township 4 North, Range 29 E.W.M.; thence North 89 Degrees 50 Minutes 37 Seconds East, 5297.11 feet to the true point of beginning of this description; thence South 89 Degrees 10 Minutes 31 Seconds West, 11.74 feet; thence South 89 Degrees 32 Minutes 57 Seconds West, 782.38 feet; thence South 89 Degrees 42 Minutes 25 Seconds West, 715.06 feet; thence South 89 Degrees 33 Minutes 28 Seconds West, 714.07 feet; thence South 89 Degrees 35 Minutes 50 Seconds West, 848.50 feet; thence South 89 Degrees 38 Minutes 23 Seconds West, 873.72 feet; thence South 89 Degrees 39 Minutes 02 Seconds West, 627.25 feet; thence South 89 Degrees 41 Minutes 52 Seconds West, 668.09 feet; thence South 88 Degrees 29 Minutes 27 Seconds West, 679.62 feet; thence South 88 Degrees 46 Minutes 50 Seconds West, 638.52 feet; thence South 88 Degrees 40 Minutes 48 Seconds West.

Order No. RD97-04 Page 2

666.56 feet; thence South 88 Degrees 57 Minutes 46 Seconds West, 651.03 feet; thence South 88 Degrees 31 Minutes 33 Seconds West, 568.72 feet; thence South 89 Degrees 59 Minutes 35 Seconds West, 995.25 feet; thence South 89 Degrees 54 Minutes 08 Seconds West, 1003.28 feet to a punch-marked railroad spike set in the intersection of South Edwards Road and East Highland Extension that bears South 17 Degrees 44 Minutes 41 Seconds East, 14.70 feet from the Northwest Corner of Section 16, T. 4 N., R. 29 E.W.M. and there terminating.

Dated this ______ day of February, 1997.

UMATILLA COUNTY BOARD OF COMMISSIONERS

William S. Hansell, Char	SSIONER O
William S. Hansell, Chair	ran
Enile W. H.	COUNT
Emile Holeman, Commis	
Jennis d'E	OF OREGOIN HORALD
Dennis Doherty, Commis	sioner
and the second s	MATILLA COLLA
ATTEST: OFFICE OF C	ou pe
By: Jean X	miglio
Records Officer	OF OREGON HERE

APPROVED AS TO FORM:

William Jones, County Counsel

RECEIVED THE BOARD OF COUNTY COMMISSIONERS OF UMATILLA COUNTY

FEB 1 9 1997 2:00 PM UMATILLA COUNTY RECORDS

STATE OF OREGON

IN THE MATTER OF LEGALIZATION OF)
TWO PORTIONS OF EAST HIGHLAND)
EXTENSION, COUNTY ROAD NO. 1198)

ORDER NO. RD97-04

WHEREAS, the Umatilla County Board of Commissioners may, under authority of ORS 368.201 to 368.221, order a county road that has been used and traveled by the public for ten (10) years or more to be surveyed and recorded, and

WHEREAS, the Umatilla County Board of Commissioners ordered the survey of two portions of East Highland Extension (County Road No. 1198), referred to as Unit "A" and Unit "B", described as follows:

UNIT "A"

A strip of land for road purposes located in Sections 11 and 14, Township 4 North, Range 29 E.W.M., being 60 feet in width and lying 30 feet on each side of the following described centerline:

Commencing at the brass-capped monument marking the corner common to Sections 9, 10, 16, and 15, T. 4 N., R. 29 E.W.M.; thence North 89 Degrees 44 Minutes 53 Seconds East, 7953.35 feet to a railroad spike set at the intersections of the existing centerlines of North Loop Road #1190 and East Highland Extension #1198 and the true Point of Beginning of this description; thence North 89 Degrees 50 Minutes 07 Seconds West, 719.60 feet; thence North 89 Degrees 45 Minutes 39 Seconds West, 613.75 feet; thence South 88 Degrees 38 Minutes 54 Seconds West, 662.01 feet; thence South 89 Degrees 10 Minutes 31 Seconds West, 661.08 feet to a point on the Section Line common to Sections 15 and 14, T. 4 N., R. 29 E.W.M. and there terminating.

UNIT "B"

A strip of land for road purposes located in the Southeast ¼ of Section 8, Township 4 North, Range 29 E.W.M. and the Northeast ¼ of Section 17, T. 4 N., R. 29 E.W.M., being 66 feet in width and lying 33 feet on each side of the following described centerline:

Commencing at a brass-capped monument marking the corner common to Sections 8, 9, 17, and 16, T. 4 N., R. 29 E.W.M.; thence South 17 Degrees 44 Minutes 41 Seconds East, 14.70 feet to a railroad spike set at the intersection of the existing centerlines of South Edwards Road and East Highland Extension and the true Point of Beginning of this description; thence South 89 Degrees 54 Minutes 05 Seconds West, 898.24 feet; thence South 89 Degrees 57 Minutes 57 Seconds West, 856.26 feet; thence North 89 Degrees 54 Minutes 58 Seconds West, 902.73 feet to a brass-capped monument marking the ½ Corner common to Sections 8 and 17, T. 4 N., R. 29 E.W.M. and there terminating.

Order No. RD97-04 Page 2

WHEREAS, the Notice of Hearing was posted and all owners of abutting property affected by the legalization procedure were served copies of the Notice of Hearing, and

WHEREAS, the Umatilla County Board of Commissioners on February 19, 1997, held a public hearing and received no objections to the legalization:

THEREFORE IT IS NOW ORDERED that the surveys of County Road No. 1198, East Highland Extension Units "A" and "B", be recorded by the County Surveyor, and that the road be legalized as described above.

Dated this 19th day of February, 1997

UMATILLA COUNTY BOARD OF COMMISSIONERS

William S. Hansell, Champe

Emile Heleman, Commission

Dennis Doherty, Commissioner

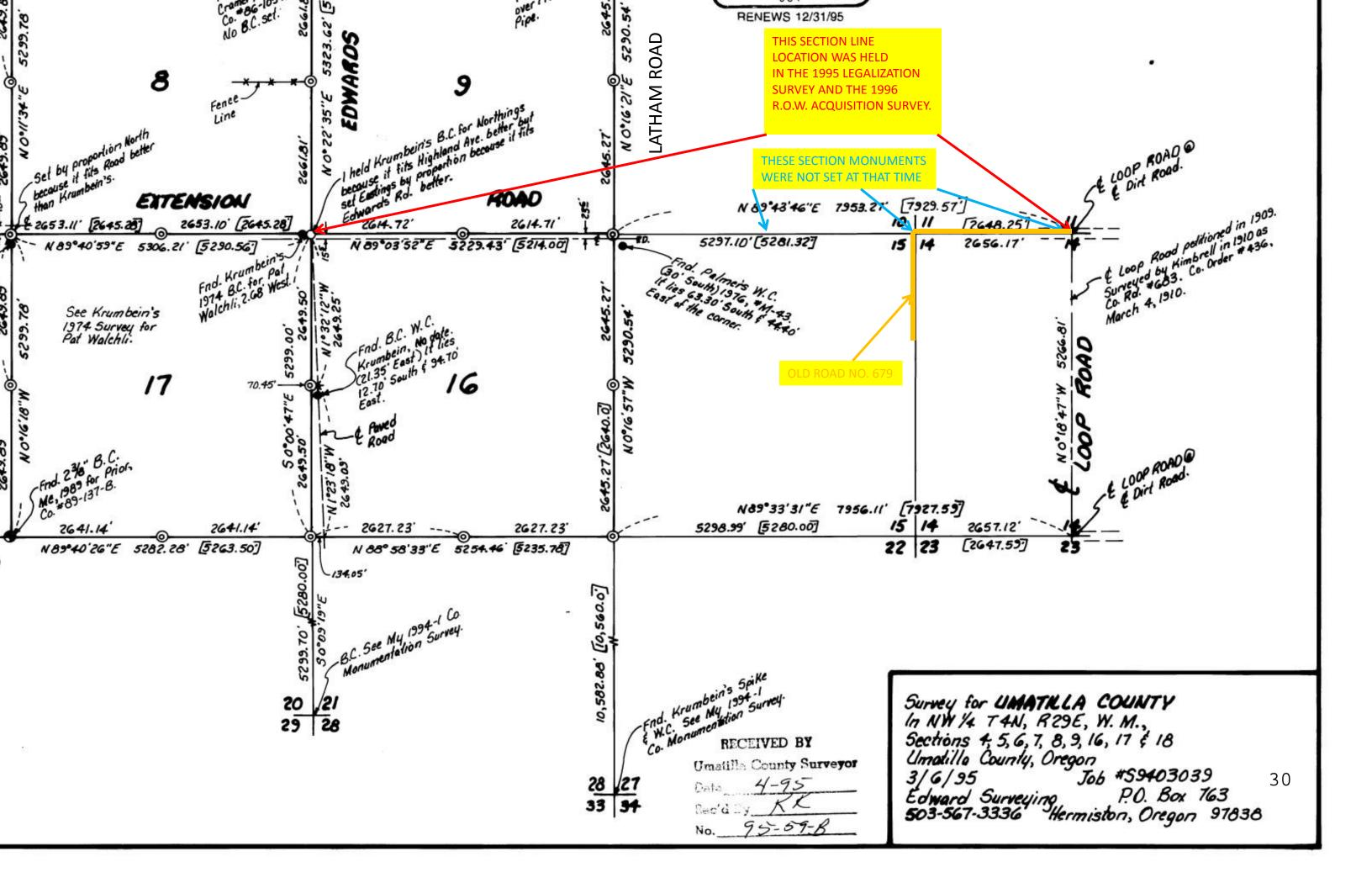
ATTEST: OFFICE OF

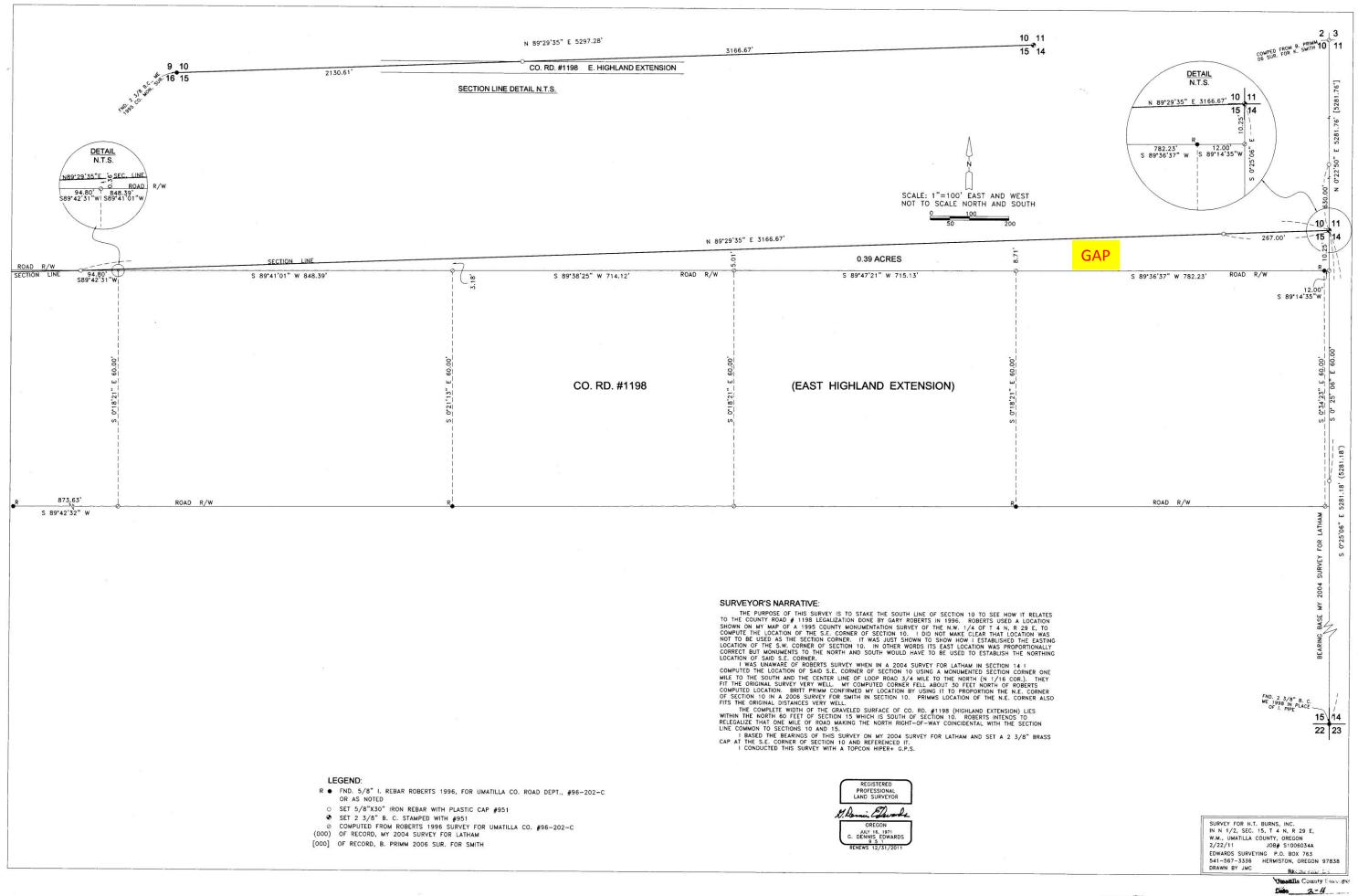
Records Officer

APPROVED AS TO FORM:

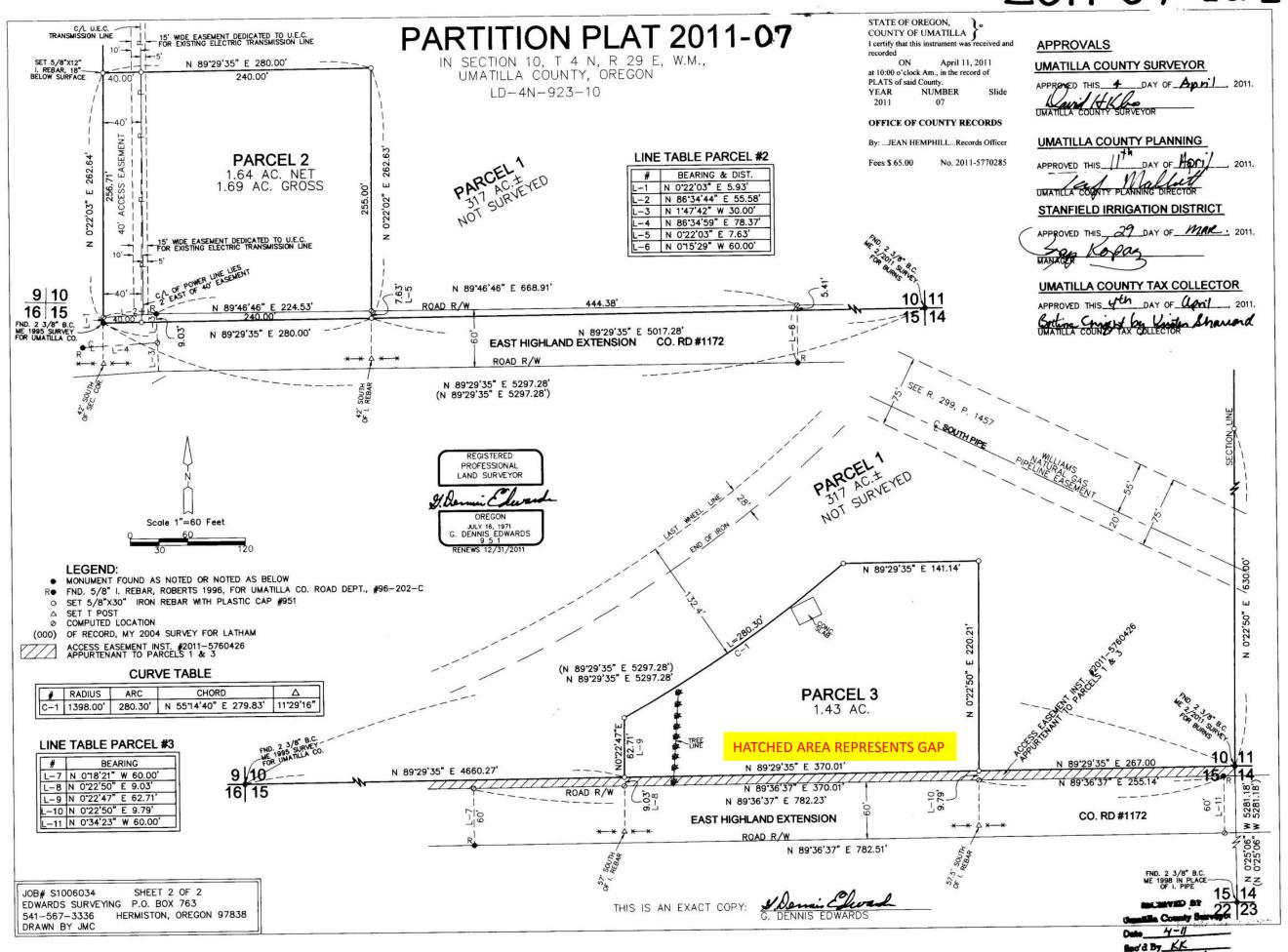
William Jones, County Counsel



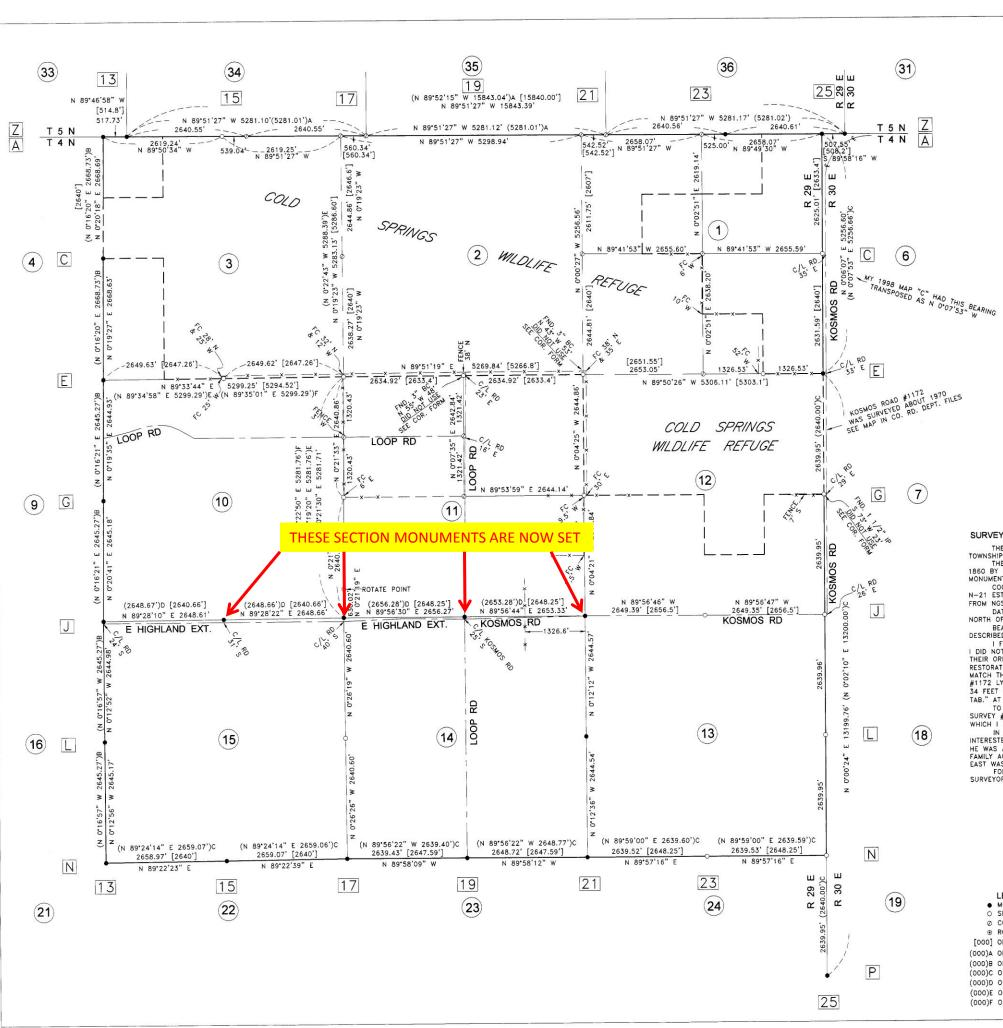




Bodd By KK



11-46-6



COR.	DESCRIPTION	OREGON NO PLANE NA NORTHING	
	DO EDWARDS 1000	803955.68	8537284.76
A-13	BC EDWARDS 1990	803962.28	8537802.41
Z-13	BC EDWARDS 1990	803991.82	8539903.57
A-15	SET 2 1/2" BC	804028.63	8542522.38
A-17	COMPUTED LOCATION		8547820.43
A-21	COMPUTED LOCATION	804103.11 804140.46	8550478.06
A-23	COMPUTED LOCATION		
Z-23	BC EDWARDS 2005	804147.84	8551002.98
A-25	BC U.S. WILDLIFE 1953	804176.30	8553135.71
Z-25	BC U.S. WILDLIFE 1953	804184.96	8553643.15
C-13	BC EDWARDS 1990	801287.33	8537313.14
C-17	COMPUTED LOCATION	801384.60	8542581.03
C-21	COMPUTED LOCATION	801491.90	8547863.97
C-25	SET 2 1/2" BC	801551.76	8553174.45
E-13	BC EDWARDS 1990	798619.04	8537342.19
E-15	SET 2 1/2" BC	798683.10	8539990.86
E-17	SET 2 1/2" BC	798747.16	8542639.53
E-19	SET 2 1/2" BC	798797.40	8545273.79
E-21	SET 2 1/2" BC	798847.63	8547908.05
E-23	COMPUTED LOCATION	798884.14	8550560.67
E-24	SET 2 1/2" BC	798902.39	8551886.98
E-25	FND 2" I.D. I. PIPE ORIG. UNKNOWN	798920.64	8553213.30
G-13	BC EDWARDS 1995	795974.44	8537370.87
G-17	SET 2 1/2" BC	796106.62	8542666.66
G-21	SET 2 1/2" BC	796203.37	8547955.19
G-25	SET 2 1/2" BC	796281.22	8553256.66
J-13	BC EDWARDS 1995	793329.59	8537398.71
J-15	BC EDWARDS 2011	793397.92	8540046.26
	BC EDWARDS 2011	793466.09	8542693.87
J-17		793512.72	8545349.54
J-19	2" ALUM, CAP ROBERTS 2011 BC ROBERTS 2011	793559.13	8548002.28
J-21		793600.47	8550651.18
J-23	SET 2 1/2" BC SET 2 1/2" BC	793641.81	8553300.02
J-25		790685.33	8537452.35
L-13	BC EDWARDS 1995	790826.45	8542757.75
L-17	SET 2 1/2" BC		
L-21	2" ALUM. CAP EDWARDS 2004	790915.27	8548055.41
L-25	SET 2 1/2" BC	791002.38	8553343.38
N-13	BC EDWARDS 1995	788040.88	8537506.05
N-15	BC EDWARDS 1998	788113.95	8540163.84
N-17	BC EDWARDS 1998	788186.81	8542821.73
N-19	2" ALUM. CAP EDWARDS 1998	788229.04	8545460.64
N-21	BC EDWARDS 1998	788271.46	8548108.84
N-23	SET 2 1/2" BC	788317.21	8550747.79
N-25	SET 2 1/2" BC	788362.97	8553386.74
P-25	BC EDWARDS 1998	785723.56	8553430.10
•	5/8" I. REBAR EDWARDS 2011	794096.03	8542687.35

SURVEYOR'S NARRATIVE:

SCALE: 1"=1000'

THE PURPOSE OF THIS SURVEY IS TO MONUMENT AND REFERENCE GENERAL LAND OFFICE CORNERS WHICH LIE IN THE NORTHEAST QUARTER OF TOWNSHIP 4 NORTH, RANGE 29 EAST, WILLAMETTE MERIDIAN, UMATILLA COUNTY, UNDER A CONTRACT WITH UMATILLA COUNTY DATED SEPTEMBER 2012.
THE NORTH LINE OF THIS TOWNSHIP WAS SURVEYED BY MAXON AND HURD IN 1860 UNDER CONTRACT #50. THE EAST LINE WAS SURVEYED IN 1860 BY CAMPBELL UNDER CONTRACT #5. THE INTERIOR OF THIS TOWNSHIP WAS SURVEYED BY DAVENPORT IN 1861 UNDER CONTRACT #101. ALL MONUMENTS SET IN THESE THREE CONTRACTS WERE POSTS WITH MOUNDS.

MONUMENTS SET IN THESE THREE CUNTRACTS WERE POSTS WITH MOUNDS.
COORDINATES ARE NAD 83/91. THE CONTROL POINTS USED WERE FROM BAALMANS COORDINATES ESTABLISHED ON MONUMENTS N-13 AND
N-21 ESTABLISHED FOR MY COUNTY MONUMENTATION SURVEY 1996-2 IN T 4 N, R 29 E, JUST SOUTH OF THIS PROJECT. THOSE POINTS WERE SET
FROM NGS HIGH PRECISION GEODETIC CONTROL NETWORK POINT "STANFIELD EAST BASE RESET".

DATA WAS COLLECTED USING REAL TIME KINEMATIC FROM THESE POINTS AND MY ROTATE POINT WHICH IS A 5/8" IRON REBAR 630 FEET
NORTH OF THE SW CORNER OF SECTION 11. THE INSTRUMENT USED WAS A TOPCON HIPER+ GPS.

BEARINGS AND DISTANCES SHOWN ARE TRUE. THE COMBINED SCALE FACTOR IS .999931718 AND THETA IS 0° 56' 52" AT THE ABOVE
DESCRIBED ROTATE POINT.

DESCRIBED ROTATE POINT.

DESCRIBED ROTATE POINT.

I FOUND A 3" BRASS CAP NW OF THE N 1/4 CORNER OF SECTION 11 AND A 3" BRASS CAP NE OF THE NORTHEAST CORNER OF SECTION 11.

I FOUND A 3" BRASS CAP NW OF THE N 1/4 CORNER OF SECTION 11 AND A 3" BRASS CAP NE OF THE NORTHEAST CORNER OF SECTION 11.

IDID NOT USE THOSE MONUMENTS BECAUSE THEY DID NOT FIT THE LOCATION OF THE ORIGINAL SURVEY AND THEY HAD OBVIOUSLY BEEN MOVE FROM THEIR ORIGINAL LOCATION AS THE NUMBERS AND LETTERS WERE ORIENTATED IN RANDOM DIRECTIONS, NOT TO THE NORTH. SEE THE CORNER RESTORATION FORMS. I ALSO DID NOT USE AN IRON PIPE WHICH LIES SOUTHWEST OF THE EAST 1/4 CORNER OF SECTION 12 BECAUSE IT DOES NOT MATCH THE ORIGINAL SURVEY NOR DOES IT MATCH A 1970+ COUNTY ROAD DEPARTMENT MAP SHOWING THE SURVEYED LOCATION OF KOSMOS ROAD #1172 LYING 34 FEET EAST OF AND PARALLEL WITH THE RANGE LINE. THAT MAP SHOWS THE IRON PIPE AT THE NE CORNER OF SECTION 12 BEING 34 FEET WEST OF THE CENTER INFO AND THE LENGTH OF THE EAST LINE OF SECTION 1 SHOWN ON THE MAP ALSO SHOWS THE "BRONZE TAB." AT THE NE CORNER OF SECTION 10 I USED THE TIES TO THE NW AND SE CORNERS OF SAID SECTION 10 SHOWN ON BRIT PRIMM'S SURVEY #06-475-B. I ALSO USED HIS COMPUTED LOCATION IN MY PARTITION PLAT 2011 AND SURVEY #11-95-B BOUNDARY LINE ADJUSTMENT IN WHICH I SET THE CENTER 1/4.

SURVEY #06-475-B. I ALSO USED HIS COMPUTED EDUCATION IN MIT PARTITION 1207 MICE SET THE CENTER 1/4.

IN A TELEPHONE CONVERSATION WITH PAUL SHIRLEY (THE OWNER OF SECTION 11 BECAUSE HE REMEMBERED THAT, BACK IN ABOUT 1957 WHEN INTERESTED IN THE LOCATION OF THE 0F THE 04ST QUARTER CORNER OF SECTION 11 BECAUSE HE REMEMBERED THAT, BACK IN ABOUT 1957 WHEN HE WAS A CHILD, THAT HIS FAMILY'S CATTLE WERE BREAKING DOWN THE BANK OF AN IRRIGATION DITCH WHICH RAN ALONG THE SECTION LINE. HIS FAMILY AGREED TO MOVE THE FENCE TO THE WEST TO GET IT AWAY FROM THE DITCH. I THINK HE SAID THE OWNER OF THE PROPERTY TO THE EAST WAS DOYL HUNT. MY SURVEY SHOWS THAT FENCE LYING FROM 8 TO 10 FEET WEST OF THE SECTION LINE.

FOR A DESCRIPTION OF MONUMENTS FOUND AND SET LOOK AT THE CORNER RESTORATION FORMS ON FILE WITH THE UMATILLA COUNTY SURVEYED.

SURVEYORS OFFICE.



. MONUMENTS FOUND AS NOTED O SET MONUMENTS AS NOTED © COMPUTED LOCATION

@ ROTATE POINT

LEGEND:

[000] OF RECORD, ORIGINAL GLO SURVEY

(000)A OF RECORD, MY 2005 REMONUMENTATION SURVEY OF T 5 N, R 29 E

(000)B OF RECORD, MY 1995 REMONUMENTATION SURVEY OF NW 1/4, T 4 N, R 29 E

(000)C OF RECORD, MY 1998 REMONUMENTATION SURVEY OF SE 1/4, T 4 N, R 29 E

(000)D OF RECORD, ROBERTS 2011 SURVEY FOR UMATILLA CO. ROAD DEPT. #11-121-C (000)E OF RECORD, B. PRIMM 2006 SURVEY #06-475-B

(000)F OF RECORD, EDWARDS PARTITION PLAT 2011-07

RECEIVED BY I Imatilla County Surveyor Date: 1// 6/2013 Rec'd By: Vary Helest No.: 13-532-C

SURVEY FOR UMATILLA COUNTY IN THE NE 1/4 OF T 4 N, R 29 E, W.M. UMATILLA COUNTY, OREGON 33 10/28/2013 JOB# S1210068 EDWARDS SURVEYING P.O. BOX 763 HERMISTON, OREGON 97838 541-567-3336 DRAWN BY JMC

INDEX

SHEET 1 - STATION 0+00.00 THROUGH STATION 52+67.46

SHEET 2 - STATION 52+67.46 THROUGH STATION 92+33.26

SHEET 3 - STATION 92+33.26 THROUGH STATION 131+78.61

SHEET 4 - STATION 131+78.61 THROUGH STATION 177+13.85

SHEET 5 - STATION 177+13.85 THROUGH STATION 184+87.93; LEGEND; DETAILS

DESCRIPTION OF MONUMENTS FOUND

- (Å) A 2-1/2" BRASS CAP WITNESS CORNER SET BY PLS 951, SURVEY R-4, BEARS N78 53 57 W, 0.86' FROM STATION 52+67.46, 30.00' RT. NO NEW R/W MONUMENT SET.
- (B) A 1" IRON REBAR SET BY PLS 951, SURVEY R-4, BEARS NO6 24'27"W, 4.46 FROM STATION 52+67.46, CENTERLINE.
- © A 5/8" IRON REBAR WITH YELLOW PLASTIC CAP MARKED "EDWARDS...951" SET BY PLS 951, SURVEY R-14, STATION 79+22.81, 22.00" LT.
- A 5/8" IRON REBAR WITH YELLOW PLASTIC CAP MARKED "EDWARDS...951" SET BY PLS 951, SURVEY R-14, STATION 81+61.63, 22.27" LT.
- © A 5/8" IRON REBAR WITH YELLOW PLASTIC CAP MARKED "EDWARDS...951" SET BY PLS 951, SURVEY R-13, STATION 100+12.11, 30.00' LT.
- E) A 5/8" IRON REBAR WITH YELLOW PLASTIC CAP MARKED "EDWARDS...951" SET BY PLS 951, SURVEY R-15, BEARS N19 25 03 E, 9.72" FROM STATION 105-30.26, 30.00" RT.
- (5) A 5/8" IRON REBAR WITH YELLOW PLASTIC CAP MARKED "EDWARDS...951" SET BY PLS 951, SURVEY R-14, STATION 125+41.73, 29.93" LT.
- ⊕ A 5/8" IRON REBAR WITH YELLOW PLASTIC CAP MARKED "EDWARDS...951" SET BY PLS 951, SURVEY R-13, STATION 129+11.75, 29.93' LT.
- (D A 5/8" IRON REBAR WITH YELLOW PLASTIC CAP MARKED "EDWARDS. .951" SET BY PLS 951, SURVEY R-13, BEARS 577 25" 30" E, O. 13" FROM STATION 131+78.61, 30.00" RT. NO NEW R/W MONUMENT SET.

SURVEY RECORDS

R-1 G.L.Q. SURVEY BY TIMOTHY DAVENPORT. CONTRACT #101. 1861
R-2 PRIVATE SURVEY BY JOHN KIMBELL FOR INLAND IRRIGATION.
DECEMBER, 905. PRIVATE SURVEYS BOOK 2, PAGE 16.
R-3 SURVEY 90. 156-B BY PLS 933 FOR PAT WALCHLI.
DATED 1974.
R-4 SURVEY 95-102-C BY PLS 2627 FOR UMATILLA COUNTY
R-5 SURVEY 95-102-C BY PLS 2627 FOR UMATILLA COUNTY
R-6 SURVEY 96-802-BY PLS 2627 FOR UMATILLA COUNTY
R-7 SURVEY 96-202-BY PLS 2627 FOR UMATILLA COUNTY
R-8 SURVEY 96-202-BY PLS 2627 FOR UMATILLA COUNTY
R-9 PS SURVEY 02-23-G BY PLS 2627 FOR UMATILLA COUNTY
R-10 GPS SURVEY 02-23-G BY PLS 3615 FOR UMATILLA COUNTY
R-10 GPS SURVEY 02-249-G BY PLS 3615 FOR UMATILLA COUNTY
R-11 GPS SURVEY 02-48-G BY PLS 46509 FOR UMATILLA COUNTY
R-12 SURVEY 04-106-C BY PLS 951 FOR LATHAM AND VAN DEBRAKE
R-13 SURVEY 11-26-C BY PLS 951 FOR LATHAM AND VAN DEBRAKE
R-14 PARTITION PLAT 2011-07 (SURVEY 11-46-B) BY
PLS 951 FOR H. T. BURNS, INC.

ROAD RECORDS

PLAT AND FIELD NOTES OF ROAD NO. 596 (SOUTH EDWARDS ROAD) BY JOHN KIMBRELL, COUNTY SURVEYOR, DATED 1906
PLAT AND FIELD NOTES OF ROAD NO. 510 (EAST HIGHLAND EXTENSION) BY JOHN KIMBRELL, COUNTY SURVEYOR, DATED 1907
PLAT AND FIELD NOTES OF ROAD NO. 579 (EAST HIGHLAND EXTENSION AND KOSMOS ROAD) BY JOHN KIMBRELL, COUNTY SURVEYOR, DATED 1910
PLAT AND FIELD NOTES OF ROAD NO. 580 (LATHAM ROAD) BY JOHN KIMBRELL, COUNTY SURVEYOR, DATED 1910

ORDER LEGALIZING TWO PORTIONS OF EAST HIGHLAND EXTENSION, COUNTY ROAD NO. 1198, ORDER NO. RD97-04, SIGNED FEBRUARY 19, 1997

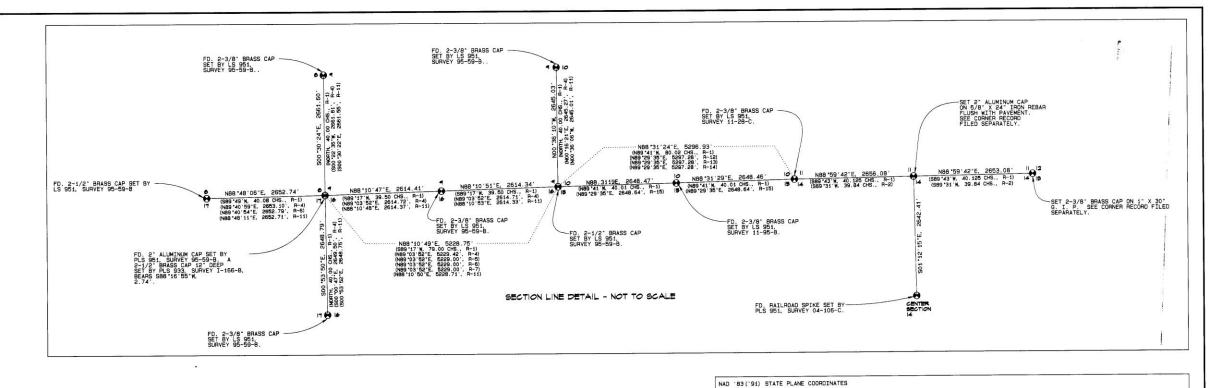
DEED RECORDS

BARGAIN AND SALE DEED, MINDBLOWN RANCH TO UMATILLA COUNTY FOR ROAD RIGHT-OF-MAY, REEL 307, PAGE 0678

BARGAIN AND SALE DEED, MINDBLOWN RANCH TO UMATILLA COUNTY FOR ROAD RIGHT-OF-MAY, REEL 307, PAGE 0582

BARGAIN AND SALE DEED, JOHN AND MARJORIE MALCHLI TO UMATILLA COUNTY FOR ROAD RIGHT-OF-MAY, REEL 284, PAGE 1353

TEMPORARY, ACCESS EASEMENT, MINDBLOWN RANCH TO H. T. BURNS, INC., APPPURIENANT TO PARCELS 1 AND 3. PARTITION PLAT NO. 2011-07, RECORDED AS DOCUMENT NO. 2011-5760426



FOR NARRATIVE, LEGEND, AND DETAILS, SEE SHEET 5

OREGON NORTH ZONE 3601 - INTERNATIONAL FEET EASTING RECORD NORTHING (SURVEY R-1) RECORD EASTING (SURVEY R-1) CORNER DESCRIPTION J-7 (SOUTH 1/4 CORNER SECTION 8) 793, 107.96 8, 529, 520, 30 793, 108, 06 793, 163.44 8, 532, 172, 46 793, 163, 48 8, 532, 172.50 793, 246.49 8, 534, 785.56 793, 246, 51 8, 534, 785, 56 793, 329.48 8, 537, 398.58 793, 329.48 8, 537, 398.58 J-13 (SOUTHEAST CORNER SECTION 9) N/A J-15 (SOUTH 1/4 CORNER SECTION 10) N/A 793, 465.99 J-17 (SOUTHEAST CORNER SECTION 10) 8, 545, 349.43 J-19 (SOUTH 1/4 CORNER SECTION 11) 793, 512.57 8, 548, 002.09 793, 559.11 J-21 (SOUTHEAST CORNER SECTION 11) 8, 532, 148.99 8, 532, 148.92 G-9 (EAST 1/4 CORNER SECTION 8) 795, 824.93 8, 532, 214.01 8, 532, 213.94 L-9 (EAST 1/4 CORNER SECTION 17) 790, 514.97 8, 537, 370.81 8, 537, 370.75 795, 974.35 G-13 (EAST 1/4 CORNER SECTION 9) 795, 974, 37 790, 870, 75 8, 545, 404, 95

LINE	BEARING	DISTANCE	RECORD BEARING	RECORD DISTANCE	SURVEY NO.
© TO (1)	N99 *32 *01 *E	239.99	N89 *29 ' 35 *E	240.00	R-14
S.W. COR. SEC. 10 TO C	N88 *28 ' 23 " E	39.97	N89 *29 ' 35 " E	40.00'	R-14
S.W. COR. SEC. 10 TO (C)	N88 *31 ' 20 "E	2130.43	N89 *29 ' 35 " E	2130.61'	R-13, R-14
TO S.E. COR. SEC. 10	N88 *31 * 26 * E	3166.50	N89 *29 ' 35 " E	3166.67	R-13, R-14
● TO S.E. COR. SEC. 10	NB8 *31 '23 E	5016.98	N89 *29 ' 35 " E	5017.28	R-14
S.W. COR. SEC. 10 TO 6	NB8 *31 '26 E	4659.94	NB9 *29 ' 35 " E	4660.27	R-14
© TD ⊕	NB8 *31 ' 26 "E	370.02	N89 *29 ' 35 *E	370.01	R-14, R-15
₱ TO S.E. COR. SEC. 10	N88 *30 ' 35 "E	266.97	N89 *29 ' 35 " E	267.00	R-13, R-14, R-15
S 1/4 COR. SEC. 10 TO 6	N88 *31 ' 36 "E	2011.47	N89 *29 ' 35 " E	2011.63	R-15
(D) TO S 1/4 COR. SEC. 10	N88 *31 ' 18 "E	2368.51	N89 *29 ' 35 " E	2348.64	R-15

RECORD STATION	MEASURED STATION	RECORD DISTANCE	MEAURED DISTANCE	RECORD BEARING	MEASURED BEARING	RECORD DEFLECTION ANGLE	MEASURED DEFLECTION ANGLE
0+00.00	0+00.00	719.60	719.44	N89 *50 '07 " W	S89 *16 ' 22 " W		
7+19.60	7+19.44			mention representation of Care	589 *20 ' 30 *W	00 '04 '28"	00 *04 '08"
13+33.35	13+33.18	613.75	613.74	N89 *45 ' 39 "W		01 *35 '27"	01 "35 '24"
19+95.36	19+95.17	662.01	662.00	S88 *38 *54 *W	S87 *45 '06 "W	00 '21 '37"	00 *31 '37"
26+68.19	26+67.99	672.83	672.82	S89 10 31 W	S88 *16 ' 43 "W	00 *22 ' 26 "	00 .55.50.
34+50.57	34+50.36	782.38	782.36	S89 *32 57 W	S88 *39'09"W	00 *09 *28 *	00 *09 . 28 *
41+65.63	41+65.40	715.06	715.05	S89 *42 25 W	S88 *48 ' 37 " W	00 *08 *57 *	00 *08 * 50 "
	48+79.43	714.07	714.03	S89 *33 . 28 * W	S88 *39 '47 "W	00 .03,55.	00 *03 '22"
48+79.70		848.50	848.45	S89 *36 '50 "W	S88 *43 '09 "W	00 '01 '33"	00 '01 '33"
57+28.20	57+27.88	873.72	873.67	S89 *38 · 23 *W	S88 *44 ' 42 " W	V04/00/00/00 + 24/00/00/00	
56+01.92	66+01.55	627.25	627.21	S89 *39 . 02 "W	S88 *45 '21"W	00 .00 .39.	00,00.39
72+29.17	72+28.77	668.09	668.05	S89 *41 '52 W	S88 *48 ' 09 " W	00 '02 '50"	00 *02 '48"
78+97.26	78+96.82	78.22	78.22	S86 *33 57 W	S85 *41 '33"W	03 *07 '55"	03 *06 ' 36 "
79+75.48	79+75.04	679.62	679.59	588 *29 * 27 * W	S87 *37 '30 "W	01 *55 '30"	01 *55 . 30 "
36+55.10	86+54.63	100000000000000000000000000000000000000			587 *54 '26 "W	00 17 23"	00 17 23
92+93.62	92+93.12	638.52	638.49	S88 *46 *50 *W		00 *06 '02"	00 *06 .05 "
99+60.18	99+59.65	666.56	666.53	S88 *40 ' 48 "W	S87 *48 '24 "W	00 *16 '58"	00 '16 '58"
106+11.21	106+10.65	651.03	651.00	S88 *57 * 46 * W	S88 *05 . 22 " W	00 *26 ' 13"	00 *26 ' 13"
111+79.93	111+79.34	568.72	568.69	S88 '31 '33"W	S87 *39 '09 "W	01 *28 ' 02"	01 *28 '02 *
121+75.18	121+74.54	995.25	995.20	S89 *59 ' 35 "W	S89 *07 '11"W	00 *05 '27"	00 *05 29 *
	131+77.78	1003.28	1003.23	S89 '54' 08" W	S89 *01 '42 "W	00.00.03	00 *00 .55
131+78.46		898.241	898.23	S89 *54 ' 05 " W	S89 *01 ' 17 " W	00 00 03	00 *03 *53 *
140+76.70	140+76.01	856.26	856.25	S89 *57 * 57 * W	S89 *05 ' 10 "W	2010-001-001-001-001-001-001-001-001-001	
149+32.96	149+32.27	902.73	902.72	N89 *54 * 58 * W	S89 *12 ' 15 ' W	00 *07 '05"	00 *07 '05"
158+35.70	158+34.99						
DEPARTMEN BRASS CAF AT RECORD EDWARDS F CENTERLIN AND THE F	TA SHOWN IS FROM R IT. THE MONUMENTS P AT RECORD STATION O STATION 149+32.96 HOAD AT RECORD STAT HE MONUMENT AT RECO ALLROAD SPIKE IN TI CATION 0+00.00. TH	I HELD TO 1 158+35.70 THE RAIL ION 131+78 RD STATION HE INTERSE!	RE-ESTABLI (1/4 CORN ROAD SPIKE .46, THE C 72+29.17, CTION OF E	SH THE DEEDED AN ER COMMON TO SEC IN THE INTERSEC ENTERLINE MONUME THE CENTERLINE AST HIGHLAND EXT TED AND SCALED B	D LEGALIZED HIGHT- TIONS 8 AND 17), T TION OF EAST HIGHL NT AT RECORD STATI MONUMENT AT RECORD	HE CENTERLI AND EXTENSI ON 78+97.26 STATION 41 OOP ROAD AT	NE MONUMENT ON AND SOUT , THE +65.63,

RECORD STATION	MEASURED STATION	DISTANCE AND BEARING FROM CALCULATED POINT OR SET MONUMENT TO FOUND MONUMENT	DESCRIPTION OF FOUND MONUMENT
0+00.00, CL	0+00.00, CL	0.00	RAILROAD SPIKE
7+19.50, 30 RT	7+19.44, 30 RT	N59*28'28"W. 0.62'	5/8" IRON REBAR - BADLY BENT - NO CAP
7+19.50, CL	7+19.44, CL		5/8" IRON REBAR - NO CAP
13+33.35, 30' LT	13+33.18, 30 LT	N88 *15 '46 "E, 0.46"	5/8" IRON REBAR - BADLY BENT - NO CAP
19+95.36, 30 LT	19+95.17, 30' LT	N85 16 33 W. 0.06 N76 11 02 W. 0.06	5/8" IRON REBAR WITH YELLOW PLASTIC CAP
19+95.36, CL	19+95.17, CL		5/8" IRON REBAR - NO CAP
26+68.19, CL	26+67.99, CL	N65 58 49 W. 0.09 N46 28 14 W. 0.09	5/8" IRON REBAR WITH YELLOW PLASTIC CAP- BE
26+68.19, 30 RT	26+67.99, 30 RT		5/8" IRON REBAR WITH YELLOW PLASTIC CAP
34+50.57, 30 LT	34+50.36, 30 LT	N15 27 39 W, 0.12 N54 28 07 W, 0.09	5/8" IRON REBAR - BENT - NO CAP
34+50.57, CL	34+50.36, CL		5/8" IRON REBAR - BENT - NO CAP
41+65.63, 30 LT	41+65.40, 30 LT	N78 38 02 W. 0.25	5/8" IRON REBAR - BENT - NO CAP
41+65.63, CL	41+65.40, CL		5/8" IRON REBAR - NO CAP
48+79.70, 30' LT	48+79.43, 30° LT	N37 *06 '00 "W, 0.10"	5/8" IRON REBAR - NO CAP
48+79.70, CL	48+79.43, CL	N13 *35 '30 E, 0.05	5/8" IRON REBAR - BENT - NO CAP
57+28.20, 30 LT	57+27.88, 30 LT	S08 58 58 W. 0.04	5/8" IRON REBAR - BENT - NO CAP
57+28.20, CL	57+27.88, CL	S48 21 20 W. 0.04	5/8" IRON REBAR - BENT - NO CAP
66+01.92, 30 LT	66+01.55, 30' LT	S57 *29 *25 *E, 0.16 *	5/8" IRON REBAR - NO CAP
66+01.92, CL	66+01.55, CL	S31 *36 *35 *E, 0.11 *	5/8" IRON REBAR - BENT - NO CAP
72+29.17, 30' LT	72+28.77, 30 LT	N21*37'53"E, 0.04'	5/8" IRON REBAR - BENT - NO CAP
72+29.17, CL	72+28.77, CL		5/8" IRON REBAR WITH YELLOW PLASTIC CAP
78+97.26, 30 LT	78+96.82, 30 LT	N61*10'23"E, 0.03'	5/8" IRON REBAR WITH YELLOW PLASTIC CAP
78+97.26, CL	78+96.82, CL	0.00	5/8" IRON REBAR WITH YELLOW PLASTIC CAP
78+97.26, 30 RT	78+96.82, 30 RT	S15*19'18"E, 0.10'	5/8" IRON REBAR WITH YELLOW PLASTIC CAP
79+75.48, 30 LT	79+75.04, 30 LT	N58*06'34"E, 0.09'	5/8" IRON REBAR - BENT - NO CAP
79+75.48, CL	79+75.04, CL	\$49*10'38"W, 0.09'	5/8" IRON REBAR - BENT - NO CAP
86+55.10, 30 LT	86+54.63, 30 LT	N13*53'15"E, 0.19'	5/8" IRON REBAR - BENT - NO CAP
86+55.10, CL	86+54.63, CL	N02*29'55"E, 0.10'	5/8" IRON REBAR - BENT - NO CAP
92+93.62, 30 LT	92+93.12, 30 LT	N00 49 39 W, 0.26	5/8" IRON REBAR - BENT - NO CAP
92+93.62, CL	92+93.12, CL	N64 32 52 E, 0.10	5/8" IRON REBAR - BENT - NO CAP
92+93.62, 30 AT	92+93.12, 30 RT	S82 30 23 E, 0.03	5/8" IRON REBAR WITH YELLOW PLASTIC CAP
99+60.18, 30° LT	99+59.65, 30' LT	S84 13 51 W. 0.09	5/8" IRON REBAR - NO CAP
99+60.18, CL	99+59.65, CL	N17 58 56 E. 0.29	5/8" IRON REBAR - BENT - NO CAP
106+11.21, 30° LT	106+10.65, 30° LT	S84 46 39 W. 0.16	5/8" IRON REBAR - NO CAP
106+11.21, CL	106+10.65, CL	N30 47 38 W. 0.05	5/8" IRON REBAR - BENT - NO CAP
111+79.93, 30° LT	111+79.34, 30° LT	N70 36 24 W. 0.18 N46 04 49 W. 0.04	5/8" IRON REBAR - NO CAP
111+79.93, CL	111+79.34, CL		5/8" IRON REBAR - BENT - NO CAP
121+75.18, 30° LT	121+74.54, 30° LT	\$07.05.31.E. 0.26.	5/8" IRON REBAR - NO CAP
121+75.18, CL	121+74.54, CL	\$21.10.25.E. 0.09.	5/8" IRON REBAR - BENT - NO CAP
131+78.46, CL	131+77.78, CL	0.00	RAILROAD SPIKE
140+76.70, CL	140+76.01, CL	N33 *06'05" W. 0.09'	5/8" IRON REBAR WITH YELLOW PLASTIC CAP - E
149+32.96, CL	149+32.27, CL	0.00	5/8" IRON REBAR WITH YELLOW PLASTIC CAP
158+35.70, CL	158+34.99, CL	0.00	2-1/2" BRASS CAP 16-202-C, AND 96-183-C I DID FOR THE ROAD ISSING. THE CAPS THAT MERE FOUND ARE MARKED MENTS WERE TO ENTRANCE HOLE AS NEARLY AS COUL ERMINE RIGHT-OF-MAY LOCATION.

EXISTING CENTERLINE STATION	NEW ALIGNMENT STATION AND OFFSET
0+00.00	158+34.80. 0.00
7+19.44	151+15, 36, 0.00
13+33.18	145+01.53, 0.00
19+95.17	138+39.65, 2.05 RT.
26+67.99	131+66.80, 10.37° RT.
34+50.36	123+84, 44, 8,62° RT.
41+65.40	116+69.40, 5.05 RT.
48+79.43	109+55.37, 3.33' RT.
57+27.88	101+06.93, 0.42' RT.
66+01.55	92+33.26, 0.00
72+28.77	86+06.04, 0.00
78+96.82	79+37.99, 0.00
79+75.04	78+59.77, 0.00
86+54.63	71+80.19, 1.60 RT.
92+93.12	65+41.71, 4.65 RT.
99+59.65	58+75.19, 9.01' RT.
106+10.65	52+24.19, 10.04° RT.
111+79.34	46+55.52, 15.28 RT.
121+74.54	36+60.45, 0.00
131+77.78	26+57.21, 0.00
140+76.01	17+58.98, 0.00
149+32.27	9+02.72, 0.00
158+34.99	0+00.00, 0.00

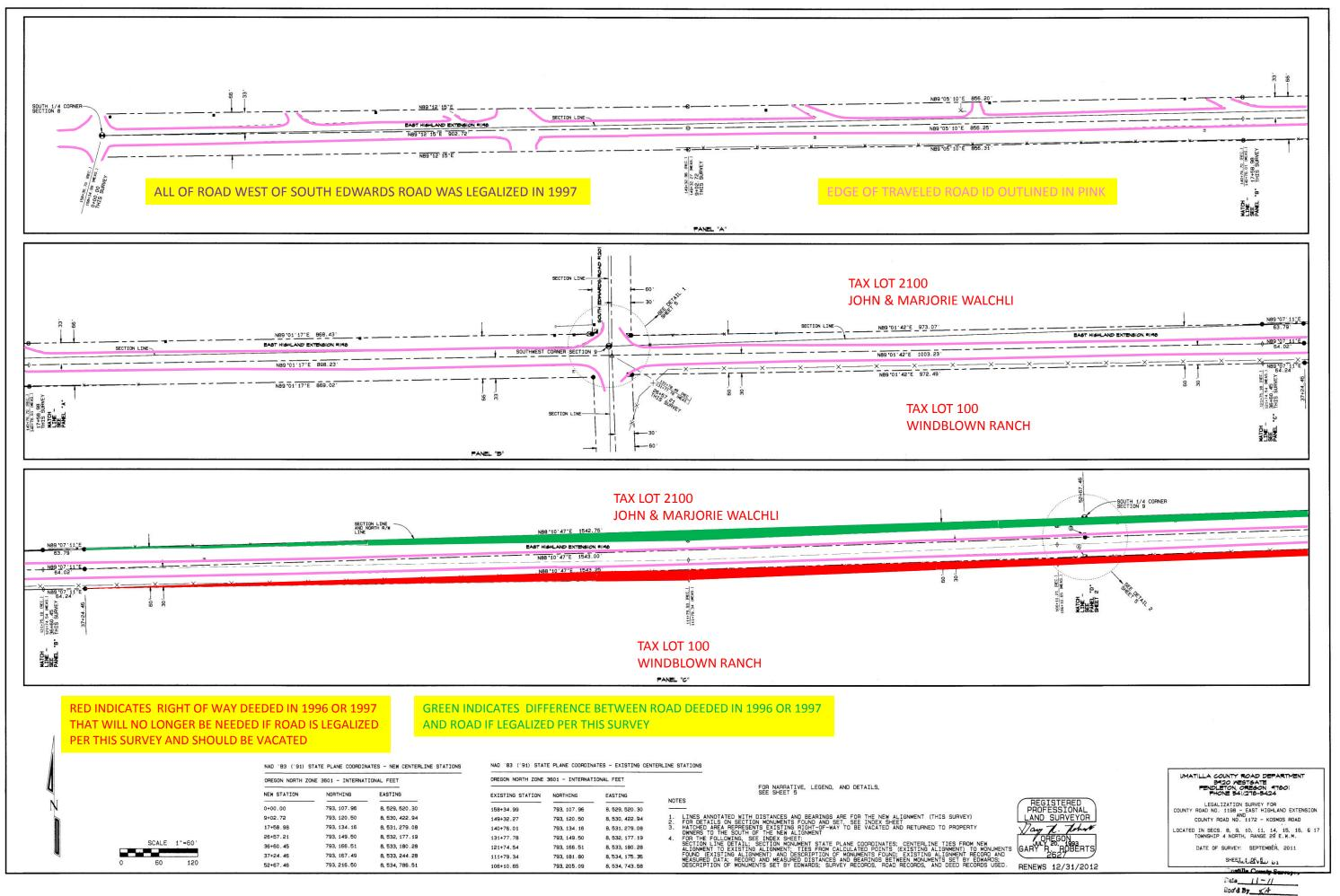


UMATILLA COUNTY ROAD DEPARTMENT 9420 WESTGATE PENDLETON, OREGON 47601 PHONE 541/278-5424

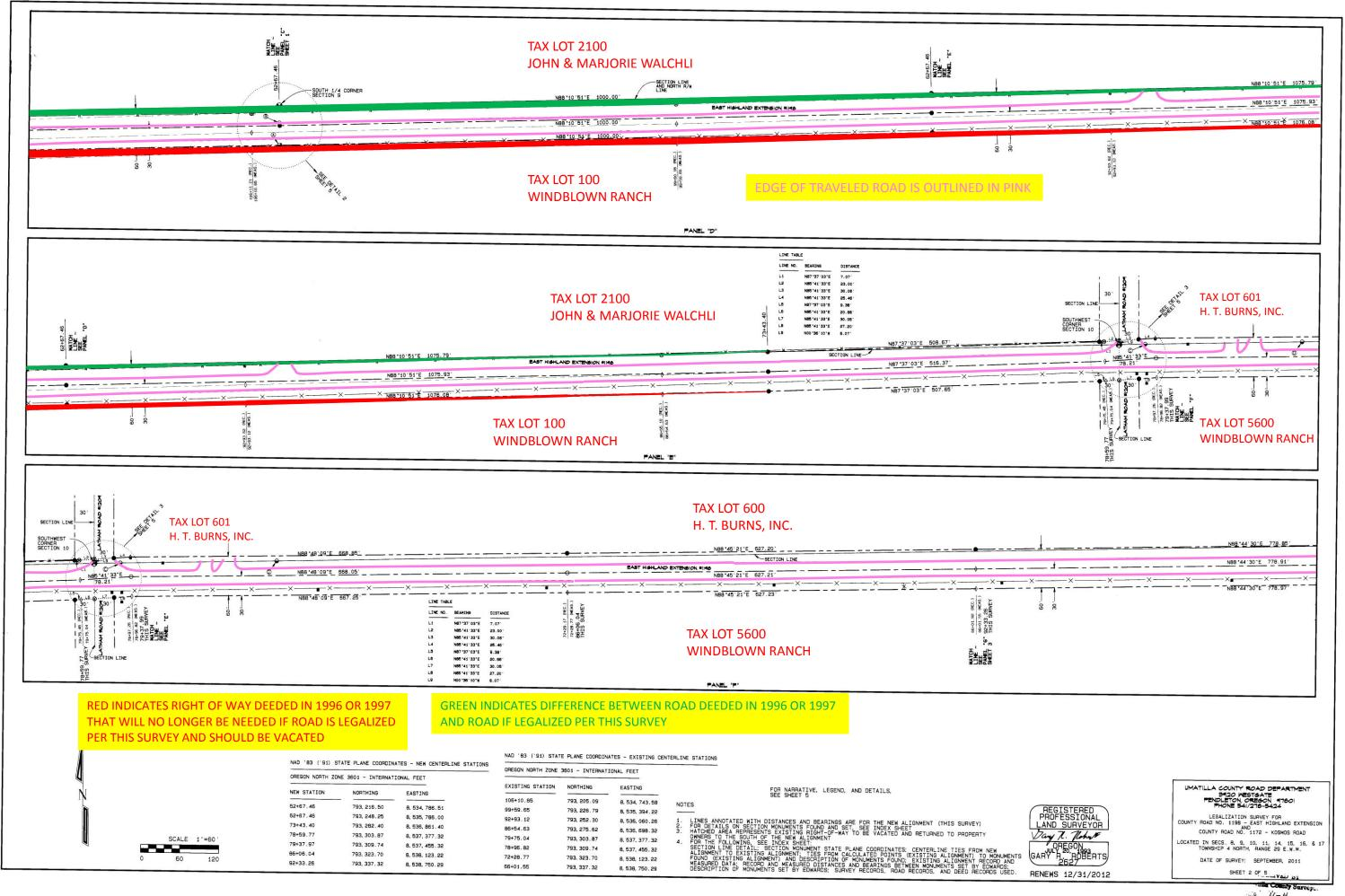
COUNTY ROAD NO. 1198 - EAST HIGHLAND EXTENSION
COUNTY ROAD NO. 1172 - KOSMOS ROAD
LOCATED IN SECS. 8, 9, 10, 11, 14, 15, 16, 6, 17
TOWNSHIP 4 NORTH, RANGE 28 E.M.M.
DATE OF SURVEY: SEPTEMBER, 2011

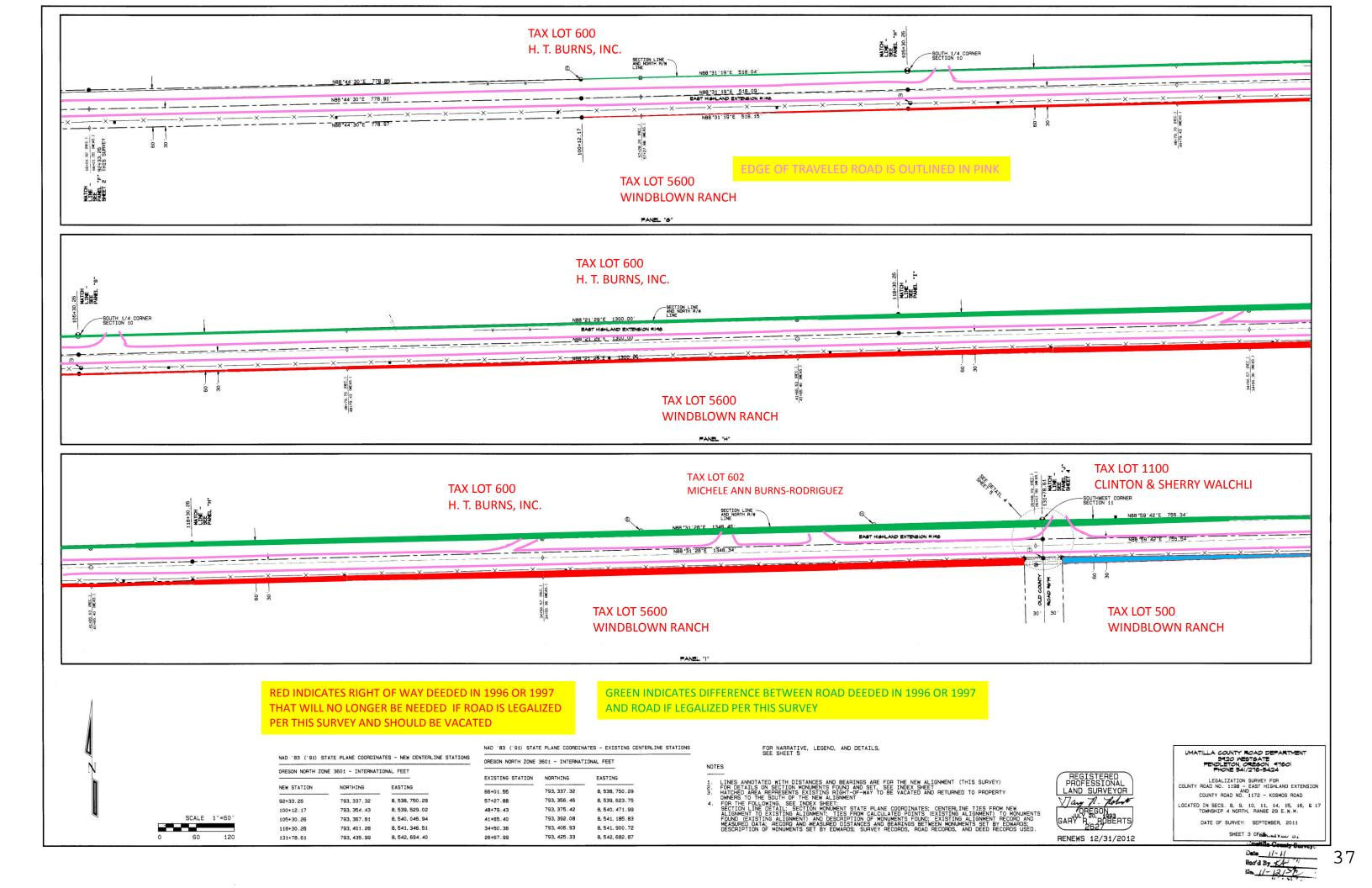
Date 1/- 1/ Boo'd By XA 80 1/-12/- C

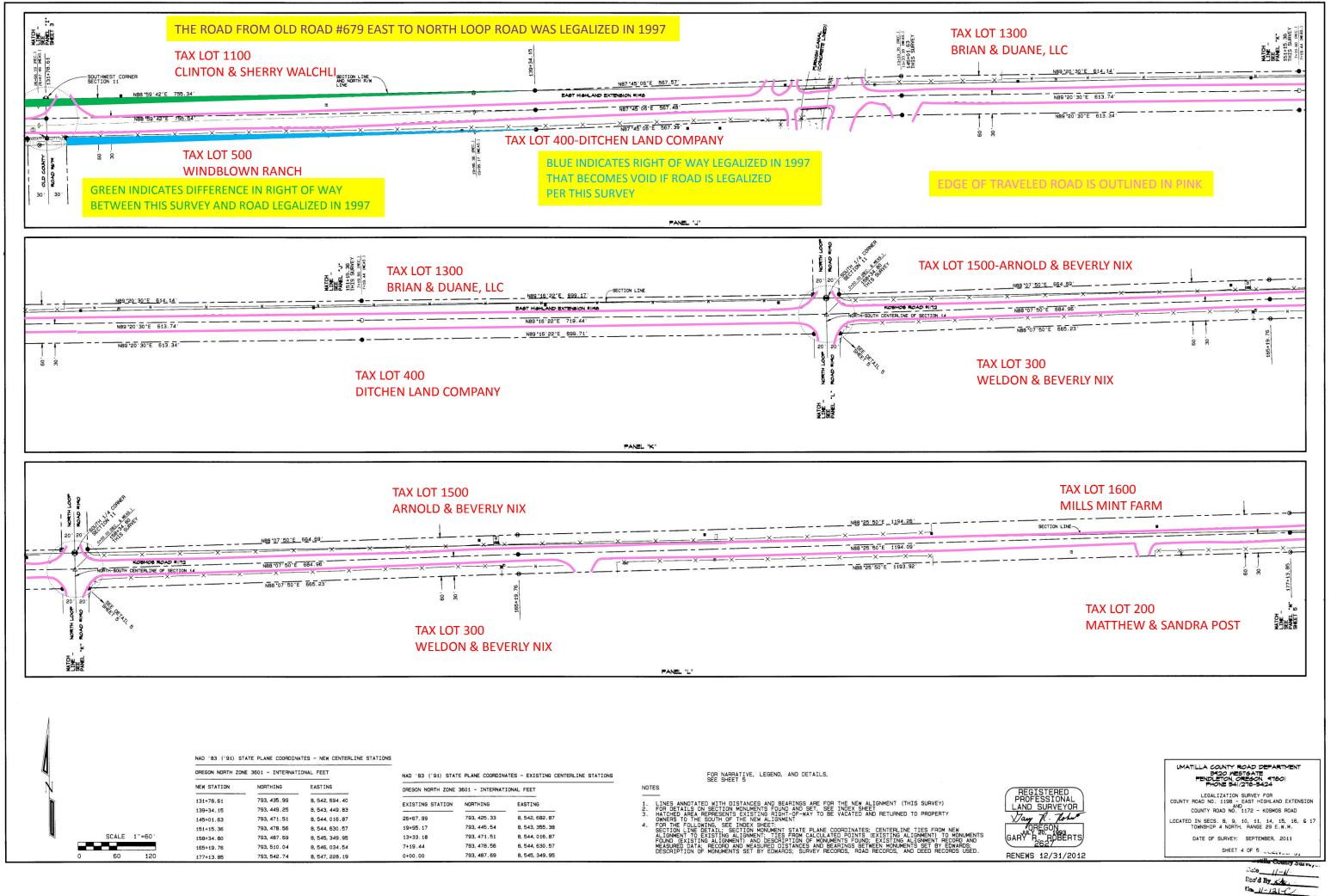
دم سدلساس



11-121-C



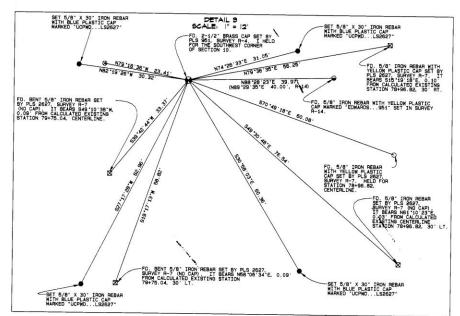




TAX LOTS 1600 & 1700-MILLS MINT FARM **TAX LOT 100** EDGE OF TRAVELED ROAD IS OUTLINED IN PINK **TAX LOT 200 THOMAS & MARGURITE DARBY** MATTHEW & SANDRA POST

NOTES

-FD. 2-3/8" BRASS CAP WITNESS CORNER SET BY PLS 933 IN PLASTIC CAP SET BY PLS 2627 IN SURVEY R-6 FD. 2-1/2" BRASS CAP SET PLS 933 IN SURVEY R-3 SET B, -3 S88 16 55 H 2.74 (S86 33 52 N, 2.68 . R-11) (S89 41 N, 2.68 . R-4)



PANEL "M"

OF MAY LINE TO THE SECTION LINE ARE FROM STATION 3+24.46 TO STATION 73+34.40 MOVING THE NORTH RIGHT-TO STATION 139+34.10 MOVING STATION 100+12.17 SECTION 13 BASELON EDMARDS 2004 SURVEY. THIS RESULTS IN KOSMOS ROAD BEING SOUTH OF THE SECTION LINE AS MOVING THE SECTION 1.5 ON THE SECTION LINE AS MOVING THE SECTION 11. SO I DECIDED TO END THE ROAD SURVEY AT THAT POINT ARE NAD "83 ("91) GRID APPROXIMATION OF GRID SECTION 14. SO INCOME SECTION 15. SO INCOME

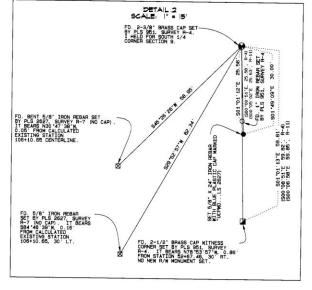
- FOUND OR SET SECTION MONUMENT AS NOTED ON INDEX SHEET O FOUND 5/8" IRON REBAR WITH YELLOW PLASTIC CAP MARKED "UMA. CO. RD. DEPT. .. LS2627" SET IN SURVEYS R-5, R-5, AND R-7 UNLESS OTHERWISE NOTED. POSITION HELD TO DETERMINE EXISTING R/W LOCATION.
- ☑ FOUND 5/8" IRON REBAR WITH YELLOW PLASTIC CAP MARKED
 "UMA. CO. RD. DEPT. . . LS2627" SET IN SURVEYS R-5, R-6,
 AND R-7; POSITION NOT HELD FOR R/W LOCATION. SEE

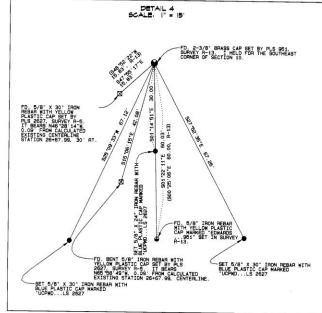
 DETAILS ON SHEET 5.
- FOUND 2-3/8" OR 2-1/2" BRASS CAP WITNESS CORNER AS NOTED.
- A FOUND RAILROAD SPIKE SET IN SURVEY R-5 OR R-6. POSITION HELD TO DETERMINE EXISTING R/W LOCATION.
- → FOUND 5/8° IRON REBAR WITH YELLOW PLASTIC CAP MARKED "EDWARDS.". 351° SET IN SURVEYS R-13, R-14, OR R-15 AS NOTED IN TABLE ON INDEX SHEET.
- SET 5/8" IRON REBAR WITH BLUE PLASTIC CAP MARKED "UCPRD. .LS 2627". MONUMENTS ON CENTERLINE ARE 24" IN LENGTH; MONUMENTS ON 7/M LINES ARE 30" IN LENGTH H.
- & CALCULATED POINT ONLY; NOTHING FOUND OR SET.
- POWER POLE
- TELEPHONE PEDESTAL
- ∅ IRRIGATION VALVE

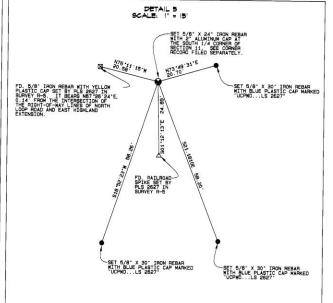
B, G, C FOUND MONUMENT AS DESCRIBED IN TABLE ON INDEX SHEET EDGE OF ROAD

RENEWS 12/31/2012

- EXISTING R/W LINES









120

NAD '83 ('91) STATE PLANE COORDINATES - NEW CENTERLINE STATIONS

REGISTERED PROFESSIONAL LAND SURVEYOR

Day 1. John 100 PROFESSIONAL LAND SURVEYOR

GARY P. POBERTS 2621 NEW STATION NORTHING FASTING 177+13.85 8, 547, 228.19 184+87.93 8, 548, 002.09 SCALE 1"=60



LEGALIZATION SURVEY FOR UNTY ROAD NO. 1198 - EAST HIGHLAND EXTENSION COUNTY ROAD NO. 1172 - KOSMOS ROAD DATE OF SURVEY: SEPTEMBER, 2011 SHEET 5 OF 5

UMATILLA COUNTY ROAD DEPARTMENT

2011 5760426

AFTER RECORDING RETURN TO:

David Wm. Hadley Attorney At Law 130 SE 3rd Street Hermiston, OR 97838

RECEIVED

MAR 1:4 2011

UMATILLA COUNTY RECORDS

2011-5760426

61.00 Office of County Records

2011-5760426

This instrument was received

in the record of instrument

State of Oregon

and recorded on

83-14-11 at 11:55

code type DE-EAS

Instrument Number

ACCESS EASEMENT

This agreement is made this day of March, 2011 by and between Windblown Ranch, Inc., an Oregon corporation ("Grantor") and H.T. Burns, Inc., an Oregon corporation ("Grantee").

RECITALS

A. Grantor owns the following real property (hereinafter "Grantor Property"):

Section 15, Township 4 North, Range 29, E.W.M., Umatilla County, Oregon.

- Grantee owns real property located in Section 10 more fully described in that certain Bargain and Sale Deed between H.T. Burns and Alice Burns, as Grantors and H.T. Burns, Inc., an Oregon corporation, Grantee, recorded on July 30, 1974 in Book 339, Page 313, Instrument No. 1974-361538, Office of County Records, Umatilla County, Oregon, and in that certain Warranty Deed from Farm Credit Bank of Spokane as Grantor to H.T. Burns, Inc., Grantee, recorded March 9. 1990 in Reel 190, Page 226, Instrument No. 1990-152806, Office of County Records, Umatilla County, Oregon (hereinafter "Grantee Property").
- Grantee desires to acquire a nonexclusive access easement over a portion of the Grantor Property described below as the easement for the benefit of the Grantee Property.
- The purpose of this easement is to enable Grantee to cross a strip of Grantor's land as described below for Grantee's access to and from East Highland Extension, a county road.

AGREEMENT

Easement Granted: Grantor hereby grants unto Grantee a nonexclusive access easement over and along the full width and length of the premises described below:

> The strip of property described on Exhibit "A" attached hereto and by this reference incorporated herein.



2011-5760426 2 of

The easement location is shown on the map marked Exhibit "B" attached and by this reference incorporated herein.

This easement shall run with the land and is binding upon Grantor's and Grantee's successors, assigns, administrators, representatives, and heirs.

- 2. <u>Easement Appurtenant</u>: The easement granted herein is appurtenant to the Grantee Property.
- 3. <u>Benefitting Property</u>: The easement is for the benefit of all or any portion of the Grantee Property and all owners or lawful users of all or any portion of the Grantee Property, including, without limitation, Grantee, its employees, independent contractors, guests and invitees, except as otherwise provided in this document.
- 4. <u>Type of Use</u>: This easement may be used to provide pedestrian, vehicular, and farm equipment access for the benefit of the Grantee Property over and across, and through the easement area of the Granter Property.
- 5. <u>Grantor's Reserved Rights</u>: This easement is for the nonexclusive benefit of the Grantee Property, and Grantor expressly reserves: (a) the right to use the easement for all lawful purposes jointly and in common with Grantee for the benefit of all or any portion of the Grantor Property, and (b) the right to confer access rights over the Grantor Property (including the easement) in favor of any other person or property, whether or not adjacent to the Grantor Property.
- 6. <u>Duration</u>: The easement shall continue until such time as Umatilla County completes an anticipated legalization process, the purpose of which is to realign the East Highland Extension right-of-way so that it abuts the southern boundary of the Grantee Property which, upon completion of the legalization process, will eliminate the necessity for this easement. At such time as the legalization process is complete Grantee, at Grantee's expense, shall prepare, execute, and cause to be recorded a document suitable to clear this easement from the public records.
- 7. <u>Grantor Not Liable</u>: Grantee shall defend, indemnify and hold harmless Grantor from and against any loss, claim or liability arising out of or attributable to use of the easement by Grantee or any other party, or to the condition of the easement or the Grantor Property. Grantor shall have no liability to Grantee or any third party for any injury, loss, or damage caused by third parties or for any condition of the easement or the Grantor Property.

AGREED to on the date and year written above.

Grantor:

WINDBLOWN RANCH INC. an Oregon corporation

Ву: 🚺

hester J. Prior, President

Grantee:

H.T. BURNS, INC.,

an Oregon corporation

Howard T. Burns, President

PAGE 2 - ACCESS EASEMENT

STATE OF OREGON))ss.		
		2011-5760426	3 of 5
County of Umatilla)		•

This instrument was acknowledged before me on March _______, 2011 by Chester J. Prior as President of Windblown Ranch, Inc. an Oregon corporation.


Notary Public for Oregon
My Commission Expires: 12/15/1/



STATE OF OREGON)
)ss
County of Umatilla)

This instrument was acknowledged before me on March 1, 2011 by Howard T. Burns as President of H.T. Burns, Inc., an Oregon corporation.

Notary Public for Oregon
My Commission Expires: 12213



PREPARED BY:

David Wm. Hadley, OSB No. 81252 Attorney At Law 130 SE 3rd Street Hermiston, OR 97838 burnswindblownessement/324



Edwards Surveying P.O. Box 763 Hermiston, OR 97838 541-567-3336

2/22/11

PRIOR TRIANGLE NORTH OF EAST HIGLAND EXTENSION 0.39 ACRES, MORE OR LESS

That portion of the of the North Half of Section 15, T 4 N, R 29 E, Willamette Meridian, Umatilla County, Oregon, being described as follows: Beginning at the northeast corner of said Section 15 and running; thence S 0° 25' 06" E along the east line of said Section 15 a distance of 10.25 feet to a point on the north right of way line of County Road #1198 as it is shown on a 1996 road legalization survey by Roberts (CS #96-202-C); thence S 89° 14' 35" W along said right of way line 12.00 feet to a 5/8" iron rebar; thence continuing along said right of way line S 89° 36' 37" W 782.23 feet; thence continuing along said right of way line S 89° 47' 21" W 715.13 feet; thence continuing along said right of way line S 89° 38' 25" W 714.12 feet; thence continuing along said right of way line S 89° 41' 01" W 848.39 feet; thence continuing along said right of way line S 89° 42' 31" W 94.80 feet to a 5/8" iron rebar driven on the north line of said Section 15; thence N 89° 29' 35" E along said north line 3166.67 feet to the point of beginning.

EXHIBIT A

