## UMATILLA COUNTY PUBLIC WORKS DEPARTMENT

# ROAD STATUS REPORT NORTH FORK MCKAY CREEK ROAD

COUNTY ROAD NO. 1049

MARCH, 2016

## TABLE OF CONTENTS

| DESCRIPTION                                      | PAGE NO. |
|--|----------|
| REPORT   | 1,2      |
| AERIAL VIEW                                      | 3        |
| ROAD #639 FIELD NOTES, VIEWERS REPORT            | 4,5      |
| ROAD #639 PLAT                                   | 6,7      |
| ROAD #639 ROAD NOTICE                            | 8        |
| ROAD #639 FINAL ORDER                            | 9,10     |
| ROAD #640 PETITION                               | 11,12    |
| ROAD #640 FIELD NOTES                            | 13,14    |
| ROAD #640 PLAT                                   | 15       |
| ROAD #640 FINAL ORDER                            | 16       |
| ROAD #823 PETITION                               | 17       |
| ROAD #823 VIEWERS REPORT                         | 18       |
| ROAD #823 ROAD NOTICE                            | 19       |
| ROAD #823 PLAT                                   | 20       |
| ROAD # 823 FINAL ORDER                           | 21,22    |
| ROAD #823 (P-1) TRANSFER PLAT                    | 23       |
| 1981 CORRESPONDENCE-B.I.A. TO COUNTY             | 24,25    |
| 1982 CORRESPONDENCE-COLINTY TO CONGRESSMAN SMITH | 26-28    |

### NORTH FORK MCKAY CREEK ROAD STATUS REPORT

### **GENERAL**

The Umatilla County Board of Commissioners received a gate installation request at their October 21, 2015 Board Meeting from Rod Anderson and other property owners to install a gate across North Fork McKay Creek Road. The Commissioners moved and seconded a motion to have County staff look into the possibility of vacating the road. Research found that the portion of the road from the northerly right-of-way line of County Road No. 1050, McKay Creek Road to the east line of the Umatilla Indian Reservation in Section 1, Township 1 South, Range 33 E.W.M., was never legally established and the County has no legal jurisdiction over the road. A portion of the road is situated on land still owned by the Federal Government (Bureau of Indian Affairs) and a portion of it runs across property owned by Rodney and Roberta Anderson.

### HISTORY

In 1908, Road No. 639 was established (see attached documents). It began at a point on the line between Sections 1 and 12, Township 1 South, Range 33 E.W.M. on the south line of the Umatilla Indian Reservation and ran southeasterly for approximately 6 ½ miles to a point on the line between Sections 22 and 27, Township 1 South, Range 34 E.W.M. The road is now a portion of County Road No. 1050, McKay Creek Road, though all of the road from its intersection with the south line of Section 19, Township 1 South, Range 34 E.W.M. was vacated in 1991. Also in 1908, Road No. 640 was established (see attached documents). It began on the line between Section 1, Township 1 South, Range 33 E.W.M., and Section 6, Township 1 South, Range 34 E.W.M. on the east line of the Umatilla Indian Reservation and ran northeasterly and easterly for approximately 3 miles to a point near the center of Section 28. The road is now a portion of County Road No. 1049, North Fork McKay Creek Road.

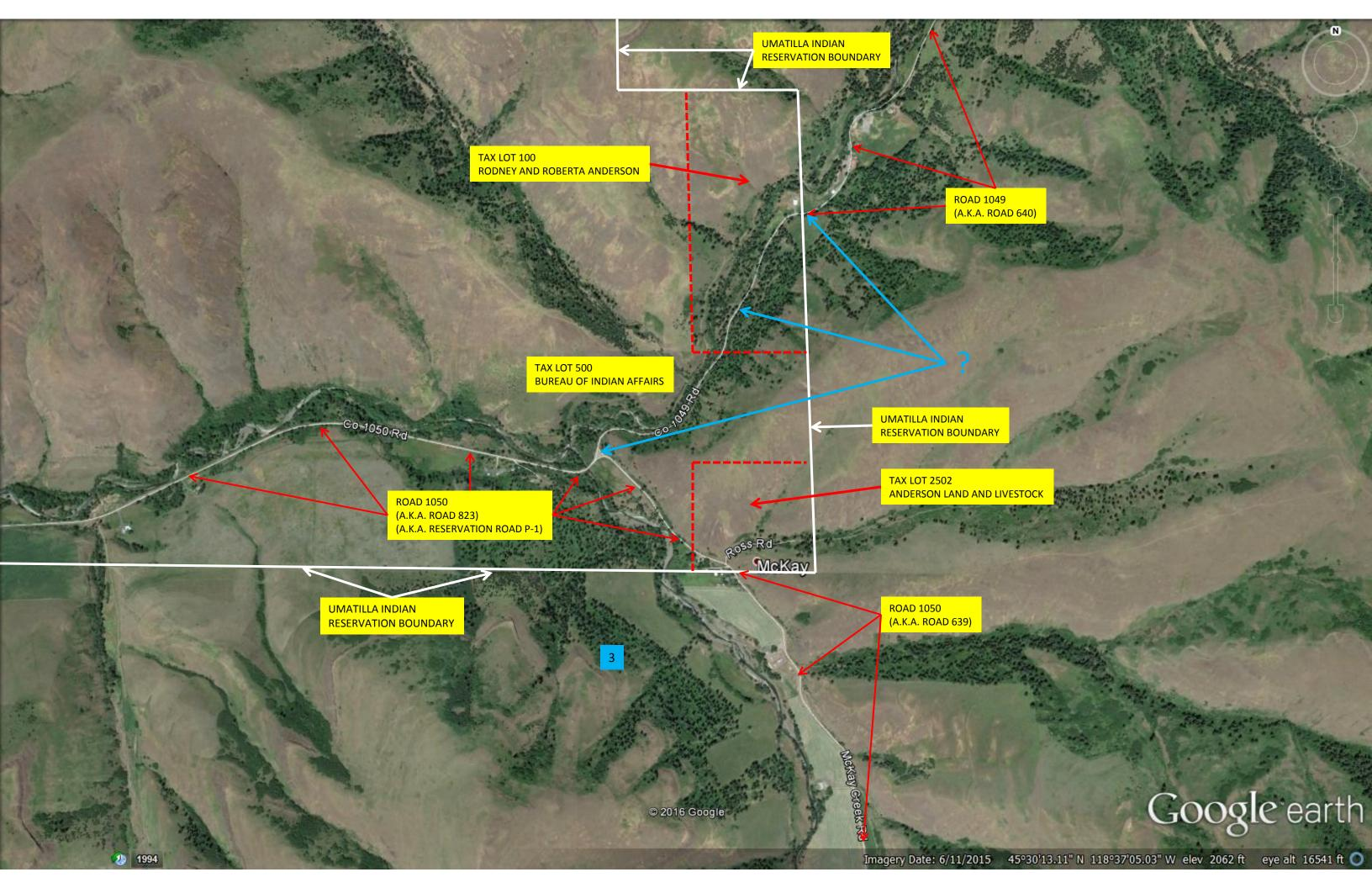
In 1922, Road No. 823 was established from what is now the intersection of the north-south line between Sections 9 and 10 in Township 2 North, Range 33 E.W.M. with Mission road south and southeasterly to a point on the line between Sections 1 and 12, Township 1 South, Range 33 E.W.M. on the south line of the Umatilla Indian Reservation at which point Road No. 639 began (see attached documents). A portion of Road 823 was accepted and improved by the Bureau of Indian Affairs in the 1950's and then transferred back to the County in 1962 (see transfer plat). This portion is also known as Reservation Road P-1, a portion of which includes Mckay Creek Road from its intersection with Sumac Road easterly and southeasterly to a point on the south line of the Reservation at the beginning of Road No. 639.

In 1981 Umatilla County received a letter (see attached) from Philip Sanchez, Superintendent for the U. S. D. I. Bureau of Indian Affairs, outlining a number of roads across the Reservation for which rights-of-way were not authorized. County Road No. 1049 was one of them. In 1982 Michele Hallman, Umatilla County Counsel, wrote a letter (see attached) to Congressman Denny Smith indicating that County staff could find no records for Road No. 1049 (among others) and requested he introduce legislation to establish the validity of the roads. This is the last correspondence on file in the road records and no other records have been found.

#### ISSUES

At some point a right of way will need to be established across the Bureau of Indian Affairs property (Tax Lot #500, Map 1S 33) giving legal access to Tax Lot #100 (Map 1S 33), Tax Lot #1401 (Map

1S 34), and Tax Lots #6100 & #6101 (Map 1N 34). A right of way or easement will also need to be established across Tax Lot #100 (Map 1S 33) to provide access to Tax Lot #1401 (Map 1S 34) and Tax Lots #6100 & #6101 (Map 1N 34). A survey has been done by the Public Works Department to provide descriptions of the road.



```
Commencing at a point bet secs 1 & 12 Tp 1 S. R. 33E 11° Dist. West from the NE corner of Sec. 12 Tp 1 S. R. 33 EWM stone in place I marked R 639 on W face thence S40° E 280 chs dist

" S 43° E 895 " 1175
                                            1175
            **
                 S 47°
                           E 485
                 s 6°
                           E 460
E 393
                                            2120
                 s 36°
                                            2513
                 S 2°
S 32°
                                            2993
                           B 480
            11
                                            3278
                           E
                              285
            11
                 S 35°
                           E
                              705
                                             3983
            11
                 S 51°
                           E
                              200
                                            4183
            11
                 S 26°
                           E 225
E 437
                                            4408
                S 12°
                                            4845
                S 30°
                           E 530
                                            5375
                 S 14°
                           E
                              275
                                            5650
                 s 16°
                           E 595
                                            6245
                S 410
                           E
                              750
                                            6995
                S 8°
                           E 275
                                            7270
                S 26°
                           E
                             250
                                            7520
                S 20°
                          E 480
                                            8000
                                                   post to right -- marked IM.
                S 20°
                          E 250
                S 21°
                              780
                          W
                                            1030
                S 3°
S 13°
                          W 415
                                            1445
                           E 515
                                            1960
                S 16° 30'E 480
                                            2440
                S 7°
S 2°
                          E 1210
                                            3650
                          W 810
                                            4460
                S 15°
                                            5610
                          E 1150
                s 16°
                          E 490
                                            6100
                          E 275
W 155
                                            6375
6530
                S 42°
                S 17°
                S 12°
                          E 445
                                            6975
                S 33°
                                            8000
                          E 1025
                                                    a stone in place 2' to right Mark. 2 M.
                S 42° 30'E 290
                S 14°
                          W 175
                                             465
                S 52°
                          E 700
                                            1165
                S 29°
                          E 900
                S 10°
                          E 1460
                                            3525
                S 15°
                          E 2610
                                            6135
                                                   centr sec 32 rds W
                s 26°
                          E 460
                                            6595
                s 36°
                          E 405
                                            7000
                          E 690
E 310
                                            7690
                S 18°
                S 30°
                                            8000
                                                  post to right 20' marked 3 M.
                S 30°
                          E 1540 chs Dist
                S
                              320
                                            1860
           11
                S 40°
                          E 460
                                            2320
                S 29°
                              700
                                            3020
                                                  creek 75 lls wide Course NW
                            1210
                                            3530
                                            3890
                          E 360
                $ 70°
            11
                S 45°
                              280
                                            4170
                          E
                S 5°
                          E 150
                                            4320
                s 79°
                              305
                                            4625
                          N
                              225
                                            4850
                          E 312
E 565
                N 87°
                                            5162
            11
                N 77°
                                            5727
            11
                S 83°
                                                   creek 75' wide course NW
                          E 100
                                            5827
                                            6422
                              695
                S 61°
                           E 320
                                            6742
                          E 790
E 368
                s 75°
                                            7532
                N 85°
                                            7900
                N 72°
                          E 100
                                            8000 Post to right marked 4 M.
                N 56°
                          E 410
                                            590
1137
                S 57°
                          E 180
                                                  Dist
                N 84°
S 65°
S 76°
                          E
                             547
                          E 793
E 460
                                            1930
                                            2390
                N 82°
                          E 1640
                                            4030
                N 53°
                           E
                              550
                                            4580
                N 68°
                           E 150
                                            4730
                N 46°
                           E
                              580
                                            5310
                N 75°
                           E
                              590
                                            5900
                N 35°
N 67°
                          E 400
E 595
                                                  cross channels
                                            6895
                N 85°
                                            7080
                           E 185
                N 79°
                           E
                              920
                                            8000 pine to left marked 5 M.
                S 44°
                           E 265 chs
                                                    dist cross creek wuns West
                                            945
1205
                N 84°
                           E 680
                          E 260
E 215
                N 59°
                                            1420
                N 47°
                            200
                                            1620
                           E 255
                N 72°
                                            1875
                N 55°
                          E 405
E 160
                                            2280
```

2440

N 45°

t from on

Mark. 2 M.

```
Thence N 64° E
                              2820
                                   Schumanna gate
        .N 64°
                      495
175
                              3845
        N 31° E
                             4020
        N 49°
                       365
                             4385
        N 31° E
                             4535
                      200
                             4735
                                   cross creek runs NW
        N 51° E
                       430
                             5165
        N 56°
                      535
                             5700
        N 81° E
                       465
                             6165
        N 73°
               E
                      625
                             6790
        N 48°
               E
                      335
                              7125
        N 66°
                              7325
                                   cross creek runs SW
                      815
                             7940
        S 34°
                       60
                                  pine to left marked 6M.
        S 34°
                      215 chs
                E
                                   dist.
        S 75°
                E
                      490
                              705
        S 88°
                E
                     1400
                             2105
        S 70°
                E
                      455
                             2555
                                  cross Bosey Creek N
        S 78°
                E
                      360
                             2915
        S 74°
                      985
                             3900 cross Johnson creek NW
        S 57°
                E
                      270
                             4170
        S 74°
                E
                      250
                             4420
                             4620 R. T. a fir 10 inch diameter I marked R T 639.
        S 39°
                E
                      200
```

I hereby certify that the foregoing Field Notes of Road No. 639 as surveyed by me on the 25 amd 26 days of January 1908 are correct.

John W Kimbrell County Surveyor

REPORT OF BOARD OF COUNTY ROAD VIEWERS

IN THE MATTER OF VIWING, SURVEYING AND LAYING OUT COUNTY ROAD NO. 639. TO THE HONORABLE COUNTY COURT OF THE STATE OF OREGON FOR UMATILLA COUNTY. WE THE UNDERSIGNED Board of County Road Viewers, heretofore instructed to view,

survey and locate Road No. 639 submit the following report: Pursuant to an order of the Honorable County Court, we met at office of County Surveyor in Pendleton, on the 24 day of January 1908. We called to our aid

L C Rothrock Chainman J E Bennett Chainman Charles Halloway Flagman Elmer Hubbard Marker

who were by the surveyor each duly sworn. We viewd, surveyed and located said Road No. 639 as specified in our order. We find said route practicable and would most respectfully reommend the same be established as a public highway of Umatilla County, Oregon. The cost of construction would be an indefinite amount. The damage to property owners by reason of the location of said road would be nothing.

John W Kimbrell ) Board of County L C Rothrock ) Road Viewers, of ) Umatilla County, J E Bennett State of Oregon.

Approved and ordered opened Feb. 8, 1908 T P Gilliland, County Judge Horace Walker, County Commissioner. H B Lee, County Commissioner.

Filed Feb. 3, 1908 Frank Saling, Clerk By R. T. Brown, Deputy

### FIELD NOTES OF ROAD NO. 637.

Commencing at a paint 1241 feet East of the center of  $S_2^{\perp}$  Sec. 14, Tp 4 N. R. 28 E set post 30 feet North of Initial Point marked R. 637.

1870 chains West Thence 3870 R. T. Post 40' SW from Terminus marked R. T. North No. 637.

I hereby certify that the foregoing Field Notes are correct. John Kimbrell, County Surveyor

To all persons whom it may concern:

NOTICE IS HEREBY GIVEN that a petition will be presented to the County Court of the State of Oregon for Umatilla County, by the undersigned, who are freeholders in said county and state and who reside in the road district or districts where said road is to be laid out, at the November term, 1907, of said county court, to-wit: on Wednesday, the 6th day of November, 1907, at the hour of opening of said court, praying said court to lay out, locate and establish a county road in said county and state commencing, running and terminating as follows, to-wit: Commencing at a point on the section line between Sections One (1) and Twelve (12), Township One (1) South Range Thirty-three (33) E.W.M., thirteen (13) chains West of the Northeast corner of said Section Twelve (12), being near the McKay post office, socalled, in said county and state, thence continuing in a Southerly or Southeasterly direction up McKay Creek on the most feasible and practicable route for a public road and as nearly as practicable along the present traveled road, through the Northeast corner of said Section Twelve (12) and across the Southwest corner of Section Seven (7), and through Sections Eighteen (18) and Nineteen (19) in Township One (1) South Range Thirty-four (34) E. W. M., and crossing the Northeast corner of Section Thirty (30) in said last named township and range, to a point on the line between Sections Twenty-nine (29) and Thirty (30), said last named township and range, to a point fifty-three and one-third (53-1/3) rods South of the Northwest corner of said Section Twentynine (29), thence in an Easterly direction up said McKay Creek on the most practicable and feasible route for a road, still as nearly as possible along the route of the said pres-

ent traveled road, to a point on the line between Sections
Twenty-two (22) and Twenty-seven (27), Township One (1) South
Range Thirty-four (34) E. W. M. seventeen (17) chains East
of the quarter section corner common to said Sections Twentytwo (22) and Twenty-seven (27), said last named point being
the termination of said proposed road herein petitioned for
and said road to be forty feet in width.

THE COUNTY COURT OF THE STATE OF OREGON FOR UMATILIA COUNTY.

the opening county road No. 639 petitioned for by John M Wynn, et al

Now on this day this matter coming on regularly to be heard upon the report of the board of county road viewers heretofore instructed at the January 1908 term of this Court to view, survey, stake, lay out and report upon said road No. 639 as follows: Commencing at a oint on the section line between sections 1 and 12 township 1 south inge 33 ewm 13 chains West of the NE corner said Section 12; thence unning in a southerly or South Easterly direction up Mc Kay creek on the most feasible and practicable route for a public road and as nearlynas practicable along the present traveled road through the N F corner of said Section 12 and across the SW corner of Section 7, and through sections 18 and 19 in TP/ 1 S. R. 34 EWM. and crossing the NE cor. of Sec. 30, said Tp and Range to a point on the line between Secs. 29 and 30 said Tp. and range 53 1/3 rods South of the IN corner said Sec. 29, thence in an Easterly direction up said Mc Kay creek on the most practicable and feasible route for a road to a point on the line between sections 22 and 27 Township 1 South Range 34 EWM. 17 chains East of the 1/4 section corner common to said Secs. 22 and 27, and to be 40 ft wide as a county road for final hearing, the same having been publicly read on two different days of the same term of court, to-wit: Having been publicly read the 1st time on Feb. 6, 1908 and public read the 2nd time on Feb. 8, 1908. Said Board of County Road Viewers having reported favorably and recommended the establishing of said road as a county road, and the plat and field notes being on file and certified to by the surveyor appointed to survey the same, and it appearing to the court that said road would be of sufficient public utility, it is hereby ordered that said report of the board of county road viewers be accepted and the plats and Field notes be recorded in the Redord of Plats and Feild Notes of Umatilla County

and the Road Supervisor through whose district or districts said road runs be and he is hereby ordered and instructed to open said road for public use.

TPHILLEONI County Judge

Bharace Walke Scounty Com

County Com

IN THE COUNTY COURT OF THE STATE OF OREGON FOR UMATILLA COUNTY.

In the Matter of the Application

of

Allen Rhodes et al for the Location and Establishment of a County Road. PETITION.

To the Honorable, the above entitled Court:

We, the undersigned, your petitioners, all of whom are freeholders within Umatilla County, State of Oregon, and who reside in the road district where the hereinafter described road is to be laid out and located, respectfully petition your honorable body to cause to be laid out, located and established a county road in the County of Umatilla and State of Oregon, commencing, running and terminating as follows, towit: Commencing at a point on the line of the Umatilla Indian Reservation, eighty rods South from the Northwest corner of Section Six (6) Township One (1) South Range Thirty-four (34) E. W. M. in said county and state, thence Easterly and Northeasterly across the Oberg premises, socalled, about eighty (80) rods, to a point on the base line between sections Six (6) in Township One (1) South Range Thirty-four (34) E. W. M. and Section Thirty-one (31) in Township One (1) North Range Thirty-four (34) E.W. M., on present traveled road, and thence along said present traveled road Northeasterly an the

30

11

12

13

14

15

16

17

18

20

21

91

25

26

27

28

29

31

11

South bank of Ant North fork of McKay Creek to a point on said road near the dwelling house on the S. L. Morse place, so-called, thence still in the same direction over a point of land and thence again along said South bank of said creek along the present traveled road in a Northeasterly direction about two and one-half miles to that point thereon which is nearest to the center of Section Twenty-eight (28) Township One (1) North Range Thirty-four (34) E. W. M said proposed road to be about three and a quarter miles in length and as near as practicable to traverse the line of an existing road which is in use but which is not a county road, said last named point being the termination of said proposed road herein petitioned for, and said road to be forty feet in width; and thus will ever pray.

Name.

Allen Dhodes David Horne

Other Hoper Joseph Rothlin

Garlo Glerg L. Dunn

Chillis Per

Gal Myers

J. Allendond B. Hubbard

Dated September 21st, 1907.

1

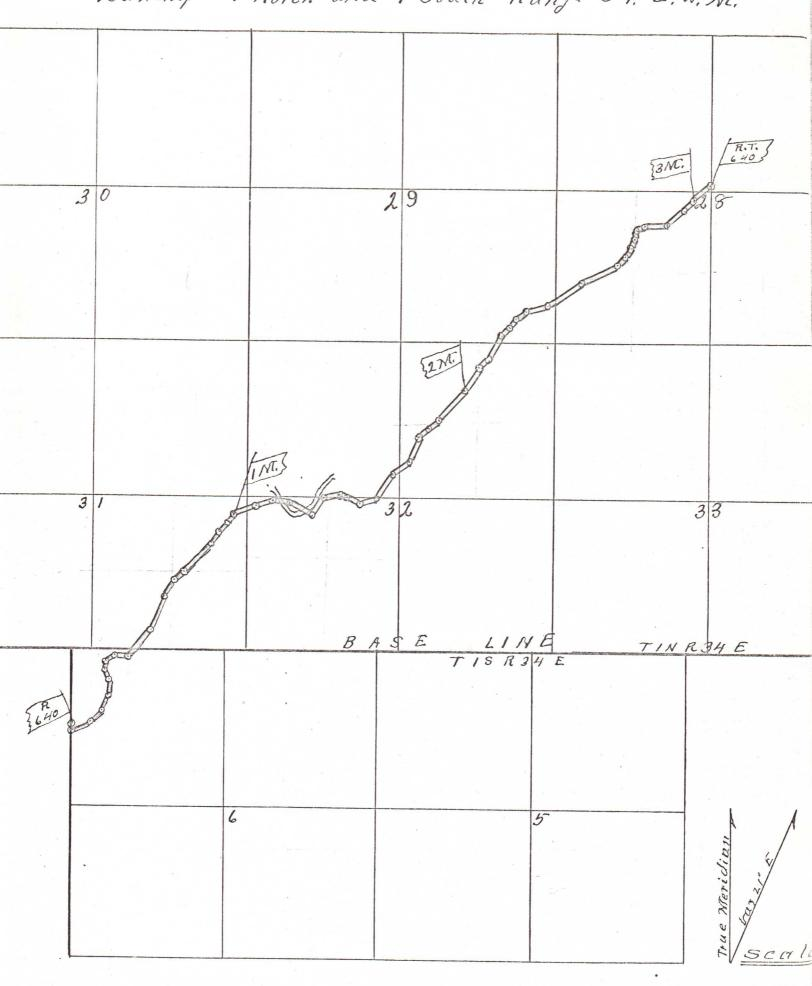
NO

## Field Notes of Fordal No. 640

| and the state of t | Commencing              | at a pr   | rint on Bang | e line 80 pro         | 6       |
|--|-------------------------|-----------|--------------|-----------------------|---------|
|  | Commencing South of the | NWCs      | rner Stear 6 | 1188346               | 1m      |
| -  | Set Stone at            | - initial | point marker | 1 6 6 40              |         |
| Annual September 1995  | Thence South            | ,         |              | A1.                   |         |
| Mary carbon debt of the Annual   | N610 E                  | 500       | 11 654       | AZ                    |         |
|  | " N42°6                 | 400       | 10.54        | A3                    |         |
|  | " N19°6                 |           |              | A 4                   |         |
| -  | " N 10 E                | 410       | 18-6 4       | A 5-                  |         |
| The Assessment of the State of  | · N 210 W               |           | 2096         | AG                    |         |
|  | " N 2° 6                |           | 2306         | A7                    |         |
|  | " N51 6.                |           | 2648         | 18                    |         |
| Andrewson and a second   | · N7506                 | 625-      | 3273         | X9                    |         |
| -  | , N40°6                 | 200       | 3 473 644    | V line bet more of o. | here    |
|  |                         | 910       | 4183         | A 10                  |         |
|  | The N 20°6              | 925       | 5/08         | : A 11                |         |
| -  | N 27°806                |           | 5-633        | AIZ                   |         |
|  | " N46° 6                |           | 5-95-8       | A 13                  |         |
|  | · N420 6,               |           | 7048         | 14                    |         |
| Constitution of the last   | r N3/° &.               | 370       | 7418         | A 15-                 | * *     |
|  |                         | 320       | 7738         | A 16                  |         |
|  | ,                       | 262       | 8000 Post    | right mortced 1.      | M.      |
|  | + N 6 C36 6             | 68-0      |              | A 18                  |         |
| -  | " N 43" 6               | 680       |              | A 19                  |         |
|  | " N 85° S.              | 460       | 1820 Close   | crede sw              | 120     |
| -  | 1 2706                  | 630       | 2450 CM      | 30 " 56"              | A 2/    |
|  | " N270 8                | 530       |              | to W/2 See 32,        | AZZ     |
| The same same of the same  | " N65° 6                | 420       | 3400         |                       | 4 23    |
| Marie agent of the Column Charles  | , 584° E                | 125       | 3525         | A                     | 24      |
|  |                         |           |              |                       | F 18 14 |

A 24 3525 thence ST6 6 3945 A 25-420 " N65 6 4425 A 2.6 480 N3506 5605 A 27 1180 N4706 A 28 520 6/25 N 180 6 500 6625-A29 N47° E A 80 6880 255 N 530 6 7130 A 31 250 A46° E 7980 A 32 850 N 3532 6 a pine to left marked 2 18 8000 20 N35°30' 6 A 33 690 dist-N66° 6 890 A34 200 N37° 6 15-40 A35-650 " N46°86 & 380 A 36 1920 " N350 E 270 2190 A37 " 14906 340 25-30 A38-" N71030 6 A39 655 3/85 1 N55° E A 40 1040 4225 · N620 8 1000 5225 A41 " N400 6 320 5-5-45-A 47 " N290 6 330 5875 A 43 N/80 6 A 44 250 6/25 « N6° 6230 A45-105-11 N580 B 6480 250 A 46 · #810° 6 7610 5-30 A 47 1 N50°E 7660 A 48 650 " N 37° 8 8 0 0 0 Pine 20 to right Morled 3 M 340 " X 49° 640 BT fine 20 feet to right I Morked & TNO 640 Thereby certify that the fregoing Field Notes of Brad 640 co more and by one on the 25th day of from 1905 John Whombell Eventy Surveyor

# Prat of Road No. 640. Townships I North and I South Range 34. E.W. N.



Now on this day this matter coming on regularly to be heard upon the report of the Board of County Road Viewers heretofore instructed at the January 1908 term of this

Court to view, survey, stake and lay out and report upon said Road No 640, as follows: Commencing at a point on the line of the Umatilla Indian Reser ation 30 rods South from the NW corner Sec. 5, Tp. 1 S R 34 Emm; thence Easterly and North Easterly acorss the Oberg premises so called about 80 rods to a point on the base line between Secs 5 Tp 1 g. R. 34 EMM., and Sec 31, T. 1 N. R. 34 EMM, on present traveled road; thence along said present traveled road Northeasterly on the Pour Bank of the North fork of Mc Kay creat to a point near the dwelling house on the continue place. so-called thence still in the same direction over a point of lam and thence again along sair South pane of said creek along the present traveled road in a North Easterly digection about 2 miles to that point thereon which is nearest to the center of Section 25, Tp. 1 W. R. 34 EWM and to be 40ft vide as a county road for final hearing.

The same having been publicly read on two different days of the same term of Court, to-wit: "aving been publicly read the 1st time on Jeb. 3, 1504 and publicly read the and time on Jeb. 8, 1908 and the Board of Courty Road Viewers having reported favorably and recommended the establishment of said boad as a county road and the plat and field notes being on file and certified to by the surveyor appointed to survey the same, and it appearing to the court that said road would be of sufficient public utility, it is sereby ORDERED that said report be scepted and that the plat and field notes be reacrded in the Record of Plats and Field hotes for Unatilla County and that the Road Supervisor through whose District or Districts said road uns be and he is hereby ordered and instructed to open said road for public use. Then the damages are paid to Carl Oberg by the petitioners in the sum of 450.00.

In the matter of opening County Road No. 638 petitioned for by Newton Miller, et al.

Now on this day this matter coming on regularly to be heard upon the report of the Board of County Road Viewers heretofore instructed at the J muary 1908 term of this Court, to view, survey, stoke lay out and report upon will Rose Way For

June-good -1947

## To the Honorable County Court of the State of Oregon, for Umatilla County

WE THE UNDERSIGNED, your petitioners, who are freeholders of said Umatilla County, Oregon, and who reside in the road district, or districts, where said road is to be laid out, respectfully petition your honorable body to cause to be laid out, located, and established a County road in said County and State,

commencing, running and terminating as follows, towit: Commencing at a point son the South side of the Old Oregon Trail highway where the North and south section line between Sections 9, and 10, Twp. 2 N.R. 33 East crosses said highway and running thence South 6 and 4 miles, more or less, to the corner of. Sections 9, 10, 15 and 16, Twp. 1 N. R. 33 E.W.M.; thence West one mile to the corner of Sections 8, 9, 16 and 17 of the same Twp. and Range; thence South 2 5/8 miles along the Section line to the top of a hill on the North and South line between Sections 28 and 29; thence following the line of the present road as it is now platted and approved by the United States Government across Sections 28, 29 and 33 of Twp. 1 North, Range 33 E.W.M.; thence across Section 5, Twp. 1 South Range 35 E.W.M. to the East bank of McKay Creek; thence following up McKay Creek along the most practicable and feasible route for a road through Sections 4, 3, 2 and 1 to the corner of Sections 1 and 12 in Twp. 1 South, Range 33 East on the Twp. line between Twps. 33 and 34, E.W.M., and there terminating at the last named point.

said road to be sixty (60) Feet wide.

We respectfully show that there is a public necessity for said road, in that, said road will reach the post office on McKay Creek and will accommodate and it is actually necessary for the accommodation and use of a great number of settlers along said road and for ingress and egress for a large number of settlers residing South of the termination of said road.

And your petitioners will ever pray, etc.

Dated this 17th day of June 1922 A. D.

| NAMES /          | NAMES             |
|------------------|-------------------|
| Em Wright        | Doyden + Thompson |
| I'D'OWEL         | Storie & Ritner   |
| I a m. Isaac     | Horbert Thompson  |
| Thomas Thompson  | JR Thompson       |
| LB Lego          | 6 an ambasyen     |
| A. C. Baker.     | Met Uniterizer    |
| Downied Hooms    |                   |
| " a Malarica     | A                 |
| & SI saac        |                   |
| Swants anderson  |                   |
| Buy Home!        |                   |
| John Handrickson |                   |
|                  |                   |
| 747              |                   |



## WESTERN AUTO CO., INC.

CULP PLAN ASSOCIATED STORE NO. 387
cor cottonwood and water Sts.
Pendleton, oregon

REPORT OF BOARD OF COUNTY ROAD VIEWERS.

In the Matter of the Viewing of the County Road petitioned for by C. M. Wright, et al, commencing at a point on the south of side of the Old Oregon Trail, where the N & S. Section line between Sec. 9 - IO, Tp. 2 N, R. 33 E.W.M crosses said Highway, and known as Road No. 823.

TO THE HONORABLE COUNTY COURT OF THE STATE OF OREGON FOR UMATILLA CO.

We the undersigned Board of County Road Viewers heretofore instructed to View the said road; report as follows;

We met at Pendleton, Oregon on the 5th day of Aug. 1922, and the Viewers having Qualified we proceeded to View the said road.

We find that the road is all ready opened and established and has been traveled for a good many years so the cost of opening the road will be nothing and as it has been established and traveled the damages to the owners of the land over which the said road is located willbe the sum of nothing.

Therefore we most respectifully recommend that this road me made a Public Highway of Umatilla County, Oregon. as the Public will be benefited in our opinion by making it such.

when & Very (Board of County

( Road Viewers for


( Umatilla County.



## ROAD NOTICE

## TO ALL PERSONS WHOM IT MAY CONCERN:

| Notice is hereby given that a petition v   | will be presented to the County Court of the State of Ore-   |
|--|--|
| gon, for Umatilla County, by the Undersig  | ned, who are freeholders of said County and State, and re-   |
| side in the road district or districts of the  | e hereinafter described route for a County road, at the  |
| August term, 1922 , of said C  | ounty Court, to-wit: On the 2nd day of Aug. 19.22  |
| praying said Court to lay out, locate and  | establish a County road in said County and State, com-   |
| mencing, running and terminating as foll   | ows, to-wit: .commancing at a point on the Sout  |
| Ine between Sections 9, and and running thence south six to the corner of sections 9, thence west one mile to the same township and range; the section line to the top ween Sections 28 and 29; the as it is now platted and appearross sections 28,29 and 33 section 5, Township 1, south Creek; thence following up M feasible route for a road to sections 1 and 12 in Township line between townships 33 and last named point, said road   | Highway, where the North and South section 10, Twp. 2 Nr. 33 East crosses said highway and three quarters miles more or less.  10, 15, and sixteen Twp. 1 Nr. 33 E.W.M., corner of Sections 8-9-16- and 17, of the nee South two and five-eights miles along of a hill on the north and south line better following the line of the present road roved by the United States Government of Twp. 1 Nr. 33 E.W.M.; thence across range 33 E.W.M. to the east bank of McKay ckay Creek along the most practicable and brough sections 4-3-2-1, to the corner of p 1 south range 33 East on the township d 34 E.W.M., and there terminating at the to be 60 feet wide.  |
| Dated this 17th day of June  |  |
|  |  |
| C.M. Wright NAME   | P. Motanic NAME  |
| J.D. Owen  | E.S. Isaac   |
| A.M. Isaac   | Swante Anderson  |
| Thomas Thomason  | Roy Horn   |
| C.B. Isaac   | John Hendricksen   |
| R.C. Baker   |  |
| David Horn   | The state of the s |
| C. M. Habanan  |  |
| (1) 강하는 사람이 있다면 가입을 하는 것이 되었다. 그렇게 되었다면 가입을 다 되었다면 하는 것이 없다면 하는데 없다면 하는데 없다면 하는데 되었다면 되었다면 하는데 되었다면 되었다면 되었다면 되었다면 하는데 되었다면 되었다면 되었다면 하는데 되었다면 되었다면 되었다면 되었다면 되었다면 되었다면 되었다면 되었다면 |  |



IN THE COUNTY COURT OF THE STATE OF OREGON

FOR UMATILLA COUNTY.

In the Matter of County Road Petitioned for by C.M. Wright, et al, commencing at a point on the South side of the Old Oregon Trial Highway, where the North and South Section line between sections 9 and 10, Township 2 North, Range 33, E.W.M. crosses said Highway.

ROAD #823.

How on this day this matter coming on to be heard upon the report of the board of wounty road viewers heretofore instructed at the August, 1922 term of this court to view, survey if necessary, andreport upon said proposed road petitioned be as commenc ing at a point on the South side of the Old Oregon Trail Highway where the North and South Section line between section 9 and 10, Township 2 North Range 33, E.W.M., crosses said Highway and running thence South 6 3/4 miles more or less, to the corner of Section 9, ald, 15 and 16, Township 1 North, Range 33 E.W.M., thense west one mile to the corner of Sections 8, 9, 16 and 17 of the same township and range, thence West 2 5/8 miles along the section line to the top of the hill on the North and South line between Sections 28 and 29, thence following the line of the proposed road as it is platted and approved by the U. S. Government, across sections 28 and 29 and 33 of Township 1 North, Range 33 E.W.M., thence across Section 5, Township 1 South Range 33.E.W.M., to the east bank of McKay Creek, thence following up McKay Creek along the most pracitable and feasible route for a road through Sections 4, 3, 2, and 1, to the corner of Section 1 and 12, in Township 1 South, Range 33 E.W.M., on the township line between townships 33 and 34, E.W.M., and to be 60 feet wide for a county road for final hearing, the same having been publicy read on two different days of the same term of the Court, to-wit: Having been publicly read the first time on September 6 and publicly read the second time on September 7, 1922; said board of County Road viewers having reported favorably and recommended that said road be established as a county road, and that the damage sustained to the property owners by reason of establishment of said road will be

nothing.

And that the Court being of the opinion that said road will be of sufficient utility,

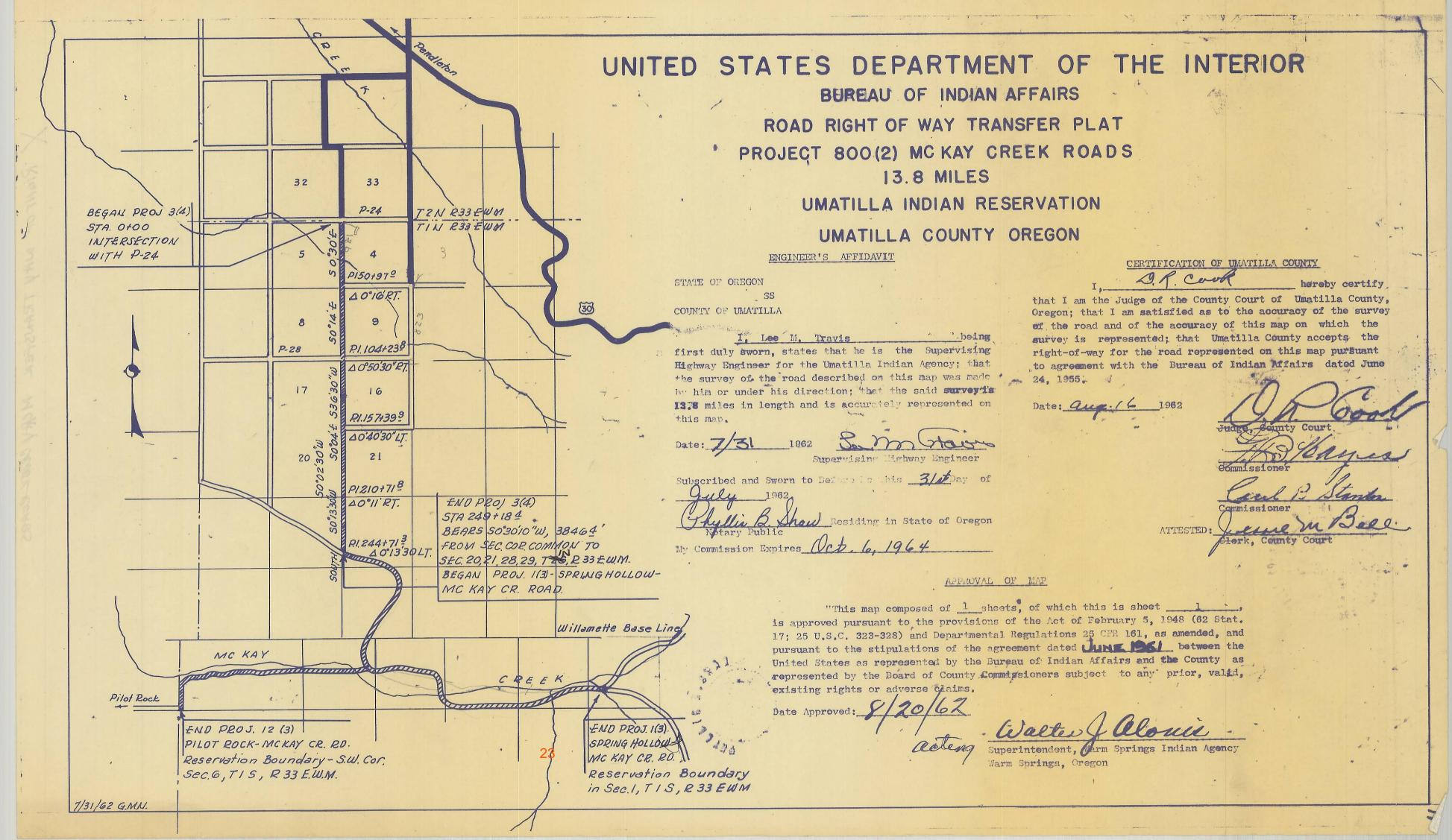
IT IS THEREFORE HEREBY ORDERED that said report of the board of County Road viewers be approved and that the plat be recorded in the record of proceedings of Umatilla County, and that the Roadmaster be and he is hereby ordered and instructed to open said road for public use.

Dated this 8th day of Sseptember, 1922.

County Judge.

County Commissioner.

County Commissioner.



bob Tenerola Bob Tenerola Locarda

IN REPLY REFER TO.

Land Operations



## United States Department of the Interior

### BUREAU OF INDIAN AFFAIRS

Umatilla Agency
Post Office Box 520
Pendleton, Oregon 97801

Board of County Commissions ATTENTION: Bud Draper Post Office Box 1427 Pendleton, Oregon 97801 MAR 1 3 1981

### Gentlemen:

The Bureau of Indian Affairs has recently been examining the validity and authorization of rights of way on the Umatilla Indian Reservation. It has been determined that various road right of ways exists. (See exhibit 'A' for road numbers as given.) Our records show that these rights of way are not authorized pursuant to appropriate federal statutes. Such unauthorized use, absent any showing of payment or other right, may eventually be determined to constitute trespass.

Before pursuing possible legal action, our counsel has advised us to call this matter to the attention of likely defendants. The purpose of this contact is therefore to determine whether any authority exists for the subject right of way which is not reflected in Bureau of Indian Affairs records. Absent any authority for the right of way, we are directed to refer this case to legal counsel for the Department of the Interior.

We would appreciate your contacting us with any information you may have with regard to this matter. The Agency Claims Coordinator for this effort is Dale Lingle and he can be contacted at ext. 457 276-3811 if you need additional information. In view of the Statute of Limitations (28 U.S.C. 2415), we are advised that documentation of these cases must progress in an expeditious manner. Unless you are able to respond by May 31, 1981, we will have to refer the case to the Office of the Regional Solicitor.

Your assistance is appreciated.

Sincerely,

ACTING Superintendent

Enclosure

116

Not Sisted 737 675 652 EXHIBIT 'A' ROAD NUMBERS UMATILLA COUNTY 01d No. New No. 872, 890% 855 912 P-25 927 775 868 367, 368, Public (825) P-4 788 208 825 **观**,美, 蚕, 萆 857 €6, 304, DEED 633 5 3 3 858 478 884-747 934 884, 821 NEW 371

Also any public right of way that exist within current reservation boundaries.

P-1

824, 644 NEW -640

870, 823, 639

Teletin (if available) - Final O' She (need)

25

MICHELE HALLMAN ATTORNEY AT LAW 221 SOUTH MAIN, SUITE NO. 3 PENDLETON, OREGON 97801 TELEPHONE (503) 276-1851 February 12, 1982

Congressman Denny Smith Congress of the United States 1207 Longworth House Office Building Washington, D.C. 20515

C (L

County Roads on the Umatilla Indian Reservation My File No. 001-017

Dear Congressman Smith:

I am the legal counsel for the Umatilla County Board of Commissioners. On behalf of the commissioners, I have been authorized to contact you regarding the following.

On April 7, 1981 the Umatilla County Board of Commissioners wrote to your office in an attempt to advise you of a problem that had arisen regarding certain County roads which were located on the Umatilla Indian Reservation. Enclosed is a copy of that letter for your reference.

In response to this letter, you contacted the Bureau of Indian Affairs in Washington, D.C. In their letter to you, which was undated but which we received on May 22, 1981, Mr. James H. Stevens, Acting Director of the Office of Trust Responsibilities stated that as part of a national program to uncover third-party damage claims actionable under the statute of limitations (28 USC 2415), the Bureau of Indian Affairs' Umatilla Agency Office undertook research to determine whether roads on the Umatilla reservation were properly acquired. Federal statute, specifically 25 USC 311-328, requires that proper rights-of-way be obtained for all such roads across federal land.

Mr. Stevens wrote further that the only practical manner in which a determination could be made regarding the proper authorization of these rights-of-way was to inventory all rights-of-way and identify those lacking the proper "clearances." Proper "clearances" were to be determined by the Umatilla Agency and the Portland area office's Title Branch. Then, if proper authorization for

Congressman Denny Smith February 12, 1982 Page Two

the roads still could not be found, County officials were to be contacted to check for any documentation in their possession.

Over the past six months, Umatilla County has conducted an extensive investigation to determine whether there existed proper authorization for the establishment of certain County roads on the Umatilla Indian Reservation which were questioned by the Bureau of Indian Affairs. I enclose a copy of the list of roads originally questioned by the Bureau of Indian Affairs. This list was submitted to the Umatilla County Board of Commissioners by Mr. Philip Sanchez, Acting Superintendent of the Umatilla Agency, and a copy of the cover letter is likewise enclosed for your reference.

After a thorough investigation by the staff of the Umatilla County Road Department, proper authorization could not be found for the following roads on the Umatilla Indian Reservation:

735 736 Curl-Homly 737 Pamburn 775 Eagle Creek 666 788 Crawford Hollow 825 Thornhollow 857 858 911 Meacham Creek 932 St. Andrews 934 Mission-St. Andrews-Frontage 939 Received from State 1049 North Fork McKay Creek 692 987 Goad-Peterson

Because the required authorization cannot be found for the above-named roads, Umatilla County would like to avert a possible lawsuit by the Umatilla Indian Reservation against the County for any or all of the following:

> (1) Money damages to compensate tribal members for the unauthorized use of the roads or trespass;

Congressman Denny Smith February 12, 1982 Page Three

- (2) Ejectment of the County; and
- (3) Any court-imposed requirement that users of the roads must apply to the BIA for rights-of-way to continue using the roads.

Therefore, in order to solve the problem of Umatilla County's lack of authorization for the establishment of the above-named roads, the Umatilla County Board of Commissioners requests that you introduce legislation which would have the following effect:

- (1) The law would bar any claims by the Umatilla Indian Reservation, any enrolled member of the reservation or the United States government for money damages, ejectment or any other remedy based on the County's unlawful use of the above-named roads;
- (2) The legislation would establish the validity of the above-named County roads and would obviate the need for any further, formal procedures to legalize their existence.

I hope that this request for legislation is sufficiently specific to enable your staff to begin work on the proposed bill as soon as possible. If, however, you have a need for further information, please do not hesitate to contact either myself or Mr. Carlos Van Elsberg of the Umatilla County Road Department, P. O. Box 1245, Pendleton, OR 97801 (Telephone 276-2962).

Very truly yours,
MICHELE HALLMAN

Michele Hallman

MH: jjc

Enclosures: cc of Commissioners' Letter cc of BIA Letter

cc: Mr. Don Murtha (w/enc) P. O. Box 13089 Salem, OR 97309

Board of Commissioners P. O. Box 1427 Pendleton, OR 97801

Umatilla County Road Department P. O. Box 1245
Pendleton, OR 97801