ROAD OFFICIAL'S REPORT ON WITHDRAWAL OF COUNTY ROAD STATUS FROM COUNTY ROAD NO. 908, SHORT MILE ROAD, AND COUNTY ROAD NO. 917, ISKUULPA CREEK ROAD

OCTOBER, 2011



Table of Contents Page No.	Description			
1,2Report				
3	Pertinent Statutes			
4	C. T. U. I. R. Correspondence			
5Notice to Property Owners				
6	Short Mile Road: County Court Order to Petition B. I. A. for Roads			
7-10	County Petition to B. I. A.			
11-14	Correspondence - B. I. A. Commissioner to Secretary of Interior			
15	Correspondence - B. I. A. to Superintendent of Indian School			
16-18	Correspondence – B. I. A. Commissioner to Secretary of Interior			
19	Correspondence - B. I. A. to Superintendent of Indian School			
20-22	County Court Order Establishing Roads			
23	Field Notes of Reservation Road No. 1 (#747)			
24	1931 Deed			
25,26	1965 Vacation Order			
27,28	1987 Agreement – B. I. A. and County			
28A	Order RD-1			
29	Ownership Map			
30	Iskuulpa Creek Road: Correspondence – B. I. A.			
31	County Court Order Establishing Road			
32-37	Plat of Road			
38	Ownership Map			

C

 \overline{Q}^{i}

.

History - Short Mile Road

3

The majority of Short Mile Road is a portion of Reservation Road No. 1 (also known as Old County Road No. 747). It was established by County Court Order on October 5, 1910. Research of road records shows that proper steps were followed in establishing the road as far as getting approval from the Bureau of Indian Affairs (Department of Interior). Supporting documentation is included in this report.

In 1931 a strip of ground was deeded to the County to connect the east end of the road with what is now Cayuse Road to the south. In 1965 the majority of this deeded right-of-way was vacated and the only portion that remains ends at the south lines of Tax Lots 1800 and 1900 owned by Steve Sohappy and Denise Calhoun, respectively. See ownership map at the back of this report.

In 1987 an agreement was entered into between the Bureau of Indian Affairs and Umatilla County where the road would be placed on the Indian Road System for the Umatilla Indian Reservation, reconstructed to a standard suitable to the County, and then transferred back to the County after reconstruction was completed. Umatilla County accepted jurisdiction of the road after reconstruction in 1990 (see Order RD-1 in this report). The road is currently in fair condition with some transverse cracking of the asphalt. Length of the road is approximately 1 mile. Right-of-way width is 60 feet.

History - Iskuulpa Creek Road

Iskuulpa Creek Road was established as County Road No. 911 (old number) in 1935 by County Court Order and named Squaw Creek Road (the name was changed in 2004). Again, it appears that proper steps were followed in establishing the road (see supporting documentation in this report).

Currently, the road has a graveled surface and is very narrow. In one area it has been partially washed out to the point where a single vehicle can barely get through. Length of the road is approximately 3.9 miles. Right-of-way width is 40 feet.

Reason for Proposed Withdrawal

The Confederated Tribes of the Umatilla Indian Reservation has requested that the two roads be transferred to them. The reasons stated are that Short Mile Road serves Tribal housing areas and infrastructure and Iskuulpa Creek Road represents access to an important area of the Reservation and that Tribal interests have become greater than the County's interests in these roads. It was determined that before jurisdiction of these roads could be offered to C.T.U.I.R. they must first be removed from the county road system. ORS 368.026(3) states that if a county governing body withdraws county road status from a portion of a county road, the road shall continue to be a public road.

Effects of Withdrawal from County Road Status

The effects of withdrawing county road status from these two roads should be minimal. They would still be public roads and the County has done minimal maintenance on them over the years. The majority of land abutting the roads, especially Iskuulpa Creek Road, is owned by the B.I.A., C.T.U.I.R., or Tribal members. C.T.U.I.R. states that if the roads are transferred to them, they are willing to take maintenance responsibility for them. Though this proceeding is only for the withdrawal of county road status from the two roads, it is related to the jurisdiction transfer to the C.T.U.I.R. and the notices sent to the abutting land owners and utility companies so state.

Recommendation

0

The Public Works Department recommends that county road status be withdrawn from the roads and jurisdiction be offered to the Confederated Tribes if no objections are received from area landowners or utility companies. **368.026 Withdrawal of county road status; report; notice; hearing.** (1) county governing body shall use the following procedure to withdraw county road status from a portion of a county road that is outside a city:

(a) The county governing body may initiate proceedings by having the county road official prepare a report stating reasons for the proposed withdrawal and the effects the proposed withdrawal may have on land abutting the county road proposed to be withdrawn.

(b) The county governing body shall fix a date for a hearing on the withdrawal.

(c) The county governing body shall provide for notice of the hearing on the proposed withdrawal to be served on owners of land abutting the portion of county road proposed to be withdrawn. Notice shall be served in the manner provided under ORS 368.401 to 368.426.

(d) Any interested person shall have access to the report prepared by the county road official under this section from a day not less than 20 days prior to the date of hearing.

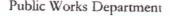
(e) At the hearing, the county governing body shall accept the report of the county road official prepared under this section and shall accept testimony from persons favoring or objecting to the proposed withdrawal.

(f) After completion of the procedures under this section, the county governing body may retain the portion of county road as a county road or may by order or resolution declare county road status withdrawn from all or part of the portion of the road under consideration.

(2) The withdrawal of county road status from any county road that is within a city is subject to ORS 373.270.

(3) If a county governing body withdraws county road status from a portion of a county road, the road shall continue to be a public road. [1981 c.153 §6]

Confederated Tribes





4641 mine Way Pendleton, OR 97801

www.ctuir.org email: info@ctuir.org Phone 541-429-7500 Fax: 541-429-7500

Date: September 28, 2011

To: Gary Roberts Surveying Foreman Umatilla County

Subject: Jurisdiction change on Short Mile Road, and Iskuulpa Creek Road

The Confederated Tribes of the Umatilla Indian Reservation (CTUIR) are interested in a change of jurisdiction on Short Mile Road (County Road 908) and Iskuulpa Creek Road (County Road 917). These two roads in particular are representative of local roads that the Tribes have an increasing interest in. Short Mile Road No. 908 serves Tribal housing areas and infrastructure, and we are currently building another housing area along this road.

Iskuulpa Creek represents access to an important area of the reservation. The Tribes are interested in controlling access to this area, as well as maintaining the road for long term access. There is a small washout on the road right now, and the Tribes are interested in fixing this problem.

We understand that County road maintenance and repair funds are limited just as they are here on the Reservation. Historically these roads have been maintained by Umatilla County but we feel that Tribal interests have become greater than the County's interests in these roads, and we are willing to take on the responsibility for them.

Cordially,

Tury Wacht

Terry L Warhol Public Works Director, CTUIR

Treaty June 9, 1855 ~ Cayuse, Umatilla and Walla Walla Tribes

PUBLIC NOTICE

Notice is hereby given that the Umatilla County Board of Commissioners has initiated proceedings for the withdrawal of county road status from County Road No. 908, Short Mile Road, located in Sections 10 and 11, Township 2 North, Range 33 E. W. M. and County Road No. 917, Iskuulpa Creek Road, located in Section 36, Township 3 North, Range 35 E. W. M. and Sections 1, 2, 11, 14, and 23, Township 2 North, Range 35 E. W. M., both of which are located on the Umatilla Indian Reservation

The Umatilla County Board of Commissioners, under authority of ORS 368.026 intends to hold a public hearing on the withdrawal of county road status from said roads on November 2, 2011, at 9:30 a.m. in Room 114, Umatilla County Courthouse, Pendleton, Oregon. Any persons wishing to be heard on this subject may attend this hearing in person or submit to the Department of Public Works in writing or by e-mail any appropriate information for consideration by the Board of Commissioners, who subsequently will determine whether county road status shall be withdrawn from the roads and jurisdiction over the roads be offered to the Confederated Tribes of the Umatilla Indian Reservation. Any interested person may obtain a copy of the road official report on the proposed withdrawal by contacting the Public Works Department. Street address of the Public Works Department is 3920 Westgate, Pendleton, Oregon 97801. Phone # is 541/278-5424. E-mail address is groberts@co.umatilla.or.us.

Dated this 22nd day of September, 2011, at Pendleton, Oregon.

2

Gary Roberts, Surveying Foreman

In the Matter of the Causing Public Reads to be laid out and Established across the Umatilla Indain Meservation.

ORDFR.

IT IS ORDERED that the County Judge and County Commissioners of this county in their character as the county court sitting for the transaction of county business, do present a patition to the Honorable Georetary of the Interior of the United States asking him to cause to be laid out and established over and across the Umatilla Indian Reservation in this county five sertain public roads in accordance with the survey and plat thereof made by J. W. Kimbrell, County Curveyor, d ring the last _____ months, the field notes and plat of which surveys are this day laid before this Court, said patition to be in the form now presented to the Court and this day signed by the members there of in their official capacity, and to have the seal of the county affixed thereto by the clock and to be filed with the Indian agent in charge of the Indian Roservation aforesaid.

Dated this 5 M day of May, 1900.

Thulle Judge. Harac (Walker.

ATB Lee

Hon. R. A. Lallinger, Gereatry of the Interior, Tashington, D. C.

sir:

3

T. P. Gilliland, County Judge of Umatilla county, Oregon, and Horace Malker and H. E. Lee, County Commissioners of the said county, composing the County Court of said Umatilla County for the transaction of county business, in their character as such County Court and pursuant to order duly entered in the journal of said county Court, present this petition and application for the establishment of cortain public roads and highways over, through and across the Omatilla Indian Reservation in the State of Oregon, and in this connection and county Court shows:

1. That the said county Court of Unatilla county, Oregon, sitting for the transaction of county business, is composed of the said County Judge and said two county Consistioners, and under the laws of the State of Oregon they constitute the local read authorities of said Unatilla County, having the oxclusive control and management of all public reads and highways within the said county, and of all matters connected therewith.

2. That maid Unstills Indian Reservation is wholly within the boundaries of Unstills County, Orogon, which Heservation lies between the thickly populated parts of said county on the northwest, west and northwest sides thereof and the grazing and timbered lands in and around the mountainous districts of said county lying on the past of said meservation. The people living in the thickly populated parts of said county above monti and are engaged in farming and the raising of livestock coisfly, except such as reside in the incorporated towns of readleton, Adams, Atheun, Teston, Hebe and Pilot Nock; all of which towns, except Hebe, are in close proximity to the morthwestern, western and southwestern boundaries of said Reservation, and it is measure for the said livestock to be driven from said thickly populated districts, in going and returning from the summer ranges and grazing districts in the mountainous land on the east of said Reservation, over and across said Umatilla Indian Reservation; and a large number of farmers and ranchman living in said thickly populated portion of said county must continually cross and recross the said Mesorvation in hauling their supplies of wood for fuel from said mountainous districts. The Indiana who cultivate their lands on the said Reservation and the lessees of Indian lands who reside on the leased lands upon said Reservation constantly need and require established public highways in passing and repassing from their homes on said Reservation to market for their produce raised thereon in the towns above montioned on the northwestern, western and southwestern sides thereof, and to the warehouses on the same sides there of, where these Indians and lessoos must have their grain stored when the same is harvested. and they have constant use for such highways in the hauling of their grain and in the procuring of their supplies from said towns; and the said highways, if established, will be generally used and travelod by and become a great convenience to the citizens of sald Umatilla County, including the Indians who reside on said Meservation, and the establishing of such roads and highways is at this time a public necessity for those citizons.

- 2-

3

3. A map and plat showing the exact location in connection with the lines of the public surveys of the lands upon said Umatilla Indian Reservation of each one of the five proposed public roads is herewith presented. The width of each one of the said roads is to be sixty feat, which is the usual width of public roads in the state of Oregon, the laws of said state providing that all roads shall be sixty feat wide, unless by special order of the County Court sitting for the transaction of county business a different width is prescribed. The field notes showing the distances and course of each one

of said five proposed roads are also here to attached and made a part of this application and petition, said field notes being numbered from 1 to 5 inclusive to correspond with the number of the roads applied for. The longth of road No. 1 is $10\frac{1}{2}$ miles. The length of road No. 2 is $_{7\frac{5}{2}}$ miles. The length of road No. 3 is $11\frac{1}{2}$ miles. The length of road No. 4 is $_{4}$ miles. The length of road No. 5 is $13\frac{1}{2}$ miles; all of said lengths being within the Umatilla indian recervation.

-. 1-

4. The lands traversed by the proposed five roads have all been surveyed, and the proposed roads are made to follow the section lines as far as practicable, and in each instance where the proposed route of the road varies from the section line the departure therefrom in the survey thereof is made because of the nature of the ground there to avoid steep and precipitous hills and cliffs or to provent the erosaing of deep gullies and canyons. In no cale has any such departure been made from the section line except where the nature of the ground requires that it should be done.

5. The routes of the five reads above contineed, as surveyed and shown upon the plat accompanying this petition, are the routes that the Indians residing upon the Unstills Indian Reservation have usually adopted in traveling across the same for many years last past, but, owing to the fact that these reads have not been established as public roads by any authority, persons in crossing the Reservation have not always held therselves bound to follow these reads as the same are platted on said map; by allowing the roads to be established as public reads no land will be taken away from any of the Indians on said Reservation which has not already by the Indians and others been used for the purposes of a highway; but the establishing of said reads will have the effect of contining travel to the acknowledged highway and prevent traspass outside thereof and upon allotted lands adjacent thereto.

THERIFORE patitioners, as such County Court, pray that the Honorable Secretary of the Interior shall grant permission to the County Court of Unstills County, Oregon, for the opening, establishing and laying out of five (5) public roads and highways through, over and across the Unstills Indian Reservation, in the State of Oregon, in accordance with the five surveys and plats of proposed highways and roads hereinshove mentioned, each of such roads to be sixty feet wide.

This application is prepared and presented pursuant to order duly adopted in and by the county court of the State of Oregon for Unatilla County sitting for the transaction of county business on the $\underline{5 \text{ M}}$ day of Eay, 1909.

Respectfully submitted.

TP Lilliand county Julio. M. P. L.C. County Constantonor. 03 COU EY OFICON. Harace Walker

Public Roads.

Apr-1,1910.

The Honorable

The Secretary of the Interior.

I have the honor to inclose herewith certain papers in connection with the application of the County Court of Umatilla County, Oregon, for permission to establish public roads across Umatilla Indian lands. The application of the county authorities, accompanied by map and field notes, was forwarded by Special Agent Charles E. McChesney on May 17,1909, and on May 29,1909, the Office called upon him for a further report as to damages which would be caused to tribal and allotted lands, and also to say whether the matter had been brought to the attention of the Indians as required by the regulations. The subsequent correspondence shows that the Indians as a tribe would not give their consent to the establishment of the roads as public highways, although it appears that the roads have been in use for many years and that the location as given in the application deviates from the roads actually used in only a very few instances.

On March 15,1910, the Superintendent transmitted to the Office a communication signed by four of the Indians protesting against the opening of the roads. In this protest the Indians: say that they do not object to the whites using the roads nor to them crossing the reservation with cattle and sheep, if they use the Meacham road or the road on the west end of the reservation, provided they do not stop and camp with the stock while crossing the reservation, or if they will make the stops as short as possible. 'hey do object, however, to the opening of the road east of cayuse to the reservation line, because they fear it will be used chiefly by automobiles. On March 22, 1010, the Superintendent submitted a very full report regarding the roads, accompanied by a schedule snowing the Indian allotments cross and the amoun of damages which will be caused by reason of change of location from the roads IX how in use. On only two allotments are changes made. In one case, cayuse allottee No. 11, the Superintendent has fixed the damages at \$50.00, and in the other, Walls Walls allottee No. 402, at \$50.00 As no change is to be made in the location of the roads crossing the other allotments, the Superintendent does not believe that any damages should be assessed.

The Superintendent also reports that he and Dr. McChesney interviewed the Indians regarding the turning over of these reads to the county authorities, and that while the four Indians who signed the protest referred to above objected quite stronucurly, most of the others expressed no opinion and did not in any way oppose the opening of the highways.

The office does not believe that this protest should be seriously considered, and does not understand why the Indians should be willing for the whites to use the roads and at the same time object to turning them over to the authorities as public highways, when the harans themselves, no doubt, use the roads outside the reservation and pay no taxes to help keep them in repair. If the roads are established as public highways, they will be kept in better repair and their location will be definitely fixed, which will have the effect of confining travel to the acknowledged highways and prevent trespassing outside thereof and on the allotted lands adjacent thereto. In the pettion of the County Court it is set forth that in no case has a departure been made from the section lines except where the nature of the ground required it.

Regarding the two allotments where changes in the location of the roads are to be made, the Superintendent

-2-

reports that Walls Walls allottee No. 461 makes no objection and that Cayuse allottee No. 11 wishes the road to remain as at present. In this connection, however, the Superinttendent says that this particular section of the road as now used has been entirely submerged by flood waters of the Umatilla river this spring, making a relocation necessary.

The Superintendent also reports concerning another change which the authorities desire to make in the location just east of the industrial school form as shown on the blue print map. This change is to be made for the reason that the original location would divide an allotment and necessitate the payment of damages, and for the further reason that the ground at that point is very marsly. The proposed change is indicated on a smaller map submitted by the superintengent.

The Act of March 3,1001 (31 Stat. L., 1085) provides-

That the Secretary of the Interior is hereby authorized to grant permission, upon compliance with such requirements as he may deem necessary, to the proper State or local authorities for the opening and establishment of public highways, in accordance with the laws of the State or Territory in which the lands are situated, through any indian Reservation or through any lands which have been allotted in severalty to any individual Indians under any laws or treaties but which have not been conveyed to the sillottees with ruli power of allotation.

The Office believes that the Department

has makes ample authority under this law to permit the county authorities to assume jurisdiction over these roads, notwithstanding the objections of the indiana.

Instauch as the authorities have agreed to pay damages where the proposed roads deviate from the ways which have been traveled for many years; that the Indians have not objected to the general public using the

-3-

ronds (the only objections bein, raised to the establishment of the roads as public highways); and that the Superintendent and special agent &cChesney urge that the roads be turned over to the county authorities the Office respectfully recommends that the petition of the county court and the accompanying maps be approved supject to the regulations prescribed by the Department on august 2,1800, regarding the driving of stock across the recervation lands, so far as the roads applied for are identical with the trails referred to in the regulations.

It is also recommended that the schedule of damages, in duplicate, be approved, and that the Office be authorized to instruct the Superintempent to collect from the mathematics the mount representing damages to milotments across which it is proposed to change the focation of the ronas, and to pay the money to the milottees entitled thereto.

> Very respectfully, (signed) R. O. Valentine Commissioner.

Apr 2,1910. Approved: (sgd) Frank Pierce

First Assistant Secretary

DEPARTLENT OF INTERIOR OFFICE OF INDIAN AFFAIRS-WASHINGTON.

Public Roads

Apr-6,1910.

Edward L. Swart &lander,

Superintendent Umatilia Indian School, Pandioton, Gregon.

Sir:

Referring: Do your letter of Earch 32,1010, on April 2 the bepartment approved the application of the County Court of Unatilla County,Oregon, forwarded by special Agent McChesney with his letter of Eay 17,1000, for permission to establish public roads across Unatilla Indian lands, and the accompanying map as amended by the map transmitted by you on march 22.

The petition was approved subject to the regulations prescribed by the Department on August 2,1906, regarding the driving of stock across the reservation lands, so far as the roads applied for are identical with the trails referred to in the regulations; that is, the driving of stock must be confined to the original trails and subject to the same conditions as formerly.

The schedule showing damages to Cayuse allotment No. 11 and Walls Walls allotment No. 401 was also approved.

You are requested to collect from the county suthorities the sum of \$70.00 and apportion it to the allott-

There are inclosed a copy of approved Office Letter of April 1,1910, and a copy of approved schedule.

Very respectfully,

(signed) John Froms Jr. Acting Chief Land Division. July 27 1010

Umatilla Roads.

The Honorable

The Secretary of the Interior.

Sir:

On april 2,1310, the Department approved an application of the Foard of County Commissioners of Unstilla County, Oregon, for the establishmont of cortein public roads across the Umatilla Indian Reservation. The appliaution was approved subject to the regulations prescribed by the Department on August 2,1008, regarding driving of stock across the reservation lands. Subsequent to the promulgation of this approval, letters were received in the Office from the Jon. William R. Filis and hom. Jonathan Lourne, in which it was shown that the county authorities were not willing to accept the roads subject to the restrictions imposed by the Department. These gentlemen ware informed by the Office that it did not believe all these restrictions should be removed, but that it was willing to recommend to the Department the removal of the charge for crossing the Indian lands, providing the Indiana Would give their sensent. The matter was taken up with the Superintongent and he was instructed to circulate among the Indiana a petition addressed to the Department, requesting the removal of the charge. It was thought best to take this action rather than have him bring the matter before the tribal council, as previous efforts to have the council consent to the establishment of the roads as public highways had been unsuccessful, the influence of three or four or the order and sore influential Indiano having prevailed.

I have the honor to anchose a letter dated July 14, 1910, from the Superintendent transmitting a polition signed by tes addit initians requesting that such part of the requlations prescribed by the Department on August 3,1906, for the driving of stock perces the recorvation, which relates

-1-

to the payment of a charge for the privilege be revoked, but that the regulation providing for a written agreement between the owner of the stock and the Superintendent before ontering the reservation, and the entering into a good and sufficient bond with approved surveites to indemnify the Indians in ense of damage done by the stock be continued in force.

It appears that the petition has been signed by a majority of the adult Indians belonging on the reservation. The Superintendent recommends that the charge for the privilege of crossing the reservation with stock be removed, but that the reaminder of the regulations be continued in force, and says that if this be done the authorities will accept the roads. The Office respectfully recommends that bepartment approval of April 2,1010, be modified so as to revoke the enarge for driving stock across the reservation, maded in the regulations of August 2,1000, and that all other parts of such regulations remain in force.

There is also enclosed another communication, dated July 14,1010, from the Superintempent transmitting a potition signed by 96 adult logians on the reservation. requesting that the road running east from Cayuse, along the Umstills diver, to the east boundary of the concryption, be not turned over to the County of Unstille as a public road, for the reason that it is believed that the road will be used principally for automobiles, which the indians think would be dangerous to them. This road is one of these indicated on the map approved by the Department on April 2,1910. The Superintendent reports that if the County accuses jurisdiction over the road, it will be naproved, and that in all probability the automobile owners Will use it the same as they do the other reservation rouds; that if repaired the residents of Pondiston will have a more direct route to Wanaha Springs, a summer resurt on the

-2-

reservation, and the assumption of jurisdiction over the road by the county authorities will make the Agency and the City of Pendleton more accessions to the people living along the river east of the Caylas, as they new have to travel a roundabout way. He recomments that next action be taken on the potition as the Indiane will suffer no loss if the road becomes a public highway.

In-as-much as this road from Caybod to the eastern boundary of the reservation was included in those approved on April 2,1910, and as the protect of the Indians does not seem to be well supported, the Office recommends that it be not further considered.

Very respectfully,

(signod) C. P. Hnuke

Second Assistant Commissioner.

July 30 1010

Approved:

(signed) Frans Pierce

First Addistant Secretary.

DEPARTMENT OF INTERIOR OFFICE OF INDIAL AFFAIRS WASHINGTON. UMBILLIG HORDS. AUX-8 1910 Edw. L. SWartziander, Esq.,

Superintendent Umstills Indian School, Pendleton, Oregon.

S1.::


Heferring to your two communications dated duly 14, 1910, regarding the public roads across the Umatilia Recervation, the Department on July 20,1910, modified its approval of April 2,1910, as as to revoke the charge for driving stock across the reservation as provided in the Regulations of August 2,1908, but all other parts of such regulations are to remain in force. At the same time the Department approved the recommendation of the Office that the protect of the Indians against the opening of the road running east from Caynes be not consinered.

There is enclosed for your information a copy of approved Office letter of July 27,1010. You are requested to motify the county authorities accordingly.

Very respectfully,

(sgd) C.P.Hauke

Second Assistant Commissioner



IN THE LATTER OF CAUSING FIVE (5) PUBLIC ROADS TO EX LAID OUT AND ESTABLISHED ACROSS THE UNATILLA INDIAN RESERVATION IN UNATILLA COUNTY, OFFICIA.

WHENEAS, pursuant to order of this Court made on hay 5, 1900, sold Court, consisting of the Judge and County Commissioners of Umstills County,Oregon, presented to the Hon. N. A. Hallinger, Secretary of the Interior, their petition in Writing praying for permission to open, establish, and key out five (5) public roads and highways through and across the Umstills Indian Reservation in sold County in secondance with five (5) surveys and plats of proposed roads in that polition montioned, which surveys and plats were on the <u>fid</u>ay of <u>May</u> 1009, duly filed with the County Cherk of sold Umstills County and were on sold Key 5th, 1000, before this Court; and,

WHENEAS said petition, plats, and surveys have been on the 2nd day of April 1910, and 20th day of July 1910 approved and allowed by the Hon. Secretary of Interior by approving the recommendations that they should be so approved and allowed made to him by the Hon. Commissioner of Indian Affairs (as shown by letters dated the lat day of April 1910 and the 27th day of July, 1910, addressed to the Hon. Secretary of Interior, signed by R. C. Valentine, Commissioner, and C. F. Hawke, Second Assistant Commissioner of Indian Affairs, respectively, with the approval of the said Secretary of Interior endorsed thereon) subject to the condition that the fowmer or agent of such comer of any cattle,

-1-

horses, or sheep to be ariven across said reservation along any of said five (5) roads shall, before entering the boundaries of the reservation with such stock, enter into a writton agreement with the Superintendent of the Umatilia Indian School to make the drive across said reservation in a reasonable time, to be named therein, and shall also enter into a good and sufficient bond with approved cureties to indemnify the individual Indian, allottee, lesses for damage done or suffered to be done by the stock to his crops, fences, buildings, range stock or damage of any and every kind to individual or tribal property, such damage to be estimated in accordance with the wrules and regulations for driving stock (cattle, horses and sheep) across the Umatilla Reservation Oregon", which was approved July 31,1906, by C. F. Larrabee, Acting Commissioner of Indian Affairs, and further approved on August 2nd, 1906, by Hon. Thomas Hyan, Acting Secretary of the Interior; and also subject to all of the conditions and provisions of said "rules and regulations" last montioned, excepting that no fee or charge shall be paid by or exacted from any person driving such livestock across the reservation as is provided in Section 2 and 3 of said rules and regulations, but all the other conditions and provisions of said "rules and regulations" shall still remain in force and effect so far as the came offects said five (5) public roads and the driving of livestock along the same; and,

WHEREAS, this County Court is Willing to accept the conditions and restrictions imposed as a condition for opening suid five (5) roads across the Unatilla Indian/Reservation as hereinabove mentioned and to adopt and maintain them subject to those conditions;

NOW THEREFORE IT IS CONSIDERED, ORDERED, ADJUDGED AND DECOMED that each and all of the five (5) proposed roads

-2-

across the Umstills Indian Reservation in Umstills County, Oregon, as shown in the plats and surveys hereinabove mentioned now on file and of record in the office of the Clerk of Umstills County, Oregon, subject to the above mentioned restrictions and conditions imposed by the Hon. Secretary of Interior of the United States effecting and relating to the same, are hereby accepted and adopted in all respects, and decreed and declared to be from this time forth public county roads of Umstills County, Oregon, and under the jurisdiction, management and control of this County Court as such.

Bone and dated in open Court this 5 day of October 1010. T. T. Gillilond County Judges. MBLee Marael Walker County County Stone

FIELD NOTES OF ROAD NO 1. line The center of said road is described as follows: Commencing at a point 10.00 North of the S.N. corner of the N.S. t of Sec. 7, Tp. 2 N.R. 35 E.W.M. A 1 thance S. 67" E 2.23 chs. 2 N 83° 45' E 8.80 ohs. 12 3 71° E 7.00 " ... S 4 30' 3 10.70 " N 75 17 5 79 S 86 Γ. 2.80 " 6 78* Е 26.70 " .. N 7 18 \$ 86" 5.85 " E 8 n S 68° В 13.17 " 9 ... South 7.35 " East 93.95, through center Socs. 8 & 9 10 11 N 81 11 11 Е 2.80 chs. 2.80 11 12 3 81 R 37 East 145.05 through center of %es. 9,10 & 11 13 13 8.47 chs. 3 54 E 14 =1 15 :* 84° 30' Е 5.25 n S Thence south 217.53 chs. on sec. line between Secs. 11 & 12, 13& 14, 23 & 24, 25 & 26 16 17 Thance S 39' 35' Z 13.40 chs. 5 42' 10.05 r+ 18 301 E ++ 00* 19 151 9.50 5 3 ... 33" 40' 3 14.80 18 20 13 380 1 6,20 ** 21 P. ŝ 12 22 1.1 S. 50° E 5....5 54 н 30 7.60 14 23 R S •• 17 22° ř. 7.20 24 3 11 23" ĸ 20.15 • 1 25 3 17 20° 5,72 11 26 5 17 14,65 1+ 17 1.2° R 27 3 :56 3 7.00 1.2 11 5 28 "(26. 25 chs. North of course to Tps 1 & 2 N.Rs. 33 & 34 18 \$ 68 E 7.00 8.N.k.) 29

- 2

274

In the Matter of Dregon Road

Known as the MISSION-CAYUSE-THORN HOLLOW MARKET ROAD

knob all Den by These Decorats, That _____ FRED R. YOUNG and MAE YOUNG, husband and wife,

of the County of Umitila
in the State of Dregon, in consideration of the benefits and other volumble considerations, and the num of
FIVE HUNDRED Dollar.ª
unid than the receipt whereof is hereby weknowledged,

Inc. The granted, baryained, sold and conveyed, and by these presents da_____ grant, bargain, sell and convey anta the County of Umutilla, State of Gregon, the following described parcet of land, situate in Umutilla County, in the State of Gregon, to-wil:

A strip of land 60 feet wide, heing 30 feet on each side of the center line of the survey of said read as now surveyed over and across the Northeast quarter of the Southeast quarter of Section 11. Township 2 North, of Range 33 EWM, beginning at station 58 plus 65 0 of the survey and proceeding around a 20 degree curve to the right a distance of 106.6 feet, thence along a tangent in a Southerly direction a distance of 442.7 feet, thence around a 6 degree curve to the right a distance of 232.7 feet, thence along a tangent in a Southerly direction 578.9 feet, thence around a 2 degree curve to the right a distance of 278.9 feet, thence around a 2 degree curve to the left a distance of 96.1 feet to Station 71 plus 22 0 of said survey, which point is upon the South line of the Northeast quarter of the Southeast quarter of Section 11. Township 2 North.of Range 33. EWM.

To Date and to Date the same, unto the County of Umatilla, State of Oregon, for the purpose of a public rout forener.

ley of March, 1931	FRED R. YOUNG
Signed, wated and delivered in presence	of: UAE YOUNG (Sent
	(Seal,
TATE OF OREGON.	
R. T. Brown, County Clerk a	f Unatilla County, Ore.
a hereby certify that on this 10th efore me. Fred R. Young and Mac Yo	day of March , A. D. 1931 J. H. 192 personally appeared
efore me Fron A. 10006 him soon 10	HIDE HORES HER BALA
to me known to be the individual do	escribed in and who executed the within instrument, and acknowledged the
to me known to be the individual_d they executed the same as their	escribed in and who executed the within instrument, and acknowledged the pree and voluntary act and deed, for the purposes therein mentioned
to me known to be the individual_d they executed the same as their	escribed in and who excepted the within instrument, and weknowledged the prec and voluntary act and deed, for the purposes therein mentioned thisAct, 224
to me known to be the individual_d they executed the same as their	excibed in and who executed the within instrument, and acknowledged that ree and voluntary wet and devd, for the purposes therein mentioned thislothday ofMarchA, D, t2A
to me known to be the individual d they excented the same an their Given under my hand and official real t COUNTY COURT	excluded in and who excented the within instrument, and acknowledged that ree and voluntary set and deed, for the purposes therein mentioned thislothday ofMarchA, D, r2A R, T. BROWN, County Clerk of Umatilia
to me known to be the individual d they excented the same an their Given under my hand and official real t COUNTY COURT UMATILLA COUNTY	excibed in and who executed the within instrument, and acknowledged that ree and voluntary wet and devd, for the purposes therein mentioned thislothday ofMarchA, D, t2A
to me known to be the individual d they evented the same as their Given under my hand and official real t	excluded in and who excented the within instrument, and acknowledged that ree and voluntary set and deed, for the purposes therein mentioned thislothday ofMarchA, D, r2A R, T. BROWN, County Clerk of Umatilia
to me known to be the individuald theyervented the same astheir Ginen under my hand and official real t COUNTY COURT UNATILLA COUNTY STATE OF CREGON THE UNION	exclused in and who excented the within instrument, and acknowledged the ree and voluntary set and deed, for the purposes therein mentioned thislothday ofMarchA, D, t21 R. T. HROWN, County Clerk of Umatilla County, Ore. C. C. Lucch and
to me known to be the individual_ d they executed the same as their Given under my hand and official real t COUNTY COURT UNATILLA COUNTY STATE OF CREGON	exclused in and who excented the within instrument, and acknowledged the ree and voluntary set and deed, for the purposes therein mentioned thislothday ofMarchA, D, t21 R. T. HROWN, County Clerk of Umatilla County, Ore. C. C. Lucch and

24

R

1

IN THE COUNTY COURT OF THE STATE OF OREGON

FOR UMATILLA COUNTY

In the Matter of Vacating County Road No. <u>747</u> , that portion over and across or adjaced to factions 11 and 12, 72V, 3 55 1	ORDER VACATING COUNTY RO	DAD
(County Pear' 10, 7482 Tugingers conter line Station \$3-80.5, 0.51 of mile		

NOW ON THIS DAY THIS MATTER coming on now to be heard, this being the time and place set by the Court for hearing upon this matter; and it appearing to the Court that due and lawful advertisement of the Final Hearing has been given by posting of three true copies of the Notice of Hearing on file herein at three public places in the vicinity of said road and at one public place of said County where public notices are usually posted and as shown by the Affidavit of Posting Notices on file herein; that each of said Notices remained so posted for more than 30 days thereafter; and it appearing that due proof of the posting of said Notices is now before the Court and it appearing that no objections have been made or filed to such proposed vacation, and it further appearing that said portion of said road so proposed to be vacated is not useful as a part of the general road system of Umatilla County, Oregon, and that the public will be benefited by the vacation thereof, and it further appearing that said road is not now used.

IT IS THEREFORE, ORDERED, ADJUDGED, AND DECREED that the following described portion of said road be vacated.

That portion over and across or adjacent to Sections 11 and 12, 72%., R 33 E.W.M. as described and recorded in Book 120 Pg.274, of Unstilla County Records of Deeds in that part; beginning at Station 50.465 there on 23° curve right 106.6 ft; thence southerly 442.7 ft;thence on 6° curve right 232.7 ft; thence southerly 379.9 ft; thence on 2° curve left 210.0 ft; thence satherly 1063.7 ft; thence on 30° curve left 279.7 ft to the center line of (County Road Ho. 748) Engineers center line Station 85+80.3, 0.51 of mile.

for the reason that said portion of said road is useless and burdensome, is of no value either to individuals or to the general public; that the same is useless as a part of the general road system of Umatilla County, Oregon,

and that the public will be benefited by the vacation of the same.

DATED this 10 day of Thankle, 1965

THE COUNTY COURT OF THE STATE OF OREGON FOR UMATILLA COUNTY County Judge 1 al 3 Ste County Commissioner County Commissioner

: . .

5

.

UMATILLA COUNTY-BUREAU OF INDIAN AFFAIRS AGREEMENT COUNTY ROAD \$900-(CAYUSE-MISSION ROAD) COUNTY ROAD \$908-(SHORTMILE ROAD) PROJECT UIR 7(1) UMATILLA INDIAN RESERVATION, OREGON

This Agreement made this 29 day of <u>February</u>, 1987 by and between Umatilla County, State of Oregon, hereinafter feferred to as COUNTY and the Umatilla Indian Reservation, Umatilla Indian Agency under the United States Department of Interior, Bureau of Indian Affairs, Portland Area, hereinafter referred to as the BUREAU:

This agreement (pursuant to ORS 190.110), is made in light of the following facts and circumstances:

County Road #900(Cayuse-Mission Road)

- A COUNTY-owned right-of-way, being 30 ft. on each side of the centerline description described as starting at Engineer Sta. 0+00 which bears N 89° 46'18"W, 1155.09 ft. from the ½ corner common to sections 10 & 11, T2N, R33E, W.M. thence N 89° 46'57"E, 300 ft. to Engineer P.C. Sta. 3+00, thence along the arc of a 1206.10ft. radius curve right, 773.17 ft., thence S 53° 29'17"E, 926.83 to Engineer Sta. 20+00.
- County Road #908(Shortmile Road)

A COUNTY-owned right-of-way being variable distances on each side of the centerline description which is described with meets and bounds on plat\$1 from Engineer Sta. 0+90.58 to the 4 corner common to sections 10 & 11, T2N, R33E, W.M., Engineer Sta. 4+00.67. The right-of- way being 30 ft on each side of said centerline from said Engineer Sta. 4+00.67, Thence N 89° 59'10" E, 2616.10 ft. to Engineer P.C. Sta. 30+16.77, thence along the arc of a 5729.58 ft. radius curve left, 42.64 ft., Thence N 89° 33' 35" E., 140.59 ft. to Engineer Sta. 32+00, also being the end of U.I.R. Project 7(1).

- The Bureau agrees to place this portion of access road, approximately 0.985 mile long on the Indian Road System for the Umatilla Indian Reservation.
- 4. The Bureau agrees to improve the routes to a minimum acceptable variable width from 28 ft. to 48 ft. on County Road #900 and 32 ft. on County Road #908 with a finish surface with 6-inches of crushed aggregate base and 2-inches of hot bituminous pavement, under proposed project No. U.I.R. 7(1).
- 5. Construction is proposed during the 1987 construction season.
- The COUNTY agrees to grant permission to the BUREAU to enter upon said land for road improvement purposes.

- 7. Upon completion of construction, the BUREAU will transfer the public road, 60 ft. R/W, back to COUNTY road status by way of an order (pursuant to ORS 368.016).
- 8. The COUNTY agrees to accept the return of these routes to COUNTY jurisdiction upon completion of BUREAU improvement for continued maintenance.

NOW, THEREFORE, BE IT RESOLVED, that the COUNTY and the EUREAU do hereby enter into this agreement.

UMATILLA COUNTY, OREGON

Chairman,

Board of County Commissioner

Superintendent, Unatilla Agency

BUREAU OF INDIAN AFFAIRS

issioner

Area Road Engineer

oner erk

Acting Area Director

BEFORE THE BOARD OF COUNTY COMMISSIONERS APR 18 FOR UMATILLA COUNTY

IN THE MATTER OF ACCEPTING) JURISDICTION OVER PORTIONS OF) COUNTY ROAD #900 AND COUNTY) ROAD #908)

ORDER # RD.-1

UNATILLA COURTY CLERK

WHEREAS, on or about 2-24-87, Umatilla County entered into an agreement pursuant to ORS chapter 190 with the U.S. Department of Interior, Bureau of Indian Affairs (hereinafter "Bureau"); and

WHEREAS, under said agreement, the County agreed to accept jurisdiction over and maintenance of Road #900 (Cayuse-Mission Road) and County road #908 (Shortmile Road) on the condition that and at such time as those portions of roadway were improved to county road standards; and

WHEREAS, the improvement of said roadways has been completed as agreed; and

WHEREAS, the Bureau has notified the county of its desire to transfer jurisdiction over said roadways to the County; and

WHEREAS, the improvement of said roadways have been reviewed by the County Road official and are determined to be acceptable;

NOW, THEREFORE, IT IS ORDERED that the specific portions of County Roads #900 and #908 as described in the 2-24-87 contract with the Bureau of Indian Affairs for Project UIR 7(1), are hereby accepted for County road status and maintenance.

DATED this 1990.

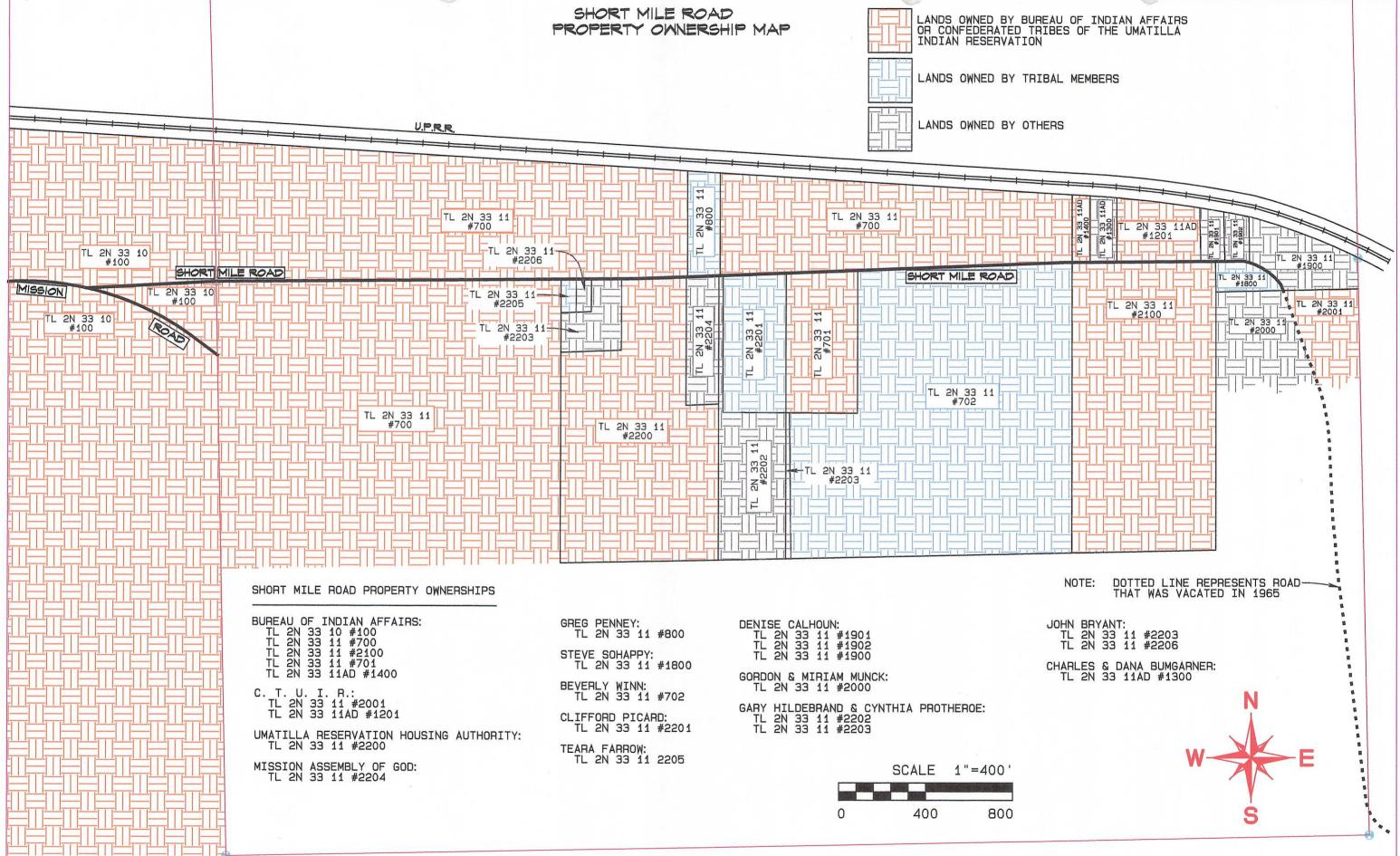
UMATILLA COUNTY BOARD OF COMMISSIONERS

ATTEST:

JOYCE/GERDES COUNTY CLERK

WILLIAM S. HANSELL, GLENN YOUNGMAN

HUGHES



L-C 9115-35 TBB

The Monorable

MAY -1 1935

5

The Secretary of the Interior.

My deer Hr. Dearstary:

There are tremmitted herewith the papers relative to the application of the Unstills County Court, for public highway right of any across verious restricted ellotments on the Unstille Heservetion.

The application states that the right of say will be 40 feet wide and extend through the reservation for a distance of 4 miles; and that it will eliminate a greak crossing and raise aut straighten the route.

The Superintendent reports that the Indians will be creatly benefited by the road; that the advantages of some will offect any demages; and that the Indian centre have given their consent thereto without demages, as shown by signed statements in the file.

Under the circumstances, it is requisived that the application be approved without demages, subject to the provisions of the act of Marsh 5, 1901 (31 State, Le, 1084), and departmental regulations thereunder; and subject also to any prior, valid, existing wight or edwarse claim.

Sincarely yours.

JOHN COLLIER

2-113-25

Contaionsionsr.

Approveda

(Sgd.) OSCAR L. CHAPMAN

MAY 14 1935

lacistati Courstary.

:

:

- 40' In the matter of the right of way for a road 30 feet wide beginning at a point 57 degrees and 28 minutes

west etc.

ORDER

Now on this day the matter of the right of way for a road [30 feet wide beginning at a point 57 degrees, and 28 minutes west 1801 feet of the N. E. Corner of the S. W. quarter of the N. W. - of Section 36 Twp 3 N. R. 35. thence running in a southerly direction , Jup Squaw Creek in Unatilla County to a point which is 75 degrees and 20 minutes east a distance of 288 feet from the S. H. Quarter of the S. 2. Quatter of Section 14 Twp. 2 N. R. 35, has come up for hearing. An agreement has been received from the Secretary of the Interior of the United States granting this right of way to U.atilla County for a County Road, and filed with the Road proceedings.

IT IS THERFORE ORDERED that the right of way be declared a County Road and given the number of 911.

Dated this 13th day of July, 1935.

Cline S. Charhin County Judge

A Officles County Commissioner Am R. Meinens County Commissioner

LA INDAIN AGENCY ROAD DEPARTMENT

THURSDURG SERVICE SUPPORT
NUMBER SERVICE SUPPORT

DEFENSION
NUMERIC SUPPORT

NUMERIC SUPPORT
NUMERIC SUPPORT

NUMERIC S

