UMATILLA COUNTY PUBLIC WORKS DEPARTMENT

LEGALIZATION OF A PORTION OF BIRCH CREEK ROAD

COUNTY ROAD NO. 550

ROAD REPORT 9/17/2014

TABLE OF CONTENTS

DESCRIPTION	<u>PAGE NO.</u>
REPORT	
VICINITY MAP	2
OLD ROAD 456 VIEWERS REPORT, FIELD NOTES, PLAT	3-6
DEEDS	7-10
PLAT OF EASTSIDE MARKET ROAD NO. 20	11
LEGALIZATION SURVEY	12-16
AERIAL VIEW	17
GROUND-VIEW PHOTOS	18-26

BIRCH CREEK ROAD LEGALIZATION REPORT

HISTORY

The portion of Birch Creek Road (County Road No. 550) that was surveyed in anticipation of this legalization is located approximately 2 miles northeast of the City of Milton-Freewater. It begins at Tum-A-Lum Road and runs east for approximately 0.3 mile to the Tum-A-Lum Bridge on the Walla Walla River, then southeasterly for approximately 0.1 mile to its intersection with Eastside Road, then east for approximately ½ mile to its intersection with Telephone Pole Road, then north approximately 0.1 mile, then east approximately ¼ mile.

In 1895, Road 456 was established at a width of 40 feet. Its location was nearly the same as the road as it is currently traveled except for variations due to maintenance over the years and differences in the perceived locations of some of the section corner monuments. In 1922, deeds for Eastside Market Road No. 20 were obtained which widened the road between the Tum-A-Lum Bridge and Eastside Road intersection from 40 feet to 60 feet.

ISSUE

Umatilla County has obtained funding to replace the Tum-A-Lum Bridge (Bridge 483). The Oregon Department of Transportation is currently working on the design, which will include some right of way acquisition and possibly some vacation of right of way no longer needed. An accurate description of the road as it exists today will be required in order to write deed descriptions and descriptions for any of the existing road that will need to be vacated.

IMPACTS TO UTILITY AND PROPERTY OWNERS

Legalizing the road as shown on the attached survey map and described in the final order will have no adverse impacts to utilities or adjacent property owners. Any utility relocation or property acquisition due to the new bridge construction will be funded as part of the project.

STATUTES

ORS 368.201(3) provides for a county governing body to initiate proceedings to legalize a road if the road as traveled and used for 10 years or more does not conform to the location of a road described in the county records. ORS 368.201(2)(a) provides for a county governing body to initiate proceedings to legalize a road if its location cannot be accurately determined due to numerous alterations of the road.

RECOMMENDATION

The Public Works Department recommends that the road be legalized in the location and at the widths shown on the road survey and as described in the final order.

7

ROAD No. 456.

In the matter of Viewing, Surveying and Laying out County Road no. 456.

To the Stonorable County Court, of the State of Oregon, for timatella County. We, the undersigned, the Viewers herefore appointed to view and locate Road no. 456 submit the following report: Pursuant to an order of the Stonorable Court we met John W. Skimbrell Surveyor, at J. St. Mc Cogs House on the 25th day of March and were by him, each, duly recorn to faithfully and impartially discharge the duties of our appointments We called to our aid Elba Rodgers, Geary Skimbrell, chainment, J. St. mc Coy, marker, who were by the Surveyor, each duly revorm. We viewed, surveyed and located raid Road no. 456 as aprecipied in our order and find the same to be a fracticable Rout and very much needed for the convenience the settlers contiguous thereto and the frublic generally, and would most respectfully recommend the same be established and declared a grablic highway.

H. S. Fragier

A. S. Fragier Vuivers Road Survey no. 456.
J. S. Richey

Field notes of Road Survey no. 456.

I commenced at the corner to Secs. 28, 29, 32 % 33. I set fork 4 feet long and 4 inches aguare 30 feet west of Initial fromt on West side of County road running N and S at this fromt. marked R. 456. Built mound 18 niches high and 4 feet wide at base and dug Pils N & of Port, thence I run East between Sees 28 % 33 Var. 20° 25 E

80.00 Set port 4 feet long and 4 niches aguare 20 feet to the north, marked IM. Built mound 18 niches high and 4 feet wide at Base and dug Pils & 20th of Port 5 feet dist.

Thence East on Sec. line.

2.24 The corner to Secs . 27, 28, 33 and 34

1227 Imigation ditch course north

21.94 Center of Road course N and S.

22.20 Wire fence course N and S.

42.45 Imigalion ditch course North

42.63 Wine fence .. N+S.

64.20 Irrigation ditch course North

80.00 Set fort 4 feet long and 4 niches aquare 20 feet north of line Marked 2 M. Built mound 18 niches high and 4 feet wide at base and dug Pils E 200 Hr of frost 5 feet dist.

Thence East on bee line

Imigation ditch course north 15° W.

the foregoing

of my beluf

Kimbrell

must Surveyor

1.00

```
2.10 Imigation ditch course north along wire feace on the West of a
     County Road Course N+S.
 2.42 The corner to sees 26, 27, 34 + 35.
 2.70 Hire fence on east side of County Road course N+8.
1235 Irrigation ditch course north
1254 Hire fence course north
15:78 Irrigation dilch course north
22.00 Imigation dilek course n.W.
2245 Mire fence course South
24.85 West bank of Creek Course north
2550 East .. ..
29.45 Wire fence course South
41.00 Imigation ditch course north
4192 Irrigation detch course north
41.98 Hire fence on West side of County Road, course Naw &
42.45 The 14 Sec corner bet Secs 26 90 35.
42.90 Fence & + 8 on East side of County Road.
51,20 Imigation ditch course north
 63,55 West bank of Creek Course north
 63.80 East .. ..
64.05 Irrigation ditch course north
 67.25 Irrigation dilch course north
 69.53 Irrigation ditch course N. Vr.
 72.90 Imgation ditch course north
 75.35 Imigation ditch course north
 80.00 Set port 4 Seet long and 4 wiches aguare 20 feet north of line marked
      3 M. Built mound 18 wiches high and 4 feet wide at base and dug
      Pils.
      Thence east on Section line
  133 Irrigation ditch course north
  184 The corner to Sees 25, 26, 35+36.
 2300 Irrigation delet course n.W.
 2368 Center of traveled road course N 15° E & 15° W.
                 Set angle state no. 1.
      Thence N 15° 10 E 2574 49.42
                                          angle No. 2
             N 25° 45 € 1020 59.62
             N 15° 15 & 700
                                 66.62
             N 17° 30'E 1275 79.37
                                 80.00 Let fort 4 feet long and 4 makes
             Jr. o. 33 & 63.
             aguare 20 feet west of line marked 4 M. Built mound 18
             inches high and 4 feet wide at base and dug Pilo N + 8 of
             Port 5 feet dist
```

Thence N. O. 33 & 2860 2860 angle No. 6 at the "4 her corner bet her 24 and 25

Thence East on Rive bet Secs 2	4.	4	25	•
--------------------------------	----	---	----	---

	2160 5020 west bank of River
	2375 5185 East
	83 5268 augle no. 7.
There South	85 5353 8.
. S. 22° 28'W	151 5504 " . 9.
. 5 6° H	152 5656 10
, S 58° E	152 58.08 " " 11
\$ 19°25′E	242 60.50
Thence East	1552 76.02 creek course north
	398 80,00 Let post 4 Reet long

and 4 inches Equare 20 feet north of line and marked 5 M. Built mound 18 inches high and 4 feet wide at Base and dug Pilo E and Ir of Port 5 feet dist

There East 246 Spring branch course north

1577 the center of Road angle 13

There north 894 Thence East between Secs 19 and 30.

45.16 ditch course north

80,00 set port 4 feet long and 4 wiches aguare 20 feet north of line marked 6 M. (Quilt mound 18 wiches high and 4 feet wide at base and dug fils & and Wash of post of feet dist.

Thence East on Sec line

360 The corner to Secs 19, 20 - 29 and 30 3985 O. R. + N. R.R. course N 5° E & 5° W angle 15.

There & 77° € 132 41.17 Set port 4 feet long and 4 wiches equare 20 feet to the left marked R.T. no. 456 at the intersection with County road course South and East, Built mound 18 wiches high and 4 feet wide at Base and dug Pilo & 30 th 5 feet dist.

I hereby certify that the foregoing field notes are correct to

the best of my belief.

John M. Kimbrell County Surveyor

and 4 inches

me marked

u and dug

mound 18 12 N 4 8 of

σ

In The Matter of Oregon Road,

Known as the EAST SIDE	Highway
Know all men by these presents, That-L. He	idenrich and Cora Heidenrich, his wire,—
of the Co	ounty of — Umatilla —
n the State of Oregon, in consideration of the benefits	and other valuable considerations, and the sum of
One	
paid them them, the receipt whereof is	
a Ve granted, bargained, sold and conveyed, and by the	
he County of Umatilla, State of Oregon, the following de	
in the State of Oregon, to-wit: A strip of land - Sixty	
each side of the center line of	
Station 0 / 10 to Station 0 / 75, a strip of	
(20) feet wide on each side of the center li	ne of said road from Station 0.7 75 to-
Station 1 / 50, a strip of land Sixty (60) f	eet wide, being Thirty (30) feet wide on-
each side of the center line of said road ov	
	25.—Township 6 North Range - 35.—East W. M.
Beginning at Station Q / 10 of the	
which Station is approximately=21feet=south	
which is common to Sections — 24 and 25	
Thence running in a southerly direction	
the said survey, which Station is approximately—466—	
thequarter corner which is common to Sections	
Range 35 East W. M.	
To have and to hold the same, unto the County	of Umatilla, State of Oregon, for the purpose of a
public road forever.	
74. 201:4	The state of the s
In Witness Whereof, Wo have hereunto se	hand and seals this 17th
lay of	17/1/2
	Le Melder Unteluseal)
Signed; sealed and delivered in presence of:	Cora I reidenni & (Seal)
There	(Seal)
I'M Scharmel	(Seal)
	(Seat)

STATE OF OREGON, | 8s.

County of Umatilla | 8s.

do hereby certify that on this L7th day of M&Y A. D. 1922 , personally appeared before me L. Heldenrich and Core Heldenrich

described in and who executed the within instrument, and acknowledged that they be individual a described in and who executed the within instrument, and acknowledged that they count to be the individual a described in and who executed the within instrument, and acknowledged that they be to send in instrument, and acknowledged that they we have as therein mentioned.

Given under my hand and official seal this L7th day of M&Y A. D. 1922.

Notary Public for State of Oregon of Oregon and County Public for State of Oregon of Oregon and County Public for State of Oregon of Oregon and County of Oregon of Oregon

TO

UMATILLA COUNTY,
State of Oregon.

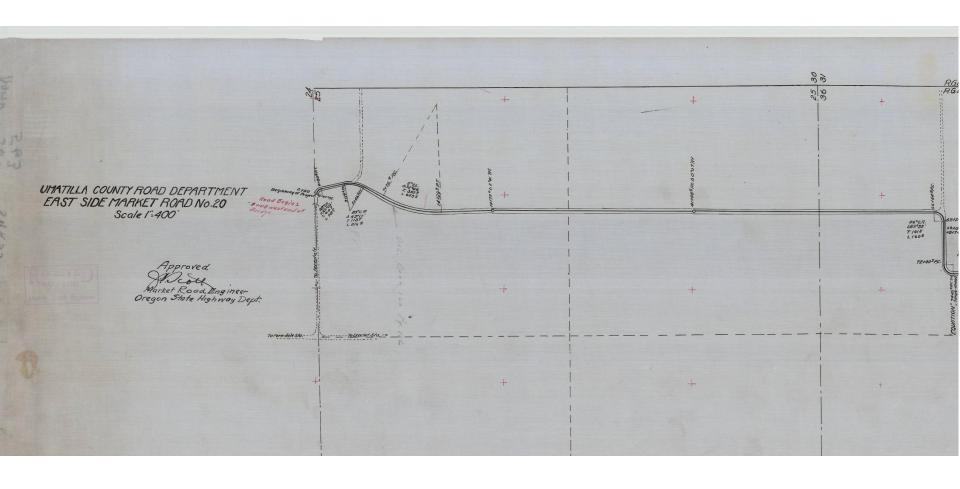
STATE OF OREGON, | ss.
County of Umatilia | ss.
I certify that the within instrument
was received for record on the 12day of Mary
at 11.04. o'clock, Q., m., and recorded
in Book 12.0. on page 11.7.
Records of Deeds of said County.
Witness my hand and seal of office
affixed.

8

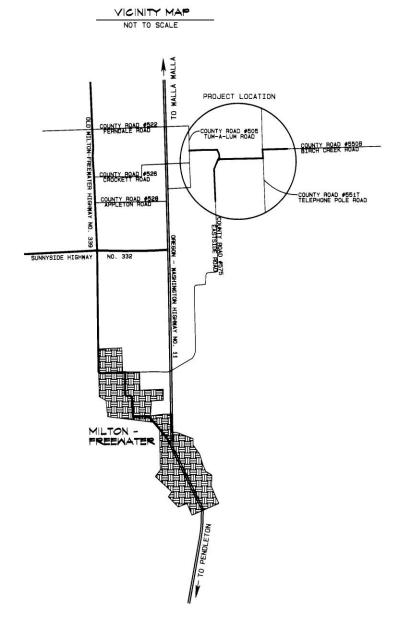
In The Matter of Oregon Road,

Known as the EAST SIDE	Highway
Know all men by these presents, That Mary	A. Mc Coy, a widow,
of the	County of Umatilla
in the State of Oregon, in consideration of the benefit	ts and other valuable considerations, and the sum of
paid her , the receipt whereof	
	nese presents do es grant, bargain, sell and convey unto
	described parcel of land, situate in Umatilla County,
	(60)feet wide, being-Thirty (30)feet on
	f said road, as surveyed over and across a portion of
	.W.M. Begining at Station. 4 / 90 of said East
	imately 466 Feet South and 1614 feet East of
	25, Township 6 North, Range 35 East W.M.
	ly 1500 feet to Station 19 ≠ 90 which Station
	a above mentioned quarter corner. Also a stpi
	e center line of said road, as surveyed over
	25 Township 6 NorthRange 35 East W. M.
	st Side — Highway Survey
	and-1329 feet east of the Quarter_Corner
which is common to Sections=24 & 25	Township 6 North-Range-35 East W. M.
Thence running in a Southerly direction	n approximately -1070 - feet to Station-30 \$\frac{1}{2}\$ 60-of
the said survey, which Station is approximately=263	feet-south and 1329 feet east of
the-Quarter corner which is common to Section	s = 24 & 25 Township-6 North
Range — 35 — East W. M.	
To have and to hold the same, unto the Count	y of Umatilla, State of Oregon, for the purpose of a
public roud forever.	
,	
	The state of the s
71 122. 2011	,,1
	set_myhandand sealthis /&
lay of Muy , 1927	Mary Q. Ma Coy- (Seal)
Signed, sealed and delivered in presence of:	(Seal)
J Whowas	(Seal)
Florence Wright	
Janes Co Jangson	(Seal)

County of Actions of the County of Action of Notice of Wake in and for the State of Francis of Francis of Francis of Property 19, 18, 18, 18, 18, 18, 18, 18, 18, 18, 18					
do hereby certify that on this ILLE. 1922, 1923, personally appeared before me this ILLE. 1923, personally appeared before me ILLE. 1924, 1920, personally appeared before me ILLE. 1924, 1920, personally described in and who executed the within instrument, and acknowledged that Shown and who executed the within instrument, and acknowledged that Shown and who executed the within instrument, and acknowledged that Shown and who of the individual Crime of the purposes therein mentioned. Given winder my hand and official seal this ISIN day of INV Notary Public for Islae of Oregon. West that INV Notary Public for Islae of Oregon. West that INV Notary Public for Islae of Oregon. West that INV Notary Public for Islae of Oregon. We shall not the expires and Inv Notary Public for Islae of Oregon. We shall not the English of Inv Notary Public for Islae of Oregon. We shall not the English of Inv Notary Public for Islae of Oregon. We shall not the English of Inv Notary Public for Islae of Oregon. We shall not the English of Inv Notary Public for Islae of Oregon. We shall not the English of Inv Notary Public for Islae of Oregon. We shall not the English of Inv Notary Public for Islae of Oregon. We shall not the English of Inv Notary Public for Islae of Oregon. We shall not the English of Inv Notary Public for Islae of Oregon. We shall not the English of Inv Notary Public for Islae of Oregon. We shall not the English of Inv Notary Public for Islae of Oregon. We shall not the English of Inv Notary Public for Islae of Oregon. We shall not the English of Inv Notary Public for Islae of Oregon. We shall not the English of Inv Notary Public for Islae of Oregon. We shall not the English of Inv Notary Public for Islae of Oregon. We shall not the English of Inv Notary Public for Inv Notary Public for Islae of Oregon. We shall not the English of Inv Notary Public for Islae of Oregon. We shall not the English of Inv Notary Public for Islae of Oregon. We shall not the Inv Notary Public for Islae of Oregon. We shall					
do hereby certify that on this IERD, day of II. A. D. 192. 3, personally appeared before me III. 192. 4, 192. 3, personally appeared before me III. A. 1920y. Described in and who executed the within instrument, and acknowledged that Shown are nearly mentioned. Second of the same as Det Ires and voluntary act and deed, for the purposes therein mentioned. Given winder my hand and official seal this III. Ady of II. A. D. 192. 3. We shall met to State of Oregon. We shall met only bubble for Italia. We shall met of Oregon. We shall met only the instrument of Oregon. We shall met of II. II. II. II. II. II. II. II. II. II					
do hereby certify that on this IEDD, day of May Public in and for the State of freezent appeared before me III 1923, personally appeared before me III 1924, A. 1920y. It is a mine as here within instrument, and acknowledged that show and who executed the within instrument, and acknowledged that show and who executed the within instrument, and acknowledged that show and who will not be the individual. Given winder my hand and official seal this ISID, day of INV A. D. 1923. We commission expires Device of Oregon. We commission expires Device of Oregon. We commission expires Device of Oregon.					ij.
do hereby certify that on this					
do hereby certify that on this					
do hereby certify that on this					
do hereby certify that on this IEDD, day of May Public in and for the State of French appeared before me May A. 130804. To me known to be the individual described in and who executed the within instrument, and acknowledged that sho executed the within instrument, and acknowledged that sho executed the within instrument, and acknowledged that sho to be the individual described in and who executed the within instrument, and acknowledged that sho to be the individual described in and who executed the within instrument, and acknowledged that sho					
do hereby certify that on this IEDD, day of May Public in and for the State of freezent appeared before me III 1923, personally appeared before me III 1924, A. 1920y. It is a mine as here within instrument, and acknowledged that show and who executed the within instrument, and acknowledged that show and who executed the within instrument, and acknowledged that show and who will not be the individual. Given winder my hand and official seal this ISID, day of INV A. D. 1923. We commission expires Device of Oregon. We commission expires Device of Oregon. We commission expires Device of Oregon.					
do hereby certify that on this IEDD, day of May Public in and for the State of freezent appeared before me III 1923, personally appeared before me III 1924, A. 1920y. It is a mine as here within instrument, and acknowledged that show and who executed the within instrument, and acknowledged that show and who executed the within instrument, and acknowledged that show and who will not be the individual. Given winder my hand and official seal this ISID, day of INV A. D. 1923. We commission expires Device of Oregon. We commission expires Device of Oregon. We commission expires Device of Oregon.	A	The second section of the second section of	dramatic ex	and the second second	Months de la La
do hereby certify that on this IEDD, day of May Public in and for the State of French appeared before me May A. 130804. To me known to be the individual described in and who executed the within instrument, and acknowledged that sho executed the within instrument, and acknowledged that sho executed the within instrument, and acknowledged that sho to be the individual described in and who executed the within instrument, and acknowledged that sho to be the individual described in and who executed the within instrument, and acknowledged that sho					
do hereby certify that on this	r, r,	ment nd	rded	s. outy	
do hereby certify that on this	DEE	ss. instru he_7	d reco	eyence Dep	e gla ø
do hereby certify that on this	MY MY CO	Oregon, N. ; ithin ton t	n., an ge_/// id Con id sec	Conv.	
do hereby certify that on this	F W Tro	Of (REGO natillo the w recor	on po of sa of sa	Nord ler of	
do hereby certify that on this	TI TE	of Unthat that	o'clocl	Second	
do hereby certify that on this	E E	Sts TE 0 unty ertify eccive	42. ook f. ds of thess thess	260	
do keredy certify that on this 1843, day of 134, day of 134, day of 135, day of 134, day of 135, day of 134, day of 135, day of 135, day of 134, day of 135, day of 134, day o	7 5	STA Co Lo I c was 1	at I.1 in Be Recor Wi affixe	By.	
do hereby certify that on this IGFD, day of May Tablic in and for the State of Frequency do hereby certify that on this IGFD, day of May Tablic in and who executed the within instrument, and acknowledged that She the individual exactled the same as her free and voluntary act and deed, for the purposes therein mentioned. Given winder my hand and official seal this ISTD, day of May Tablic for State of Oregon.					
do hereby certify that on this IGFD, day of May Tablic in and for the State of Frequency do hereby certify that on this IGFD, day of May Tablic in and who executed the within instrument, and acknowledged that She the individual exactled the same as her free and voluntary act and deed, for the purposes therein mentioned. Given winder my hand and official seal this ISTD, day of May Tablic for State of Oregon.					
do hereby certify that on this ISTA A. 1900y do hereby certify that on this ISTA A. 1900y described in and who executed the within instrument, and acknowledged that specialed the same as here. Free and voluntary act and deed, for the purposes therein mentioned. Given winder my hand and official seal this ISTA day of 192 2.					
do hereby certify that on this ISTA A. 1000y appeared before me Mary A. 1000y described in and who executed the within instrument, and acknowledged that Sho executed the same as ADT free and voluntary act and deed, for the purposes therein mentioned. Given winder my hand and official seal this ISTA day of ADY Given winder my hand and official seal this ISTA day of Sale of Oregon.					
do hereby certify that on this ISTA A. 2000y appeared before me Mary A. 2000y described in and who executed the within instrument, and acknowledged that She executed the same as ADT free and voluntary act and deed, for the purposes therein mentioned. Given winder my hand and official seal this ISTA day of ADY Given winder my hand and official seal this ISTA and official seal this State of Oregon.					
do hereby certify that on this ISTA A. 1000y appeared before me Mary A. 1000y described in and who executed the within instrument, and acknowledged that Sho executed the same as ADT free and voluntary act and deed, for the purposes therein mentioned. Given winder my hand and official seal this ISTA day of ADY Given winder my hand and official seal this ISTA day of Sale of Oregon.					
do hereby certify that on this ISTA A. 1000y appeared before me Mary A. 1000y described in and who executed the within instrument, and acknowledged that Sho executed the same as ADT free and voluntary act and deed, for the purposes therein mentioned. Given winder my hand and official seal this ISTA day of ADY Given winder my hand and official seal this ISTA day of Sale of Oregon.					
do hereby certify that on this ISTA A. 1000y appeared before me Mary A. 1000y described in and who executed the within instrument, and acknowledged that Sho executed the same as ADT free and voluntary act and deed, for the purposes therein mentioned. Given winder my hand and official seal this ISTA day of ADY Given winder my hand and official seal this ISTA day of Sale of Oregon.					
do hereby certify that on this ISTA A. 1000y appeared before me Mary A. 1000y described in and who executed the within instrument, and acknowledged that Sho executed the same as ADT free and voluntary act and deed, for the purposes therein mentioned. Given winder my hand and official seal this ISTA day of ADY Given winder my hand and official seal this ISTA day of Sale of Oregon.					
do hereby certify that on this ISTA A. 1000y appeared before me Mary A. 1000y described in and who executed the within instrument, and acknowledged that Sho executed the same as ADT free and voluntary act and deed, for the purposes therein mentioned. Given winder my hand and official seal this ISTA day of ADY Given winder my hand and official seal this ISTA day of Sale of Oregon.	.EEGI tatta tagos sondxo m	issimmos am			
do hereby certify that on this IEHD, day of May May A. D. 192 Z, personally appeared before me Mary A. Mocoy described in and who executed the within instrument, and acknowledged that Sho executed the same as Mor free and voluntary act and deed, for the purposes therein mentioned. Given when my hand and official seal this ISID, day of May o	Notary Public for State of Oregon.	TUSEN		3.5	~ 70
do hereby certify that on this 1844, and of man for the State of Freezently appeared before me have me have unthin instrument, and acknowledged that shown to be the individual described in and who executed the within instrument, and acknowledged that show the purposes therein mentioned. Given where as here the within instrument, and deed, for the purposes therein mentioned.	1411	U 6000 TONA TONA			
do hereby certify that on this LEFFS any of Markery Public in and for the State of Frequency of Processing appeared before me Mary A.Nocov described in and who executed the within instrument, and acknowledged that Sho		of book and deed, for	alov ban sortTe	oupy him repun news	D S
do hereby certify that on this ISLA N. May of May May As degone me Mark A. Molony Public in and for the State of Frequence degone me		ment, and acknowledge	urteni nistiw sat bet	nooxo oyn pup ui poq	irrossb
do hereby certify that on this day of And D. 192 &, personally	ottstput pa				
to date of the State of the many Public in and for the State of	ottspyt pa				
Washington Jacobs at the Washington	Inubivibni ədi əd oi nivoni əm oi				
's8) safety of the total of th	France in and for the State of fracting A. D. 192. 2, personally to me known to be the individual that that She	Ack	STRICTURE SI	y uo zvyz lifizsəə liqə.	ләү ор

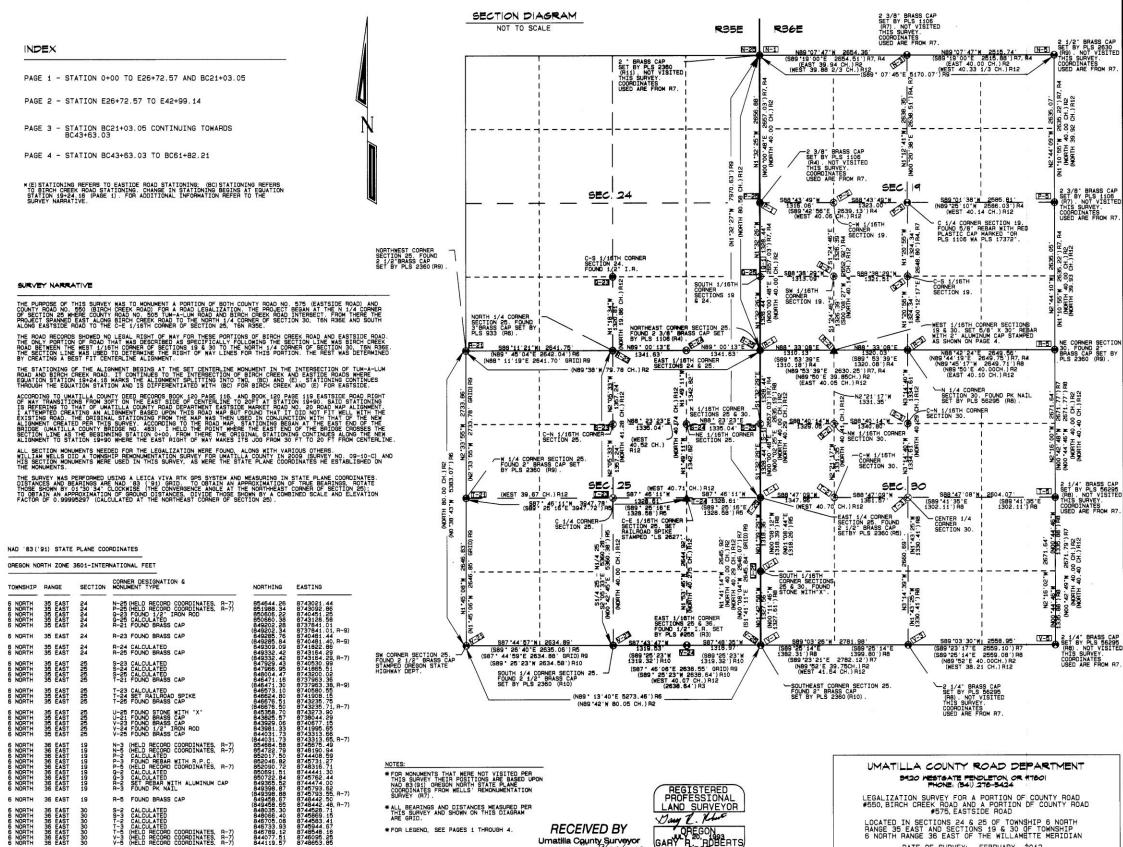


BIRCH CREEK ROAD - EASTSIDE ROAD LEGALIZATION SURVEY VICINITY MAP, INDEX, AND SECTION DIAGRAM



- UMATILLA COUNTY ROAD DEPARTMENT EAST SIDE MARKET ROAD #20 ROAD MAP, BOX "R", ROAD RECORDS ORIGINAL GLO SURVEY OF TOWNSHIP 6 NORTH BY ODELL AND LEWIS UNDER CONTRACT NO. 110.
- COUNTY SURVEY NO. Q-838-A BOUNDARY SURVEY BY G.M. NEWBILL.
- COUNTY SURVEY NO. 92-03-C BOUNDARY SURVEY BY PAUL TOMKINS.
- COUNTY SURVEY NO. I-165-B BOUNDARY SURVEY BY DAVID KRUMBEIN.
- COUNTY SURVEY NO. 09-10-C TOWNSHIP REMONUMENTATION SURVEY FOR UMATILLA COUNTY. BY WILLIAM WELLS.
- COUNTY SURVEY NO. 03-23-C TOWNSHIP REMONUMENTATION SURVEY FOR UMATILLA COUNTY BY PAUL TOMKINS.
- COUNTY SURVEY NO. 90-64-8 BOUNDARY SURVEY BY PAUL TOMKINS.
- COUNTY SURVEY NO. 90-74-B BOUNDARY LINE ADJUSTMENT BY PAUL TOMKINS.
- FIELD NOTES AND PLAT OF COUNTY ROAD NO. 575.

BOOK 120 PAGE 116 OF THE DEED RECORDS OF UMATILLA COUNTY, OREGON (EASTSIDE ROAD R/W) BOOK 120 PAGE 119 OF THE DEED RECORDS OF UMATILLA COUNTY, OREGON (EASTSIDE ROAD R/W)



RECEIVED BY Umatilia County Surveyor

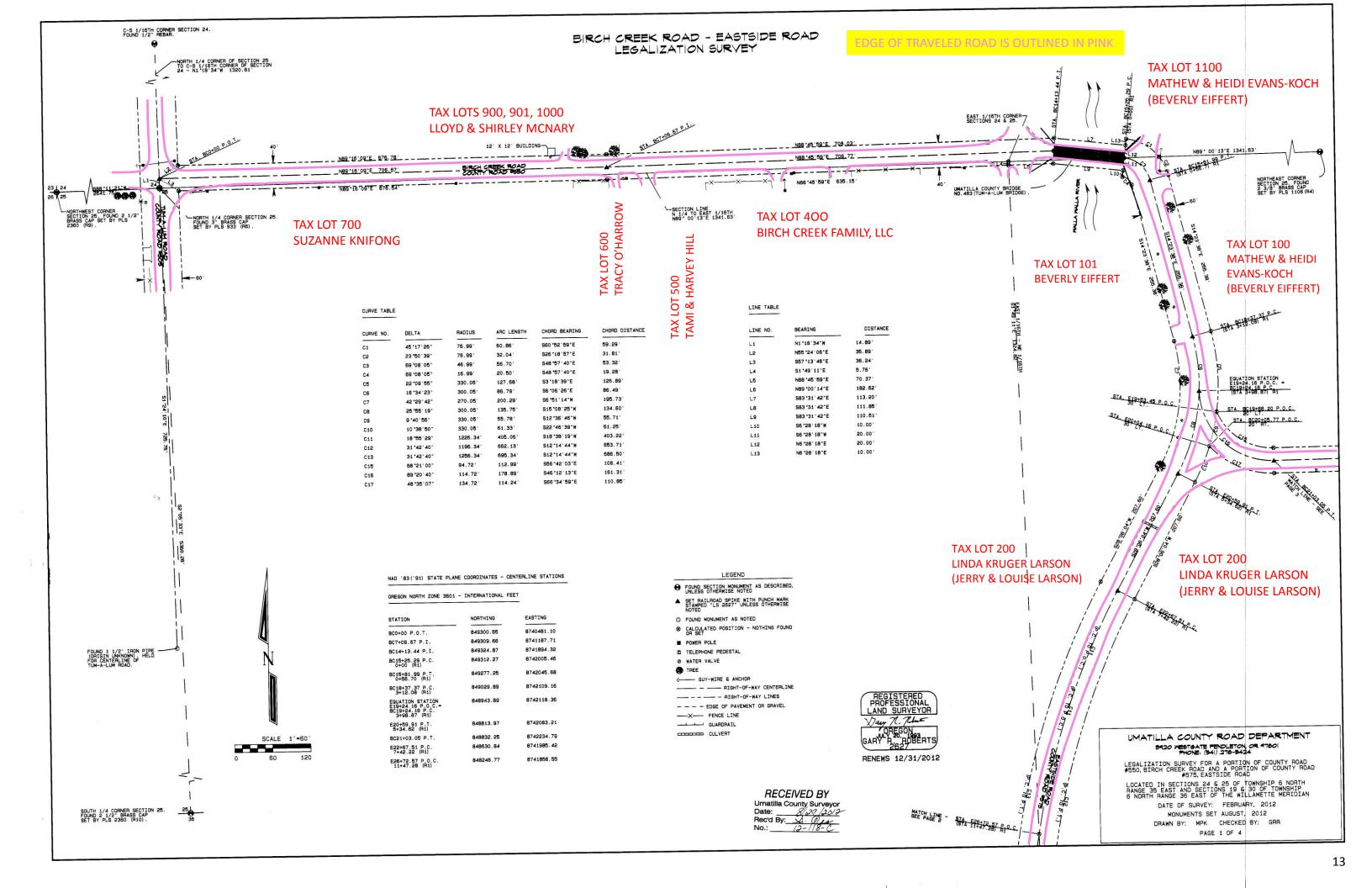
RENEWS 12/31/2012

Rec'd By:

DATE OF SURVEY: FEBRUARY, 2012

MONUMENTS SET AUGUST, 2012

DRAWN BY: MPK CHECKED BY: GRR VICINITY MAP, INDEX AND SECTION DIAGRAM



BIRCH CREEK ROAD - EASTSIDE ROAD LEGALIZATION SURVEY EAST 1/4 CORNER SECTION 25 FOUND 2 1/2" BRASS CAP SET BY PLS 2360 (R5). EDGE OF TRAVELED ROAD IS OUTLINED IN PINK NORTH 1/16TH CORNER SECTIONS 25 &30. **TAX LOT 200** LINDA KRUGER LARSON **TAX LOT 1000 TAX LOT 1200** (JERRY & LOUISE LARSON) STEVEN & CHERYL COPELAND **ANDREW & KELSEY HENDRICKS** 61 *53 '45 E 2644.92 COUNTY ROAD **TAX LOT 900 SCOTT LARSON** (JERRY & LOUISE LARSON) **TAX LOT 200** C-N 1/16TH CORNER SECTION 25. LINDA KRUGER LARSON WEST 1/4 CORNER SECTION 25. FOUND 2" BRASS CAP SET BY PLS 2360 (R9). (JERRY & LOUISE LARSON) LEGEND FOUND SECTION MONUMENT AS DESCRIBED. UNLESS OTHERWISE NOTED A SET RAILROAD SPIKE WITH PUNCH MARK STAMPED "LS 2627" UNLESS OTHERWISE RECEIVED BY CURVE TABLE LINE TABLE Umatilla County Surveyor NAD '83 ('91) STATE PLANE COORDINATES - CENTERLINE STATIONS ⊗ CALCULATED POSITION - NOTHING FOUND OR SET Date: 8/29/20/2 Rec'd By: 8 Res No.: /2-//8- C LINE NO. BEARING DISTANCE C11 18 '55 '29" 1226.34 TELEPHONE PEDESTAL 405.06 S18 *38 ' 19 " W 403.22 L14 \$3 *36 ' 36 "E C12 31 42 40 1196.34 662.13 S12 *14 * 44 * W 653.71 Ø WATER VALVE L15 N88 .53.53. 8.40 STATION NORTHING EASTING 31 42 40 1256.34 695.34 512 14 44 W TREE N88 *23 ' 23" L16 21.62 UMATILLA COUNTY ROAD DEPARTMENT E26+72.57 P.O.C. 11+47.28 (R1) 8741856.55 C14 12 *47 11 -1226.34 273.67 848248.77 C GUY-WIRE & ANCHOR L17 S3 *36 * 36 * E 9.67 - - RIGHT-OF-WAY CENTERLINE L18 S88 *23 '23 "W 30.02 8741843.29 E29+46.25 P.T. 14+20.95 (R1) LEGALIZATION SURVEY FOR A PORTION OF COUNTY ROAD #550, BIRCH CREEK ROAD AND A PORTION OF COUNTY ROAD #575, EASTSIDE ROAD LOCATED IN SECTIONS 24 & 25 OF TOWNSHIP 6 NORTH RANGE 35 EAST AND SECTIONS 19 & 30 OF TOWNSHIP 6 NORTH RANGE 36 EAST OF THE WILLAMETTE MERIDIAN L19 S3 *36 ' 36 "E 8.62 E35+15.29 P.O.T. 19+90 (R1) 847408.07 8741879.12 --- EDGE OF PAVEMENT OR GRAVEL L20 N86 *23 ' 24 " E 10.00 L21 53 '36 ' 36 "E 107.98 E36+22.97 P.I. 847300.61 8741885.90 L22 S3 '36 ' 36 "E 107.68 E42+99.14 P.I. 845624.80 8741908.15 CULVERT L24 N88 *06 ' 33 "E DATE OF SURVEY: FEBRUARY, 2012 MONUMENTS SET AUGUST, 2012 NO 19 39 E RENEWS 12/31/2012 DRAWN BY: MPK CHECKED BY: GRR PAGE 2 OF 4

BIRCH CREEK ROAD - EASTSIDE ROAD LEGALIZATION SURVEY N89 ' 00 '13"E 2683.26 -NORTHEAST CORNER SECTION 25. FOUND 2 3/8" BRASS CAP SET BY PLS 1106 (R4). EDGE OF TRAVELED ROAD IS OUTLINED IN PINK **TAX LOT 100** TAX LOT 600 **BEVERLY EIFFERT** PHYLLIS HEIDENRICH (MATHEW & HEIDI EVANS-KOCH) - BIRCH CREEK ROAD BUILDING FACE-TAX LOT 200 **TAX LOT 200** PHYLLIS HEIDENRICH LINDA KRUGER LARSON (JERRY & LOUISE LARSON) LEGEND FOUND SECTION MONUMENT AS DESCRIBED, UNLESS OTHERWISE NOTED RECEIVED BY NAD '83 ('91) STATE PLANE COORDINATES - CENTERLINE STATIONS Umatilla County Surveyor OREGON NORTH ZONE 3601 - INTERNATIONAL FEET ⊗ CALCULATED POSITION - NOTHING FOUND OR SET STATION EASTING BC21+03.05 P.T. 8742234.79 848832.25 TELEPHONE PEDESTAL EAST 1/4 CORNER SECTION 25. FOUND 2 1/2" BRASS CAP SET BY PLS 2360 (R5) UMATILLA COUNTY ROAD DEPARTMENT BC39+32.91 P.O.T. 8744064.44 Ø WATER VALVE 5920 WESTGATE PENDLETON, OR 97601 PHONE: (541) 276-5424 TREE GUY-WIRE & ANCHOR LEGALIZATION SURVEY FOR A PORTION OF COUNTY ROAD #550, BIRCH CREEK ROAD AND A PORTION OF COUNTY ROAD #575, EASTSIDE ROAD LOCATED IN SECTIONS 24 & 25 OF TOWNSHIP 6 NORTH RANGE 35 EAST AND SECTIONS 19 & 30 OF TOWNSHIP 6 NORTH RANGE 36 EAST OF THE WILLAMETTE MERIDIAN --- - RIGHT-OF-WAY CENTERLINE - - - - - - AIGHT-OF-WAY LINES - - - EDGE OF PAVEMENT OR GRAVEL -X- FENCE LINE GUARDRAIL DATE OF SURVEY: FEBRUARY, 2012 CULVERT MONUMENTS SET AUGUST, 2012 RENEWS 12/31/2012 15 DRAWN BY: MPK CHECKED BY: GRR PAGE 3 OF 4

BIRCH CREEK ROAD - EASTSIDE ROAD LEGALIZATION SURVEY SW 1/16TH CORNER SECTION 19. CENTER 1/4 CORNER OF SECTION 19 FOUND 5/8" X 30" REBAR WITH RED PLASTIC CAP MARKED "OR PLS 1106 WA PLS 17372" EDGE OF TRAVELED ROAD IS OUTLINED IN PINK NORTH 1/4 CORNER OF SECTION 30 TO CENTER 1/4 CORNER OF SECTION 19 N1 20 55 W 2648.68 **TAX LOT 300 DAVID & JAMES CASPER** -SECTION LINE AND RIGHT-OF-WAY CENTERLINE - NORTHWEST CORNER SECTION 30. FOUND 2 3/8" BRASS CAP SET BY PLS 1106 (R4). (R/W ANGLE POINT TO SECTION LINE) NORTHWEST CORNER SECTION 30 TO WEST 1/16TH CORNER SECTIONS 19 & 30 -WEST 1/16TH CORNER SECTIONS 19 & 30. SET 5/8 X 30 REBAR WITH 2 ALUMINUM CAP STAMPED AS SHOWN BELOW. TAX LOT 100 COUNT ROAD $\frac{1}{16} \cdot \frac{519}{530}$ **JAMES & VIRGINIA VANDERSLOOT** LS 2627 2012 NORTH 1/4 CORNER OF SECTION 30 SOUTH 1/4 CORNER OF SECTION 30 S3 14 39 E 5329.90 NAD '83 ('91) STATE PLANE COORDINATES - CENTERLINE STATIONS LINE TABLE OREGON NORTH ZONE 3601 - INTERNATIONAL FEET DISTANCE LINE NO. BEARING L26 STATION NORTHING EASTING L27 S88 *33 '04 'W 30.00 8744064.44 BC39+32.91 P.O.T. 848860.22 L28 S1 *22' 14"E 20.00 BC43+63.03 P.I. 848866.80 8744494.51 L29 N1 "22" 14"W 20.00 BC48+62.17 P.I. 849365.52 8744474.00 8745793.62 BC61+82.20 P.O.T. **TAX LOT 600** PHYLLIS HENDENRICH STA. BC43+63.03 P.I. - PIRCH CREEK ROAD -8 -- N89 *07 '27" E 400.63" LEGEND RECEIVED BY FOUND SECTION MONUMENT AS DESCRIBED, UNLESS OTHERWISE NOTED Umatilla County Surveyor Date: 8/29/20/2 Rec'd By: \(\sigma \). OLEA No.: \(\sigma \)-1/8-C TAX LOT 200 O FOUND MONUMENT AS NOTED PHYLLIS HEIDENRICH ⊗ CALCULATED POSITION - NOTHING FOUND OR SET POWER POLE UMATILLA COUNTY ROAD DEPARTMENT TELEPHONE PEDESTAL 5920 WESTSATE PENDLETON, OR 97601 PHONE: (541) 276-5424 O WATER VALVE LEGALIZATION SURVEY FOR A PORTION OF COUNTY ROAD #550, BIRCH CREEK ROAD AND A PORTION OF COUNTY ROAD #575, EASTSIDE ROAD - RIGHT-OF-WAY CENTERLINE LOCATED IN SECTIONS 24 & 25 OF TOWNSHIP 6 NORTH RANGE 35 EAST AND SECTIONS 19 & 30 OF TOWNSHIP 6 NORTH RANGE 36 EAST OF THE WILLAMETTE MERIDIAN - - - - EDGE OF PAVEMENT OR GRAVEL NW 1/16TH CORNER SECTION 30. DATE OF SURVEY: FEBRUARY, 2012 MONUMENTS SET AUGUST, 2012 GUARDRAIL 16 DRAWN BY: MPK CHECKED BY: GRR CULVERT RENEWS 12/31/2012 PAGE 4 OF 4



