UMATILLA COUNTY PUBLIC WORKS DEPARTMENT

TRANSFER OF JURISDICTION OF COUNTY ROADS WITHIN THE URBAN GROWTH BOUNDARY OF THE CITY OF UMATILLA TO THE CITY

INCLUDING BUD DRAPER DRIVE (COUNTY ROAD NO. 1289) BETWEEN U.S. HIGHWAY 730 AND ROXBURY ROAD, ROXBURY ROAD (COUNTY ROAD NO. 1292) BETWEEN BUD DRAPER DRIVE AND BEACH ACCESS ROAD, AND THAT PORTION OF BEACH ACCESS ROAD (COUNTY ROAD NO. 1285) BETWEEN U.S. HIGHWAY 730 AND ROXBURY ROAD

ROAD REPORT 9/17/2014

TABLE OF CONTENTS

DESCRIPTION	PAGE NO.
REPORT	1
VICINITY MAP	2
AERIAL VIEW	3
OLD ROAD NO. 625 PETITION, VIEWERS REPORT, FIELD NOTES, PLAT, FINAL OR (BEACH ACCESS ROAD)	DER4-8
OLD ROAD 625 – 1947 VACATION ORDER(BEACH ACCESS ROAD)	9,10
1973 DEED –BOOK 339, PAGE 188 - PORT OF UMATILLA TO UMATILLA COUNTY (BEACH ACCESS ROAD, ROXBURY ROAD, BUD DRAPER DRIVE)	′11
PLAT – PORT OF UMATILLA ROAD(BEACH ACCESS ROAD, ROXBURY ROAD, BUD DRAPER DRIVE)	12
1987 DEED – REEL 157, PAGES 223 THROUGH 227 – PORT OF UMATILLA TO CO (BUD DRAPER DRIVE)	UNTY13-17
PLAT – BUD DRAPER DRIVE	18
1999 DEED – PORT OF UMATILLA TO UMATILLA COUNTY(BEACH ACCESS ROAD AT HIGHWAY 730)	19-24
CORRESPONDENCE	25.26

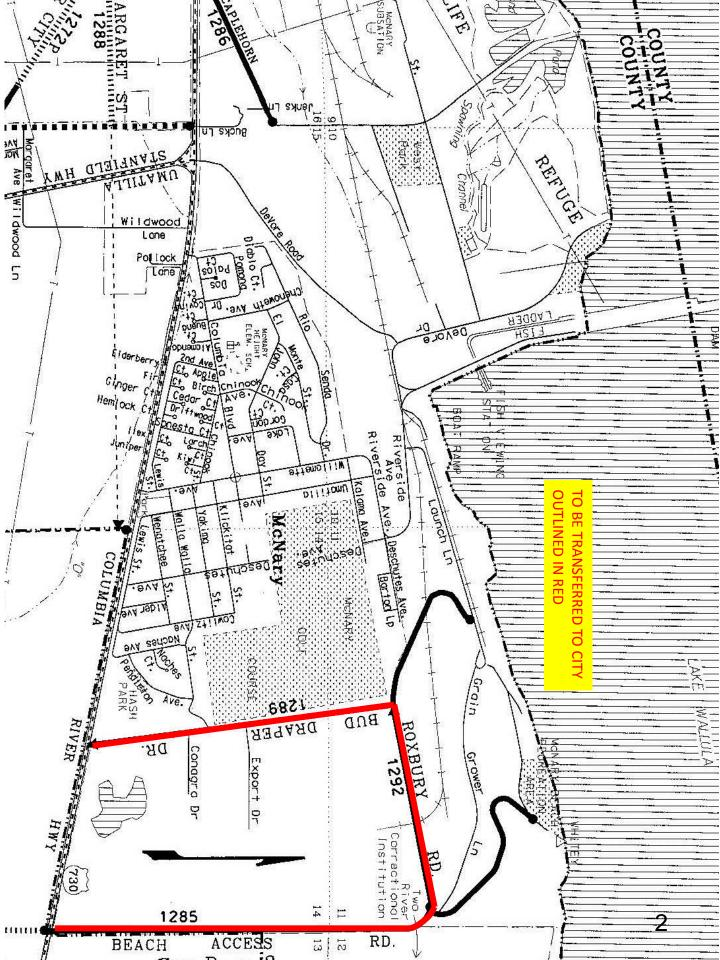
ISSUE

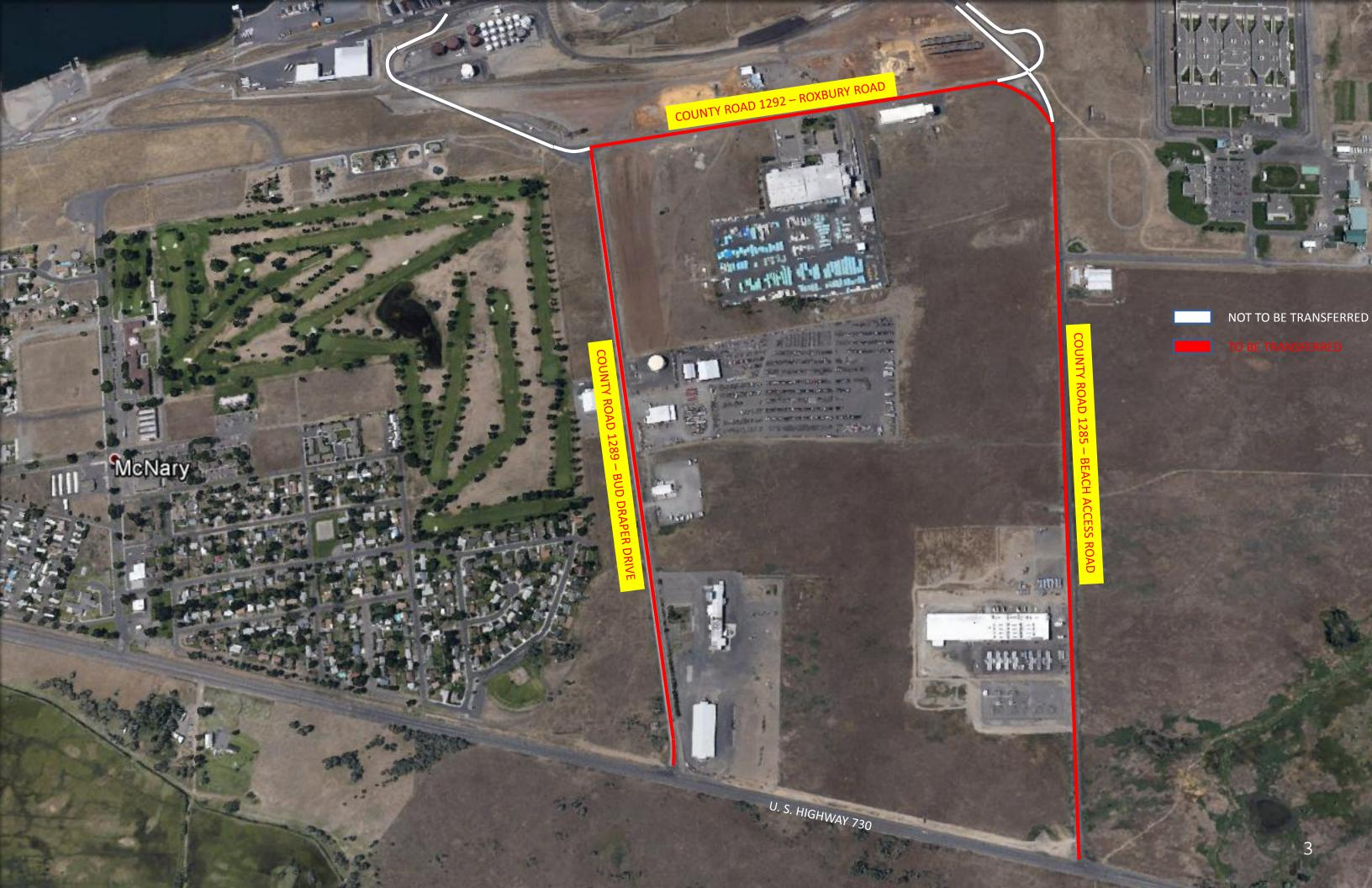
The City of Umatilla, by letter dated July 2, 2014, has requested that Umatilla County transfer ownership of Tax Lot 5N 28 17BD 2700 to the City in return for the City assuming jurisdiction over portions of Bud Draper Drive (County Road No. 1289), Roxbury Road (County Road No. 1292), and Beach Access Road (County Road No. 1285). A formal ordinance requesting the transfer should have been completed by the time of this hearing.

All of the documents establishing the roads are attached to this report. Descriptions on the road transfer are based on these documents.

RECOMMENDATION

The Public Works Department recommends that ownership of Tax Lot 2700 (a.k.a. Lot 1 of the "Replat of Lots 1,2,3,4,5, and 6, Block 76, Wardwell's Addition to the City of Umatilla") and jurisdiction over those portions of Bud Draper Drive, Roxbury Road, and Beach Access Road shown on the attached drawings and described in the transfer order be transferred to the City of Umatilla.





To the Unnerel	hlo Pountu O	nurt of th	o Cinto of	Oronon	for IIm	atilla	Countn
To the Honoral	nic condita p	uuri', ur li	icolair u	UITYUIL,	IUI UIII	DIIIID	OUTHIN
VE THE UNDER	SIGNED, your	petitioners, te	phosare freehol	ders of said	Umatilļa C	ounty, O	regon, and
de in the road distric		also and a second	-				
se to be laid out, loca							
inating as follows,	to-wit: Commen	icing at	the South	East (5.6.) (1+6	x 07
etion thirt	mott al	Late Day	et (0)	ed all	ny de	ME	mact
The morthur	st inwi	Corner	of secti	in this	teen	13)	lie
jid of five	w) north	west	- Dalon	9 sect	ion l	mes.	to
u Said	Ho five (5) Es	there	T term	unati	is a	in (
		. ,		<i>V</i> 700 000	- <i>v</i>	9	
July Maria						96	
	4				W.	1133411	14
17 1							
d road to be Sift And your petitioner. Dated this 3	s will ever pray.	wide. day of	Vovemb	216 413 4	, 1900	,	
And your petitioner. Dated this 3	s will ever pray.	wide. day of	Vovemb		, 1900 NAMES	(e -	
And your petitioner. Dated this	s will ever pray.	wide. day of	Vovemb		, 1900	e 100 kg	
And your petitioner. Dated this	s will ever pray.	wide. day of	Vovemb		, 1900		
And your petitioner. Dated this 3	s will ever pray.	wide. day of	Povemb		, 1900	le .	
And your petitioner. Dated this 3	s will ever pray.	wide. day of	Vovemb		, 1900		
And your petitioner. Dated this 3	s will ever pray.	wide. day of	Vovemb		, 1 500	(e	
And your petitioner. Dated this 3	s will ever pray.	wide. day of	Vovemb		, 1 500	(e	
And your petitioner. Dated this 3	s will ever pray.	wide. day of A	Vovemb		, 1 500	(e	
And your petitioner. Dated this 3	s will ever pray.	wide. day of A	Vovemb		, 1 500	(e	
And your petitioner. Dated this 3	s will ever pray.	wide. day of A	Vovemb		, 1 500	(e	
And your petitioner. Dated this 3	s will ever pray.	and de	Vovemb		, 1 500	(e	
And your petitioner. Dated this 3	s will ever pray.	wide. day of A	Vovemb		, 1 500	(e	
And your petitioner. Dated this 3	s will ever pray.	wide. day of A	Vovemb		, 1 500	(e	
And your petitioner. Dated this 3	s will ever pray.	wide. day of A	Vovemb		, 1 500	(e	
Dated this 3	s will ever pray.	wide. day of A	Vovemb		, 1 500	(e	

FIELD NOTES OF ROAD NO. 624.

Commencing at Standard corner of Secs. 34 amd 35 Tp. 5 N. R. 28 E. set post marked R. no. 624.

Thence North bet secs. 34 and 35 80.00 chs. set post 33' to right marked 1. M. Thence North 54.00 ditch E. &. W.

26.00 --80.00 set post 33' to right marked 2. M. Thence North 80.00 set post 33' to right marked 3 M.

Thence North 80.00 the corner of Secs. 10-11-14 & 15 set post marked R. T. NO-

I hereby certify that the foregoing Field Notes of Road No. 624 are correct as surveyed by me on May 13th 1907.

> John W. Kimbrell, County Surveyor for Umatilla county, Oregon.

REPORT OF BOARD OF COUNTY ROAF VIEWERS. IN THE MATTER OF VIEWING SURVEYING AND LAYING OUT COUNTY ROAD NO. 624. TO THE HONORABLE COUNTY COURT OF THE STATE OF OREGON FOR UMATILLA COUNTY.

WE, THE UNDERSIGNED BOARD OF COUNTY ROAD VIEWERS, heretofore instructed to view, survey, and locate Road No. 624, sybmit the following report:

Pursuant to an order of the Honorable County Court we met at commencement of Road No. 624, on the 13th day of May 1907.

We called to our aid

J. E. Bennett L. C. Rothrock Charles E. Cole Flagman J.W. Kimbrell Marker

who were by the Surveyor each duly sworn. We viewd, surveyed and located Road No. 624, as specified in our order. We find said route practicable and would most respectfully recommend the same be established asapublic highway of Umatilla County, Oregon. The cost of construction would be about \$25°°, the damage to be sustained by property owners through whose land said road is laid out, by reason of the establishment of said road No. 624 would be nothing.

John W. Kimbrell L. G. Rothrock J. E. Bennett,

) BOARD OF COUNTY) ROAD VIEWERS OF) UMATILLA COUNTY. STATE OF OREGON.

Filed May 31, 1907. Frank Saling, Clerk By-R. T. Brown, Deputy.

Approved and ordered opened June 6, 1907. T. P. Gilliland, County Judge. Horace Walker, County Commissioner H. B. lee, County Commissioner.

FIELD NOTES OF ROAD NO. 625.

Commencing at Standard corner of Becs. 35 and 36 in T. 5 N. R. 28 E. W M. set post marked R. 625.

Thence North bet secs 35 and 36 80.00 chs set post marked 1. M. Thence North 6.00 Ditch E. &. W.

74.00 80.00 set post 33 ' to right marked 2. M. Thence North 80.00 set post 33' to right marked 3. M. Thence North 80.00 set post marked 4 M.; thence West 80.00 set post marked 5 M. Thence West 80.00 to N. W.Cor. Sec. 15 Set post marked R. T. 625.

I hereby certify that the above Field Notes are correct of Road No. 625 as surveyed by me on the 14th day of May 1907.

John W. Kimbrell, County Surveyor for Umatilla county, Ore.

REPORT OF BOARD OF COUNTY ROAD VIEWERS.
IN THE MATTER OF VIEWING SURVEYING AND LAYING OUT COUNTY ROAD NO. 625. TO THE HONORABLE COUNTY COURT OF THE STATE OF OREGON FOR UMATILLA COUNTY.

WE, THE UNDERSIGNED BOARD OF COUNTY ROAD VIEWERS, heretoforeInstructed to view, survey, and locate Road No 625, submit the following report:
Pursutnt to an order of the Honorable County Court we met at commencement

of Road No. 625, on the 14th day of May 1907. We called to our aid

J.E. Bennett L. C. Rothrock Flaman Charles E. col'e J. W. Kimbrell, Marker

who were by the Surveyor each duly sworn. We viewd, surveyed and located daid Road No. 625 as specified in our order. We find said route practicable and would most respectfully. most respectfully recommend the same be established as a public highway of Umatilla County, oregon. The cost of construction would be about \$25°°. The damage to be sustained by property owners through whose land said road is laid out by reason of the establishment of said road No. 625, would be NOTHING. (BOARD OF COUNTY John W. kimbre,, (ROAD VI EWERS OF

Filed May 31, 1907, Frank Saling, Clerk, By-R. T. Brown, Deputy. L. C. Rothrock J. E. Bennett

Approved and ordered opened June 6, 1907. P. Williland, Co. Judge Horace Walker, Co. com. and H. B. Lee Co, Com. (UMATILLA COUNTY (STATE OF OREGON.

MAY. nce-

A 2 A 4

A 11 A 12 A 13

daid

Co. Ore. COUNTY WERS OF

Sec 24	See, 23	C	625
(3.M.)			
Sec. 13	Sec. 14	Sec. 15	
14.M. X	(5.M.)	massis Vacated	•
Sec 12	Sec 11	See, 10	
N.M. RIVER	Plat of Road No. 625. in Township 5, North Range 28, E, W. COLUMBIA	in To	

the State of Oregon for Unatilla County, begin held in the County Court of the County House in Person, in said County and Leate on Wednesday the 1st day of June 1907, the same being the first Veinesday in said months. in said month, and the time fixed by law for holding a regular term of said Court.

Present Hon. T. P. Gilliland, County Judge. County Commissioner. H. B. Lee, County Commissioner.

Frank Saling, Clerk

G. W. Phelps, District Attorney.

T. D. Tarlor

1907. the same being the 2nd Judicial day of said Horace Mallier

day of June term, when the following proceedings were had, to-wit:

in the matter of opening County Road No. 625, petitioned for by C. A. Brownell, et al, commencing at the SouthnEast corner of Section 35, Township 5 North, Range 28 EWM.

Now on this day this matter coming on regularly to be heard upon the report of the Board of County Road Viewers heretofore instructed at the May 1907 term of said court, to view, survey and report upon said proposed road 625, commencing at the South East corner of Section 35, Tp. 5 North Range 28 EWM. running thence North along section lines as nearly as practicable to the North West corner of Section 13, in said township 5; thence West along section lines to the North West corner of Section 15, in said township 5, as a county road for final hearing the same having been publicly read on two different days of the same term of Court, te-wit: Having been publicly read the 1st time on June 5th 1907, and publibly the 2nd time on June 6th 1907, and the said board of county road viewers having reported favora bly and recommended the establishing of said road as a public highway of Umatilla County, and the plat and field notes being on file and certified to by the surveyor appointed to survey the same, and the Court being satisfied that said road would be of sufficient public utility, it is hereby ORDERED that said report of the board of county road viewers be accepted, and that the plat and field notes filed

herein be recorded in the Records of Plats and feild notes of Umatilla Notes of Umatilla County and that the road supervisor through whose district said road runs, be and he is hereby ordered and instructed to open said road for public use.

TP Gilliand CO. JUDGE

Harace Malker CO. COM

HB Lelco...COM

IN THE COUNTY COURT OF THE STATE OF OREGON FOR UMATILLA COUNTY.

In the Matter of Vacating of County) Roads, highways or part thereof, commonly) known as County Roads Nos. 625,907,709,) 715 & 624 adjacent to McNary Dam.

FINAL ORDER COUNTY ROAD NO.625,907,709, 715 & 624.

NOW ON THIS DAY (October 20, 1947,) this matter comes on to be heard for final disposition and it appearing to the Court that a Resolution was adopted on the 25th day of August A.D.1947 by this Court, and entered in its Journal declaring that proceedings to vacate the hereinafter described highway woulb be undertaken, and

It further appearing to the Count that the County Surveyor of Umatilla County, Oregon has been notified of said proceedings, and has made and filed herein his report in writing, recommending the vacation of the above roads, and

It further appearing that due and legal notice was given by this Court, in the manner provided by law, of the hearing open said report of said County Surveyor, due proof of which publication has been heretofore made and filed herin, and that no objections or remonstrances have been made or filed herein, nor has any person or persons appeared adversely thereto, and that 30 days have elapsed since said notice was given and posted as required by law, and

It further appearing to the Court that on the day set for the hearing of said report of said County Surveyor, this Court did consider said report togeather with the said Resolution, and no remonstrances having been filed, nor any person or persons objecting thereto, and the Court being now and here satisfied that siad road is useless as a part of the general road system, is burdensom to maintain, and that the public will be benefited by its exacation, and that the report of said County Surveyor is just and fair, and favorable to the Court, the same is hereby

adopted, ratified, approved and confirmed, and the hereinafter described road, to-wit:

Road No. 625. Beginning at the corner common to Sections 11, 12, 13, & 14, Twp. 5 N. Range 28 E.W.M. running thence West to the corner common to Sections 9, 10, 15, & 16, said Twp. & Range.

Road No.907.Beginning at a point approximately
1750 feet North of Section corner common to Sections
10, 11, 14, & 15, Twp. 5 N. Range 28 E.W.M.the terminus
of which is 600 feet more or less South of Section corner
common to Sections 9, 10, 15, & 16, said Twp.& Range.

Road No.709. Beginning at a point approximately 1100 feet South of Section corner tommon to Sections 9, 10, 15, & 16 Twp. 5 N. Range 28 E.W.M., the terminus of which is 600 feet South of Section corner to Sections 9, 10, 15, & 16.

Road No. 715. Beginning at the ½ corner between Sections 13, & 14, Twp. 5 N. Range 28 E.W.M., the terminus being the ½ corner between Sections 14 & 15, said Twp. & Range.

Road No. 624. Beginning at the corner common to Section 10, 11, 14, & 15, Twp. 5 N. Range 28, E.W.M. the terminus being the 4 corner between Sections 14 & 15, said Twp. and Range.

be, and the same are hereby vacated, and it is further ORDERED that a record hereof, be made upon the road map and plat book of Umatilla County, Oregon.

DONE AND DATED in open Court this 20th day of October, A.D., 1947.

County Judge.

County Commissioner.

County Commissioner.

THURSDAY

JUDICIAL DAY April 19th

19.73

Court met this day pursuant to adjournment, present the same officers as on the last day. The Journal of the last day's proceedings was read and is hereby approved and signed and among other proceedings the following were had, to-wit:

County Judge
County Compdissioner

County Commissioner

DEDICATION DEED

PORT OF UMATILLA, OREGON, a municipal corporation of the State of Oregon hereby forever dedicates and conveys to the use of the public for road purposes all or any portion of the following described land, to-wit:

A right-of-way 60 feet in width, 30 feet on either side of the following described center line:

Commencing at the Section corner common to Sections 11, 12, 13, and 14, Township 5 North, Range 28 East, W.M. and running thence South 0°26'30" West a distance of 3810.22 feet to a point on the center line of U.S. Highway 730 as it existed on November 21, 1972, said point also lying 40 feet Westerly when measured at right angles to the East line of said Section 14, said point also being the true point of beginning for this description; thence North 0°10'05" West a distance of 4680.11 feet; thence Northwesterly along a 409.70 foot radius curve to the left, the chord bears North 49°54'50" West 626.90 feet, a distance of 711.44 feet; thence South 80°20'20"West a distance of 2670.74 feet; thence Northwesterly along a 477.47 foot radius curve to the right, the chord bears North 82°05'40" West 288.22 feet, a distance of 292.78 feet; thence North 64°31'40" West a distance of 1098.85 feet; thence Northerly along a 163.70 foot radius curve to the right, the chord bears North 2°16'40" West 289.74 feet, a distance of 355.70 feet; thence North 59°58'20" East a distance of 204.95 feet to the hereinafter mentioned Point A.

Also a parcel of land lying in Section 11, Township 5 North, Range 28 East, W.M. described as follows:

Beginning at the above mentioned point "A", said point being North 67°56'50" West a distance of 4605.03 feet from the Southeast corner of said Section 11; thence North 30°01'40" West 40.00 feet; thence North 59°58'20" East 43.41 feet; thence North 16°18'20" West 72.50 feet; thence North 73°41'50" East 245.70 feet; thence South 16°18'20" East 62.50 feet; thence South 73°41'50" West 40.00 feet; thence South 27°28'00" West 113.38 feet; thence South 59°58'20" West 150.00 feet; thence North 30°01'40" West 60.00 feet to the point of beginning.

All being in the County of Umatilla, State of Oregon. .

SIGNED BY AUTHORITY of the Board of Port Commissioners with the seal of said public corporation affixed this 12 day of March, 1973.

PORT OF UMATILLA, OREGON A Municipal Corporation

By s/ RANDOLPH DORRAN
President

By s/ H. C. AKINS Secretary

STATE OF OREGON)
County of Umatilla)

March 12, 1973.

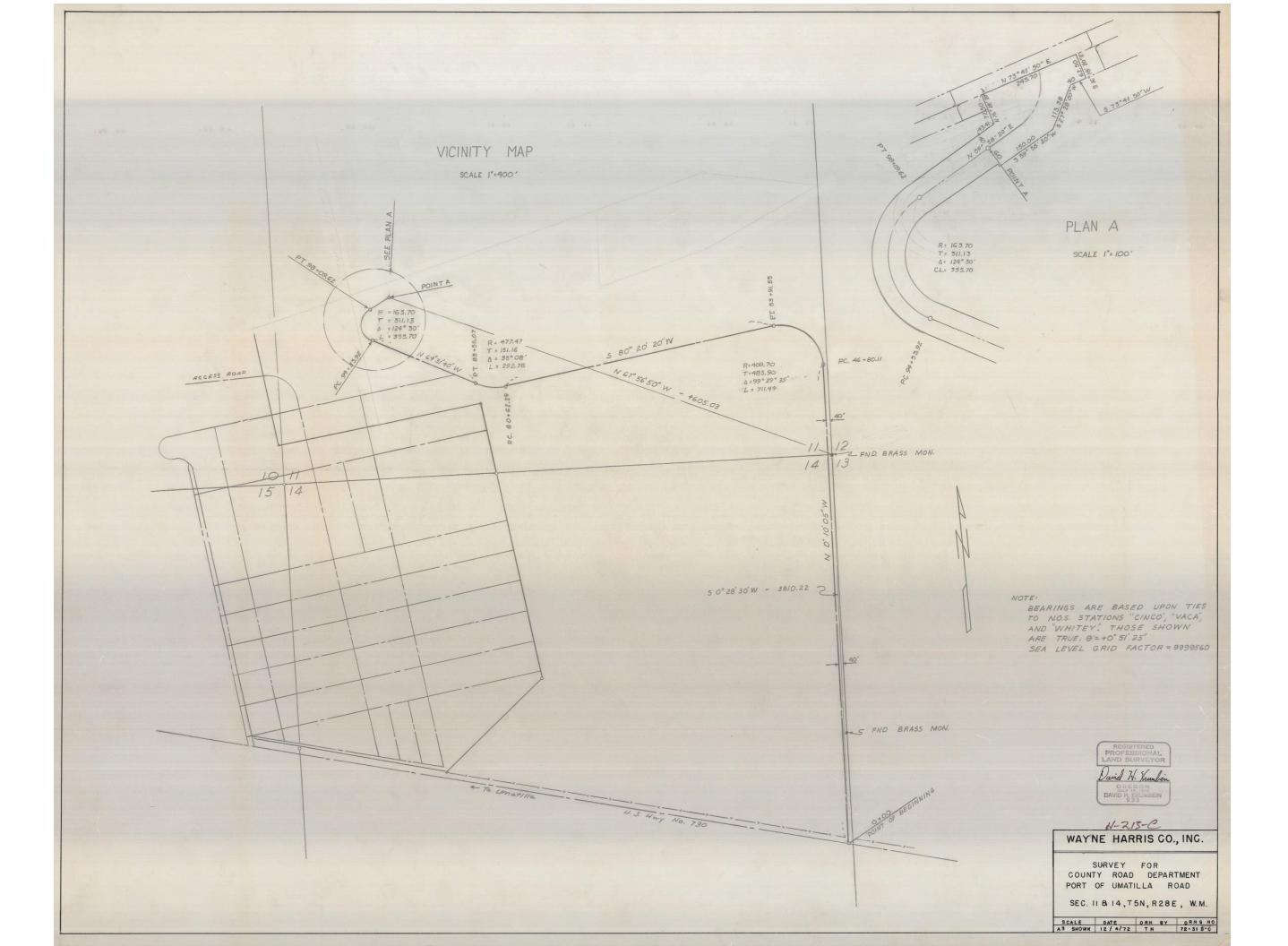
Personally appeared Randolph Dorran and H. C. Akins, who, being sworn, stated that they are the President and Secretary of Grantor corporation and that the seal affixed hereto is its seal and that this Dedication Deed was voluntarily signed and sealed in behalf of corporation by authority of its Board of Port Commissioners.

Before me:

s/ HELEN HOWARD
Notary Public for Oregon
My commission expires: 1/14/74

SEAL

SEAL



132129

The Port of Umatilla, an Oregon municipal corporation, hereby forever dedicates and conveys to the use of the public for road purposes all or any portion of the tracts of land described on Exhibits A and B attached hereto and by this reference incorporated herein.

The true and actual consideration for this conveyance is: None.

THIS INSTRUMENT WILL NOT ALLOW USE OF THE PROPERTY DESCRIBED IN THIS INSTRUMENT IN VIOLATION OF THE APPLICABLE LAND USE LAWS AND REGULATIONS. BEFORE SIGNING OR ACCEPTING THIS INSTRUMENT, THE PERSON ACQUIRING FEE TITLE TO THE PROPERTY SHOULD CHECK WITH THE APPROPRIATE CITY OR COUNTY PLANNING DEPARTMENT TO VERIFY APPROVED USE.

Signed by authority of the Board of Port Commissioners this 1987.

14th day of July

THE PORT OF UMATILLA, a Oregon municipal corporation

A. Charles Rohrman, President

Work 3 bos

Notary Public for Oregon My Commission Expires: 11

Ronald E. Stroble, Secretary

STATE OF OREGON

County of Umatilla

Personally appeared the above named A. Charles Rohrman, who being sworn, stated that he is the president of The Port Commission and acknowledged said instrument was signed in behalf of said Port by authority of its board of directors; and he acknowledged said instrument to be its voluntary act and deed.

ore me:

Dedication Deed

13

ACCEPTANCE

This Dedication Deed is accepted by Umatilla County, Oregon, this $\underline{19}$ day of \underline{August} , 1987.

UMA	ATILLA COUNTY, OREGON
By_	Glam Youngs
	County Commissioner
Ву_	William S. Hansell
	County Commissioner
Ву_	
	County Commissioner

^{2 -} Dedication Deed

Easterly 40 feet of the following:

Beginning at Northwest corner of Section 14, Township 5 North, Range 28; thence North 88° 51′ 05″ East a distance of 2062.58 feet, more or less, to a brass cap marked HBL 90/00 located on North line of said Section 14, which is the point of beginning for this description; thence North 10° 33′ 12″ West a distance of 712.49 feet; thence North 79° 26′ 48″ East a distance of 320 feet; thence South 10° 33″ 12″ East a distance of 2372 feet, more or less, to a point on Easterly extension of Walla Walla Street; thence South 79° 26′ 48″ West along said extension line 320 feet; thence North 10° 33′ 12″ West 1659.51 feet, more or less, to the point of beginning;

SUBJECT to any and all water rights of way, streets and roads;

All being East of the Willamette Meridian, Umatilla County, Oregon.

Exhibit "A" - Page 1

Dedication Deed - Page 3

That portion of the following described tract of land which is included in the lands described in Reel 254, Page 480, Reel 257, Page 645, and Reel 257, Page 693, Umatilla County, Oregon Book of Deeds, said parcel containing 0.82 acres, more or less; and

That portion of the following described tract of land which is included in the lands described in Volume 286, Page 456, Umatilla County, Oregon Book of Deeds, said parcel containing 2.83 acres, more or less:

A tract of land lying in Sections 11 and 14, Township 5 North, Range 28 East of the Willamette Meridian, Umatilla County, Oregon, said tract more particularly described as follows:

Commencing at the Northeast corner of said Section 14, said Northeast corner being a 3" brass cap in a concrete post projecting approximately 18" from the ground, thence N22°11'01"W 1376.49 feet to a railroad spike, said spike being on the centerline of County Road No. 625;

Thence S80°20'39"W 2629.44 feet to a point which is the intersection of the centerline of County Road No. 625 with the Northerly extension of the Easterly line of that certain real property conveyed to Jerry D. and Lucinda J. Smith by the Port of Umatilla on April 14, 1977 and recorded on Page 1171 of Reel no. 18, Umatilla County Book of Deeds;

Thence S9°39'39"E 30.00 feet along the Northerly extension of the Easterly line of said real property to a point on the Southerly Right-of-Way Line of County Road No. 625, said point being the TRUE POINT OF BEGINNING for this description;

Thence N80° 20'39"E 40.00 feet along the Southerly Right-of-Way Line of County Road No. 625;

Thence S9^c 39'39"E 4118.6 feet, more or less, along a line parallel to the Easterly Line of the aforementioned real property to a point on the Northerly Right-of-Way Line of U.S. Highway No. 730;

Thence Northwesterly 121.86 feet along the Northerly Right-of-Way Line of U.S. Highway No. 730;

Thence N12 $^{\circ}$ 15 $^{\circ}$ 11 $^{\circ}$ E 88.6 feet, more or less, to a point S9 $^{\circ}$ 05 $^{\circ}$ 12 $^{\circ}$ E 3991.15 feet from the TRUE POINT OF BEGINNING for this description;

Thence N9°39'39"W 3990.96 feet along a line parallel to the Easterly Line of the aforementioned real property to a point on the Southerly Right-of-Way Line of County Road No. 625;

Thence N80°20'39"E 40.00 feet along the southerly Right-of-Way Line of County Road No. 625 to the TRUE POINT OF BEGINNING.

1987 AUG 20 P 1: 57

| | | | | | | | | | O WHEN MENTERS

ms 1731 9

R 157 PAGE 227

STATE OF OREGON, COUNTY OF UMATILLA, Y SS

1, J. Dean Fouquette, Sr., County Clerk, certify that this instrument was received and ON AUG. 20. 1987

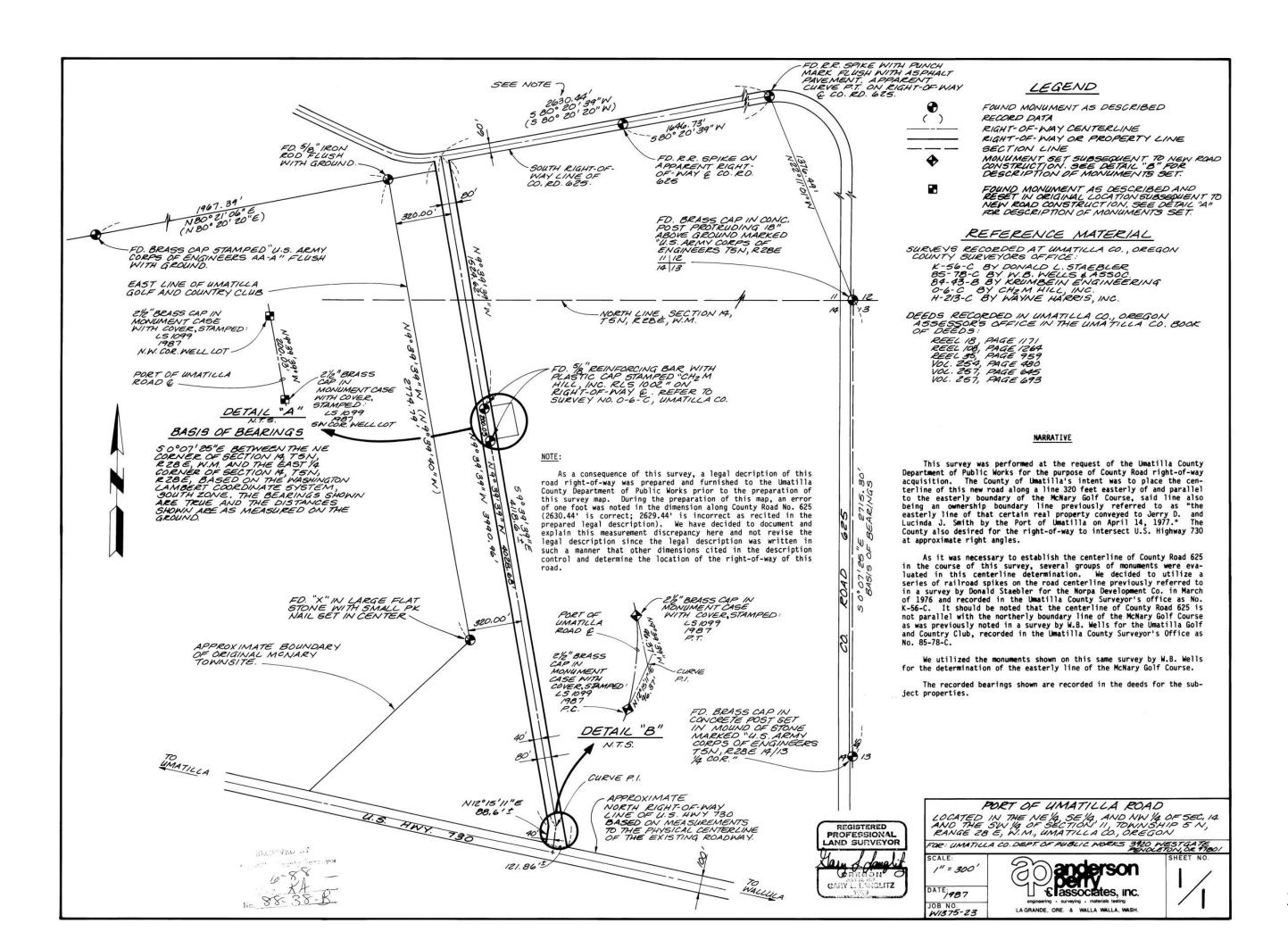
at 1.57 o'clock B. M. in the record R157

Page

223

J. DEAN FOUQUETTE, SR.

1,7



RECEIVED

AUG 16 1999

UMATILLA COUNTY RECORDS

County of Umatilla

State of Oregon

This instrument was received and recorded on

06-23-99 at 8:25

in the record of document code type DE-Q

Location Document number Fee

R353-0236 1999-3530236 0.00

Office of County Records

Records Officer

1999-3560231

RECEIVED

JUN 23 1999

A COUNTY LINIO RECORDS

0236 353

CORRECTED STATUTORY QUITCLAIM DEED

Port of Umatilla, Oregon, Grantor, releases and quitclaims to Umatilla County, Oregon, Grantee, for public right-of-way and road purposes, all right, title and interest in and to the following described real property:

See Exhibit "A" attached hereto and made a part hereof for the description of the real property being conveyed herein.

The true and actual consideration for this conveyance is none.

THIS INSTRUMENT WILL NOT ALLOW USE OF THE PROPERTY DESCRIBED IN THIS INSTRUMENT IN VIOLATION OF APPLICABLE LAND USE LAWS AND BEFORE SIGNING OR ACCEPTING THIS INSTRUMENT, THE REGULATIONS. PERSON ACQUIRING FEE TITLE TO THE PROPERTY SHOULD CHECK WITH THE APPROPRIATE CITY OR COUNTY PLANNING DEPARTMENT TO VERIFY APPROVED USES AND TO DETERMINE ANY LIMITS ON LAWSUITS AGAINST FARMING OR FOREST PRACTICES AS DEFINED IN ORS 30.930.

Until a change is requested, send all tax statements to:

Umatilla County

216 Southeast Fourth Street

Pendleton, Oregon 97801

day of

1999.

OF UMATULLA OREGON

By:

After Recording, Return to:

Umatilla County

c/0

216 Southeast Fourth Street Pendleton, Oregon 97801

1 - Statutory Quitclaim Deed

Document rerecorded to include acceptance by Grantee.

Original to: Copy to:

Commissioner's Journal Road Dept. - Gary Roberts 1999-3560231

STATE OF OREGON

SS

The foregoing instrument was acknowledged before me this of , 1999, by of Port of Umatilla, Oregon, on the Port of Umatilla, Oregon. day of

Before me:

OFFICIAL SEAL LESLIE A WEIMER NOTARY PUBLIC - OREGON COMMISSION NO. 057183 MY COMMISSION EXPIRES NOV. 15, 2000 Notary Public for Oregon My Commission Expires: 11/10 ACCEPTED by Umatilla County, Oregon:

	by its Board of Commissioners		
1999-3560231 3 of 6	Emile M. Holeman, Chairman		
	William S. Hansell, Commissioner		
	Dennis D. Doherty, Commissions Office Commissions of the Commission of the Commissio		
State of Oregon)	BOMPO		

SS

Personally appeared before me the within named Emile M. Holeman, William S. Hansell and Dennis D. Doherty and acknowledged the foregoing to be the voluntary act and deed of Umatilla County, Oregon.

Notary Public for

UMATILLA COUNTY, OREGON

ATTEST:

Office of County Records

County of Umatilla

August

, 1999.

OFFICIAL SEAL MARCIA WELLS NOTARY PUBLIC-OREGON COMMISSION NO. 063286
MY COMMISSION EXPIRES JUNE 6, 2001

Records Officer

3 - Statutory Quitclaimn Color Officer



EXHIBIT A
LEGAL DESCRIPTION
NEW RIGHT-OF-WAY
BEACH ACCESS ROAD

A parcel of land in the Southeast One-quarter of Section 14, Township 5 North, Range 28 East of the Willamette Meridian, Umatilla County, Oregon, a part of Parcel 1 of Partition Plat No. 1994-27 of the Umatilla Records. Said parcel to be dedicated for use as a Public Right-of-way and all appurtenances thereto, more particularly described as follows:

Beginning at a point on the East line of said Parcel 1, also the West Right-of-way of County Road No. 1285, (a.k.a. Beach Access Road), from which the Northeast corner of said Section 14 bears N00°46'20"E a distance of 3470.02 feet; Thence S00°07'25"E along said Right-of-way a distance of 282.42 feet to the Southeast corner of said Parcel 1, also the North Right-of-way line of State Highway No. 730; Thence N77°46'56"W along said Right-of-way a distance of 75.67 feet; Thence leaving said Right-of-way, N38°44'27"E a distance of 91.86 feet; Thence N03°09'06"E a distance of 58.98 feet; Thence N05°18'25E a distance of 136.45 feet to the Point of Beginning, containing 5560 square feet or 0.128 acres.

The bearings used in this description are relative to those found on said Partition Plat No. 1994-27.

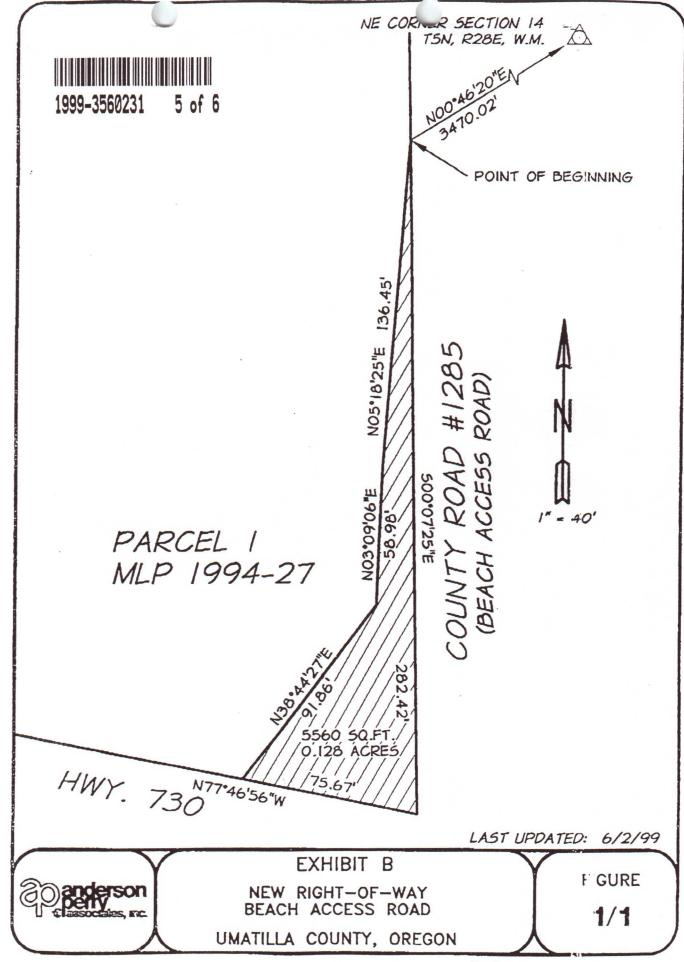
Prepared by Anderson-Perry & Associates April 2, 1999

PROFESIONAL LAND SURVEYOR

REGISTERED

OG'E G O N JAN. 21, 1992 HARMON E. MCLENDON

Penews 12/31/00



1999-3560231 6 of 6

State of Oregon
County of Umatilla

This instrument was received and recorded on

08-16-99 at 11:40

in the record of document code type DE-CORR

Location Document number R356-0231 1999-3560231

Fee

0.00

Office of County Records

Records Officer



City of Umatilla

700 6th Street, PO Box 130, Umatilla, OR 97882 City Hall (541) 922-3226 Fax (541) 922-5758 RECEIVED

JUL -3 2014

GEORGE MURDOCK

LARRY GIVENS

BILL ELFERING

July 2, 2014

Umatilla County Commissioners Umatilla County 216 S.E. 4th Street Pendleton, Oregon 97801

Re: Transfer of Responsibility for Certain County Roads within the Umatilla UGA

Dear County Commissioners:

We are aware that the County has long wanted to shift responsibility for County roads within municipal city limits or UGAs to the respective local jurisdictions. There are many such roads in Umatilla, but only some that approach the standards that we deem acceptable for assumption of that responsibility. In any case, the City of Umatilla still seeks a guid pro guo for the transfer of these roads.

Those roads that we have identified as acceptable are Beach Access Road, Bud Draper Road and Roxbury Road within the Port of Umatilla. Both Beach Access and Bud Draper Road are built to an industrial standard that bodes well for future durability. Roxbury Road is less durable, but overlies some significant municipal utility infrastructure so also qualifies for acceptance of responsibility by the City.

In exchange for taking these roads off your hands we would like to acquire from Umatilla County the ownership of the one half block south of 5th Street between G and H Streets in Umatilla, 5N2817-BD-02700. We are interested in the parcels for future park development north of City Hall.

If this is acceptable to you we will immediately commence the processes necessary to make this happen. I am sure that Mr. Fellows for the County and Mr. Pelleberg for the City can work out any of the technical issues. The legal issues can be addressed by our respective counsel. Political issues will undoubtedly be addressed through you and our City Council.

We look forward to working with you for the benefit of all.

Sincerely,

Bob Ward, City Manager

Cc: Mayor and Council



City of Umatilla

700 6th Street, PO Box 130, Umatilla, OR 97882 City Hall (541) 922-3226 Fax (541) 922-5758

August 12, 2014

Gary Roberts, Surveying Supervisor Umatilla County Road Department 3920 Westgate Pendleton, Oregon 97801

Dear Mr. Roberts:

I have received your letter of August 6th regarding the transfer of jurisdiction of Beach Access Road, Roxbury Road and Bud Draper Driver. I can have an ordinance for approval at our September 2nd Council Meeting requesting this transfer. The ordinance will, of necessity, refer to the transfer of ownership of County land north of the Umatilla City Hall on 5th Street as a condition of the transfer. I know that you are dealing strictly with the road component, but we don't want to lose sight of this important consideration.

Regarding Beach Access Road, you are correct. We are not interested in the road to the McNary Beach Park or the newly constructed port road which I believe is called Grain Grower Lane. Generally speaking it is Beach Access from 730 to Roxbury, Roxbury to Bud Draper and Bud Draper back to 730.

I will put the September 17th hearing on my calendar. I presume that is a daytime meeting but will check on the time in any case.

Thanks for your note.

Sincerely,

Bob Ward, City Manager

Cc: N

Mayor and Council County Commissioners Russ Pelleberg, Public Works Director Bill Searles, City Planner